

LOCATION OF WAITING RESTRICTION SIGNS

JULY 2006

Street Name	Page Number
Abbots Close	131
Abingdon Drive	149
Addiscombe Road	48
Airfield Road	78,91,93,106
Airfield Way	91,106
Amble side	38
Anchor Close	98
Argyle Road	81,83
Arthur Lane	49
Arthur Road	49
Arundel Way	132
Asquith Close	57
Avenue Road	30,46
Avon Buildings	51
Avon Run Close	99
Avon Run Road	99,100,112,114
Bailey Drive	31
Bargates	42,49,51
Bargates Co-op Access	51
Bargates Service Road	51
Barrack Road	14,26,28,30,31,40
Beacon Drive	131
Beaconsfield Road	51
Beaulieu Avenue	26,29
Beaulieu Road	29,30
Belvedere Road	49
Bingham Road	89
Bosley Close	33
Bosley Way	33
Brabazon Drive	108
Braemar Drive	134,135,147
Bridge Street	54
Brook Way	119
Bronte Avenue	52
Bub Lane	77,95
Buccaneers Close	76
Buce Hayes Close	137
Bure Close	95,111
Bure Haven Drive	94,96
Bure Homage Gardens	96
Bure Lane	96,97,100,108,118,119
Bure Road	96
Burley Road	75,96
Burnett Avenue	26
Burnett Road	30
Burnham Road	
	65
Burton Road	86

Street Name	Page Number				
The Buttery	56,64				
Castle Avenue	127,129				
Cameron Road	56				
Campbell Road	72,73				
Capesthorne	100				
Castle Street	43,55				
Caxton Close	105				
Chapel Gate	3,5				
Chapel Lane	5				
Chestnut Way	73				
Chewton Common Road	136,137,147				
Chichester Way	91,97				
Christchurch Bypass	51,60,61,62,63,84,85,86,101,109				
Church Lane	43				
Church Street	43				
Clarendon Road	48				
Coastguard Way	83				
Copse Way	127				
Court Close	76				
Cricket Close	82				
Croft Road	90				
Cross Way	34				
Dairy Close	64				
De Havilland Way	82,94,95				
Dennistoun Avenue	91				
Devon Road	26				
Disraeli Road	57				
Dorset Road	101				
Douglas Avenue	41				
Dragoon Way	30				
Draper Road	88,89				
Ducking Stool Lane	42				
Dunlin Close	99				
Darmii Ologe					
Earlsdon Way	126				
East Cliff Way	111,119				
Edward Road	86				
Elizabeth Avenue	30				
Elm Avenue	34				
Elphinstone Road	138				
Elmwood Way	131,139				
Essex Avenue	36				
Everest Road	85				
LVEIESI MUAU	00				
Fairway Drive	23,41				
Falcon Drive Service Rd	97				

Street Name	Page Number					
Fairfield	50,51					
Fairmile Road	33,36,37,46,47,48					
Falcon Drive	98,99					
Farm Lane	98					
Fitzmaurice Road	26,28					
Forest Rise	122					
Forest Way	122					
Fountain Way	42					
Freshwater Road	111,113					
Friars Road	96,99					
Fulmar Road	98					
Gardner Road	26					
Gleadowe Avenue	22,40					
Glengarry Way	111					
Glenville Road	143					
Gordon Road	136,137					
Grange Road	104,107					
Greenways	135					
The Grove	25,33,34,35					
Groveley Road	76					
Grove Road West	28					
Harbour Crescent	81					
Heather Close	143,146					
Highcliffe Road	104,107,118					
High Street	42,43					
Highview Close	38					
Hillside Drive	38,39					
Hinton Wood Avenue	126,127,128,131,133,134					
Hoburne Lane	104					
Holme Road	138					
Hurn Court Lane	12					
Hurn Road	32,39					
Hunt Road	85,86,87					
Hynesbury Road	111,119					
Island View Avenue	96,99					
Ivers are Avenue	25					
Jumpers Avenue	25					
Jumpers Road	28					
Kings Avenue	22,40					
Langley Road	133					
Latch Farm Avenue	46					
The Lawns	139					
Ledbury Road	82,83					
•	1 .					

Street Name	Page Number					
Lights Close	50					
Livingstone Road	56,64					
Lodge Road	25					
Lymington Road	118,120,129,131,137,138,139					
Lyndhurst Road	101,102,110,115,121,122,123					
Magdalen Lane	40					
Maple Close	131					
Marlow Drive	38					
Marlpit Drive	144					
Marmion Green	90					
Martins Hill Lane	67,68,69					
The Meadway	122					
Medina Way	111					
Merlin Way	97					
Merritown Lane	9					
Mill Lane	138, 149					
Mill Road	47					
Millhams Street	42,43					
Millhams Street North	42					
Moffat Road	64					
Monkswell Green	56					
Moorcroft Avenue	65,66					
Montagu Road	139,142					
Mudeford	83,98,100					
Mudeford Green Close	83					
Mudeford Lane	79,82,98					
Mude Gardens	98					
Nea Road	127					
Newlands Road	90					
Normandy Drive	64					
Oak Avenue	13,25					
Oakleigh Way	131					
Orchard Close	40					
Orchid Way	62					
5 1 0						
Park Close	72					
Parkside	125					
Parley Lane	2,8,9,10,11					
Pauntley Road	77,82					
Pennant Road	90					
Peregrine Road	94,97					
Pine Crescent	127,129					
Pinewood Close	144					
Pittmore Road	65					
Poplar Close	138,139					

Street Name	Page Number
Portfield Road	30,48
Princess Avenue	43,45
Priors Close	119
Purewell	54,56
Purewell Close	76
Purewell Cross Road	64
Quay Road	43,45,58
Queens Avenue	45
Queens Road	76,77
	-,
Ranelagh Road	131
Raven Way	97
Redan Close	131
Regency Crescent	27
Regent Way	43
Reid Street	47,48
Ringwood Road	143,144,148
Riverlea Road	41
River Way	13,15,16,17,18,20
Robins Way	100
Rothesay Drive	129,130,131
Rotterdam Drive	64
Royal Close	46
The Runway	107,108
Russell Drive	77
Sainsburys Access Road	101
Salisbury Road	66,70,71,72,74,75
Sandown Road	76
Sandy Lane	32
St. Catherines Way	20
St Catherines Parade	36
St. Margarets Avenue	41,43,45
Saufland Drive	116
Saxonford Road	111,119
Scotts Hill Lane	64
Seafield Road	111,119
Seaton Road	138,139
Seaway Avenue	111,118,119
Sheldrake Road	99
Silver Street	43
Silver Way	129
Smugglers Lane North	116,125
Smugglers Lane South	116,127
Somerford Road	76,89,90,91,102,105
Somerford Service Road	89,90,91,102,105
Somerford Way	11-1-1

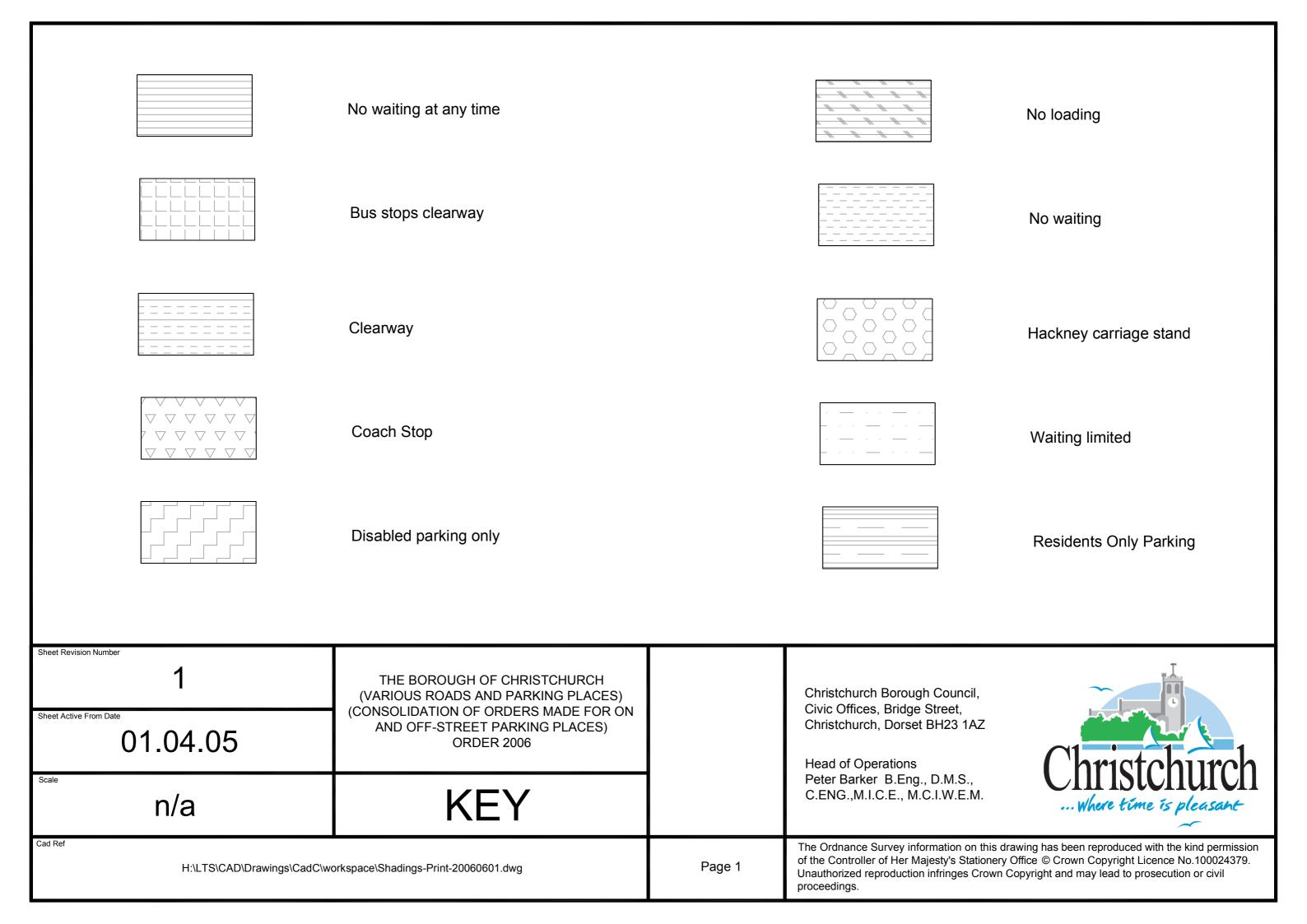
Street Name	Page Number					
Somerset Road	26					
Sopers Lane	41,42,43,44					
Southcliffe Road	95,111					
South View Road	41					
Stanley Road	136,137					
Stanpit	76,77,80					
Station Road	49					
Stony Lane	53,54,62,65,67					
Stony Lane South	54,56					
Stour Road	24,40,41,44,49					
Stourbank Road	40,41					
Stourvale Avenue	13,25					
Stour Way	16					
Stroud Park Avenue	89					
Stuart Road	137,139					
Suffolk Avenue	36					
Twynham Avenue	40,49					
1 Wylliam Avenue	+0,+0					
Valiant Way	108					
Vecta Close	111					
Victoria Road	80					
Viking Way	98					
Warren Avenue	83					
Waterford Gardens	140					
Waterford Place	140,142					
Waterford Road	139,142					
Watermill Road	46					
Wharncliffe Gardens	139					
Wharncliffe Road	131,140,141,142					
Walkford Road	144,146,148,150					
Whitehall	43,45					
Wickfield Avenue	43					
Wickfield Close	43					
Wick Lane	43,45					
Willow Drive	44					
Willow Way	44					
Wilverley Road	102,104,105,106					
Woodfield Gardens	124					
Woodhayes Avenue	133					
Woodland Way	117,120,127					
Woodstock Road	66					
Wortley Road	137,139,140					
Wren Close	99					

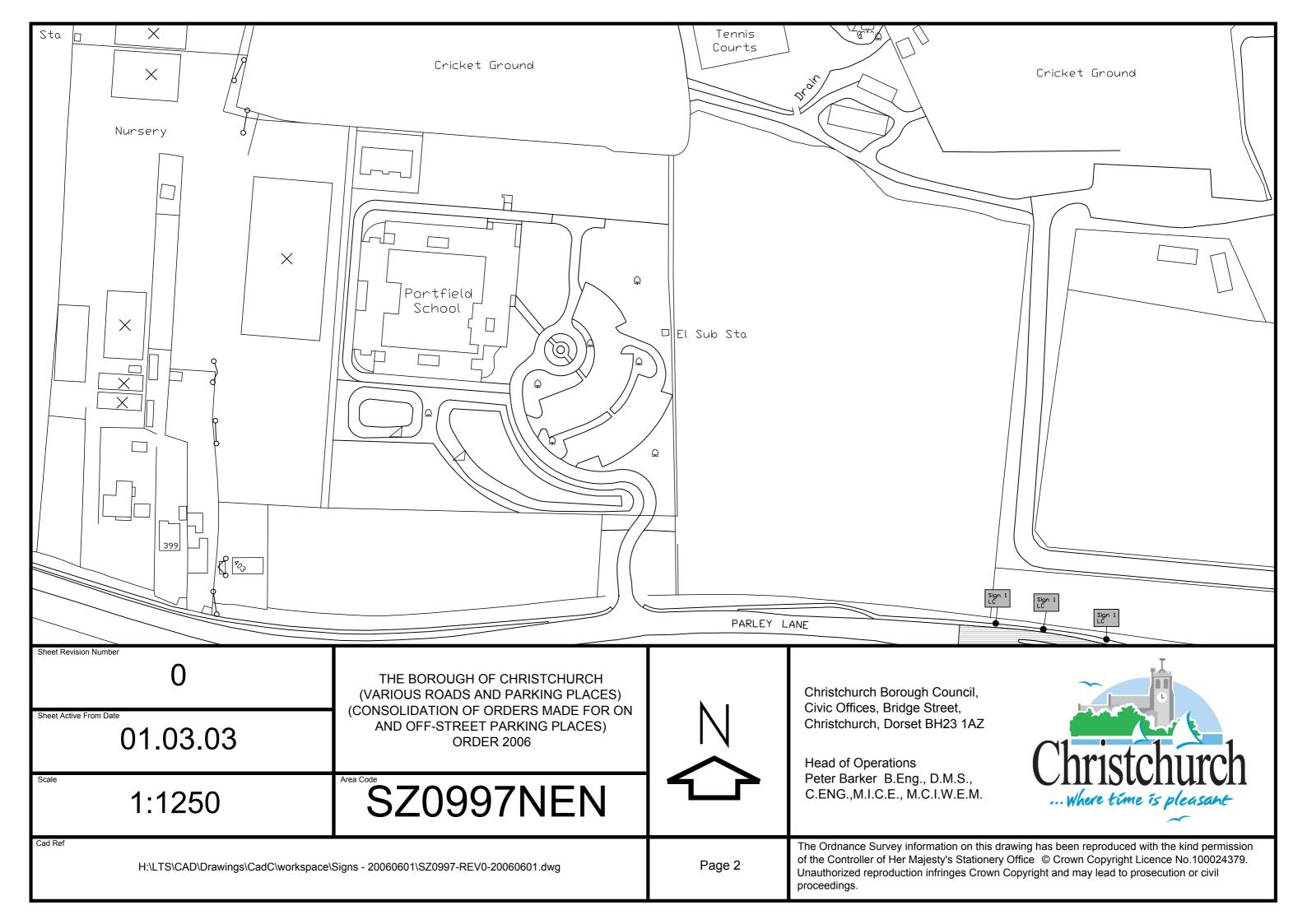
ACTIVE DATES OF EACH SIGNS SHEET REVISION NUMBER

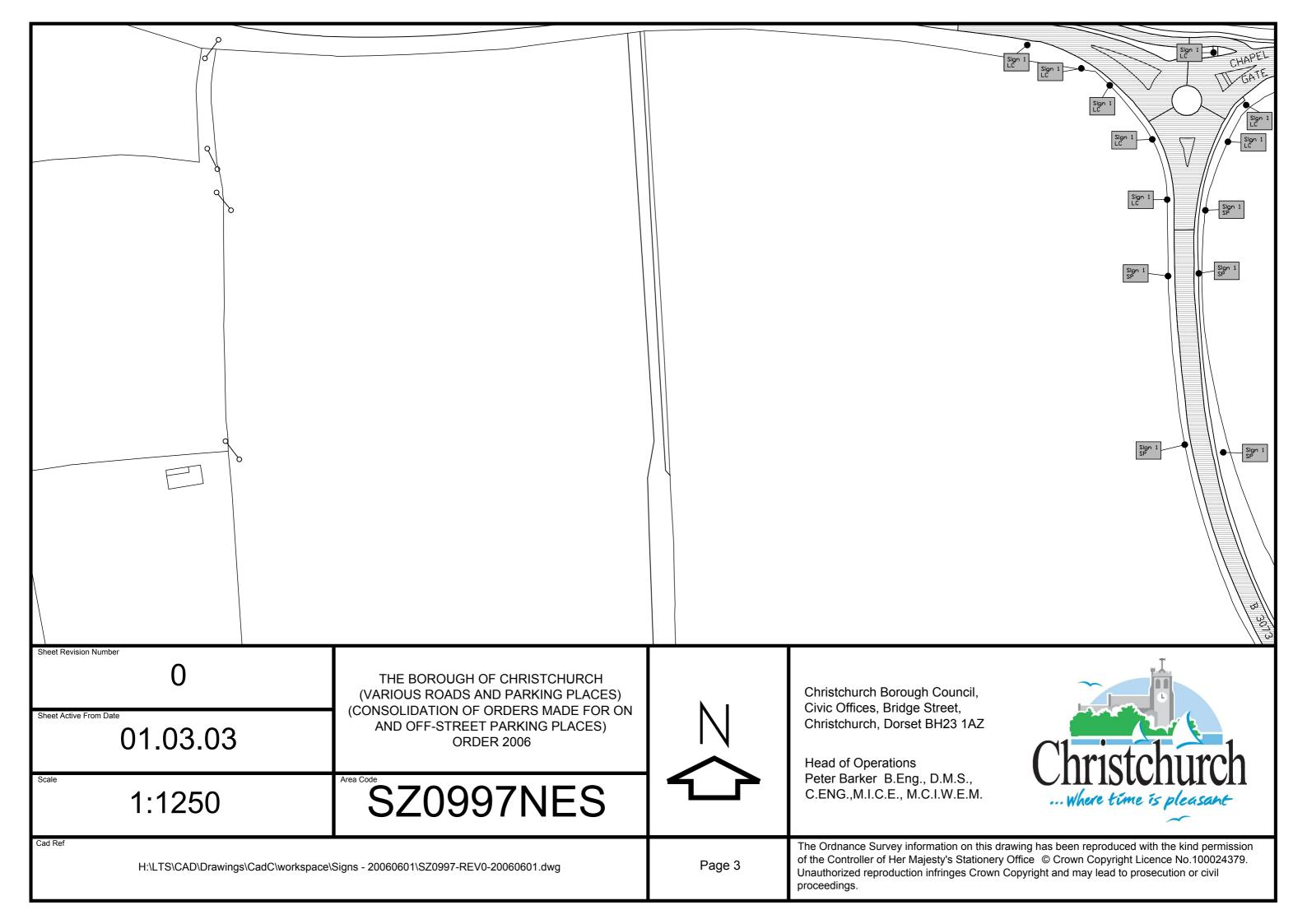
Area Code	0	1	2	3	4	5	6	Page No.
SZ0997NEN	01.03.03							2
SZ0997NES	01.03.03							3
SZ0997SEN	01.03.03							4
SZ1097NWN	01.03.03							5
SZ1097NWS	01.03.03							6
SZ1097NES	01.03.03							7
SZ1097SWN	01.03.03							8
SZ1097SEN	01.03.03							9
SZ1197SWN	01.03.03							10
SZ1197SEN	01.03.03							11
SZ1197SES	01.03.03							12
SZ1393NEN	01.03.03							13
SZ1393NES	01.03.03							14
SZ1394NEN	01.03.03							15
SZ1394NES	01.03.03							16
SZ1394SEN	01.03.03							17
SZ1394SES	01.03.03							18
SZ1395NEN	01.03.03							19
SZ1395SES	01.03.03							20
SZ1396SWS	01.03.03							21
SZ1492NEN	01.03.03							22
SZ1492NES	01.03.03							23
SZ1492SEN	01.03.03							24
SZ1493NWN	01.03.03							25
SZ1493NWS	01.03.03	01.03.04	01.04.05					26
SZ1493NEN	01.03.03	01.04.05						27
SZ1493NES	01.03.03	1			İ	İ		28
SZ1493SWN	01.03.03	İ			1			29
SZ1493SEN	01.03.03							30
SZ1493SES	01.03.03							31
SZ1494NWN	01.03.03							32
SZ1494NWS	01.03.03							33
SZ1494SWN	01.03.03							34
SZ1494SWS	01.03.03							35
SZ1494SEN	01.03.03							36
SZ1494SES	01.03.03							37
SZ1494SES SZ1495SWN	01.03.03							38
SZ1495SWN	01.03.03							39
SZ1592NWN	01.03.03	04.04.05						40
SZ1592NWS	01.03.03	01.04.05						41
SZ1592NEN	01.03.03	01.03.04	04.04.05					42
SZ1592NES	01.03.03	01.03.04	01.04.05					43
SZ1592SWN	01.03.03							44
SZ1592SEN	01.03.03							45
SZ1593NWN	01.03.03							46
SZ1593NWS	01.03.03	01.04.05						47
SZ1593SWN	01.03.03							48
SZ1593SWS	01.03.03							49
SZ1593SEN	01.03.03	01.04.05						50
SZ1593SES	01.03.03	01.04.05						51
SZ1594SWS	01.03.03							52
SZ1595SEN	01.03.03							53
SZ1692NWN	01.03.03							54
SZ1692NWS	01.03.03							55
SZ1692NEN	01.03.03							56
SZ1692NES	01.03.03							57
SZ1692SWN	01.03.03							58
SZ1693NWS	01.03.03							59
SZ1693NES	01.03.03							60
SZ1693SWN	01.03.03							61
SZ1693SWS	01.03.03	01.03.04			1	İ		62
SZ1693SEN	01.03.03				1			63
SZ1693SES	01.03.03	İ			1			64
SZ1694NWN	01.03.03		1		1			65
SZ1694NEN	01.03.03							66
SZ1694SWN	01.03.03							67
SZ1694SWS	01.03.03		+				+	68
SZ1694SWS SZ1694SEN	01.03.03				1			69
SZ1694SEN SZ1695NWN								70
	01.03.03							
SZ1695NWS	01.03.03		-		1		1	71
SZ1695SWN	01.03.03		-		1			72
SZ1695SWS	01.03.03							73
SZ1695SES	01.03.03		-		1			74
SZ1696SWS	01.03.03		-		1			75
SZ1792NWN	01.03.03	01.04.05						76
SZ1792NWS	01.03.03	01.04.05						77

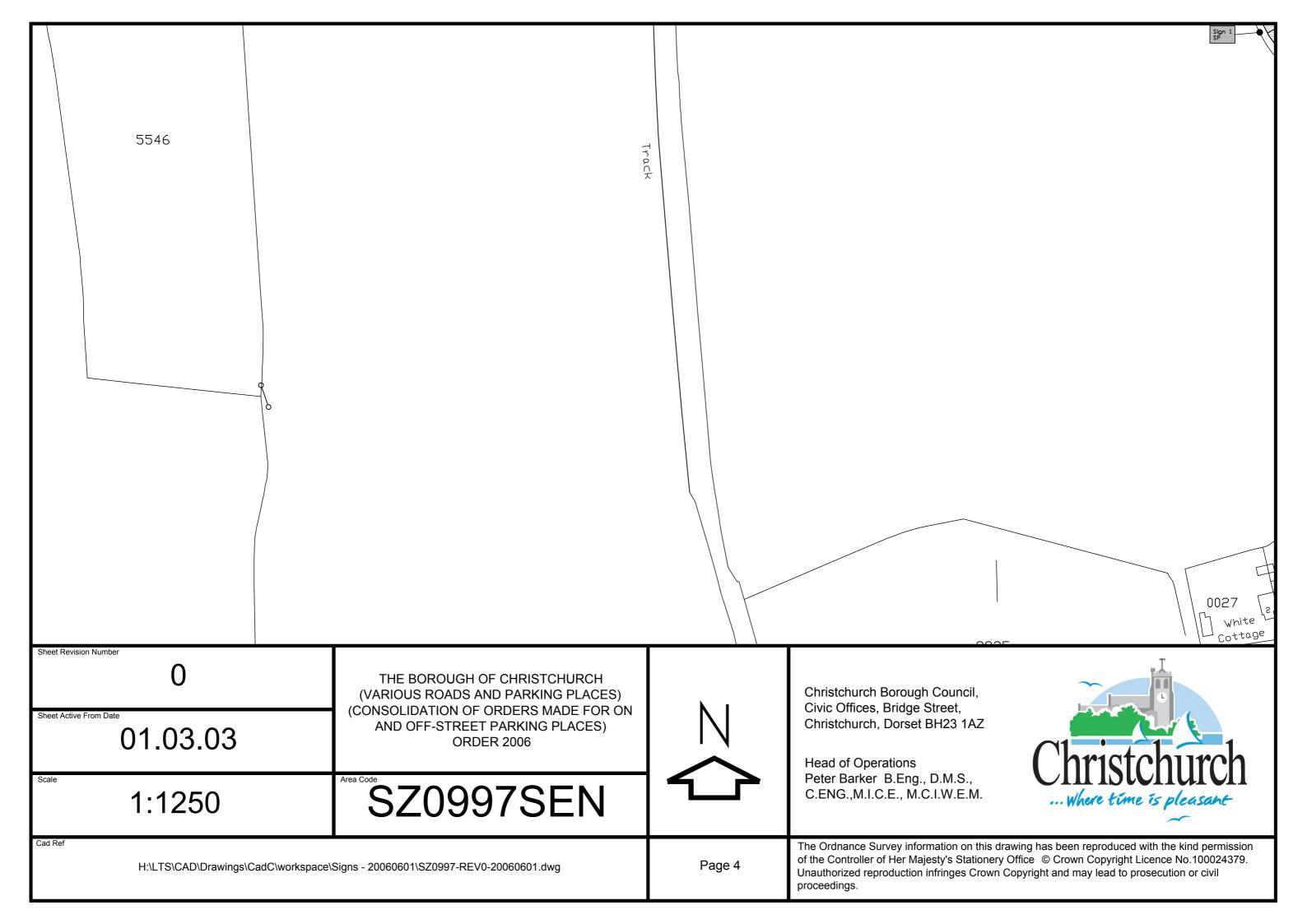
Area Code	0	1	2	3	4	5	6	Page No
SZ1792NEN	01.03.03							78
SZ1792NES	01.03.03							79
SZ1792SWN SZ1792SWS	01.03.03 01.03.03	01.04.05						80 81
SZ1792SWS SZ1792SEN	01.03.03	01.04.05						82
SZ1792SEN	01.03.03	01.04.05						83
SZ1793NWN	01.03.03	01.04.03						84
SZ1793NWS	01.03.03							85
SZ1793NEN	01.03.03							86
SZ1793NES	01.03.03							87
SZ1793SWN	01.06.06							88
SZ1793SWS	01.03.03							89
SZ1793SEN	01.03.03							90
SZ1793SES	01.03.03							91
SZ1891NWN	01.03.03							92
SZ1892NWN	01.03.03							93
SZ1892NWS	01.03.03							94
SZ1892NEN	01.03.03							95
SZ1892NES	01.03.03							96
SZ1892SWN	01.03.03	01.04.05						97
SZ1892SWS	01.03.03	01.04.05						98
SZ1892SEN	01.03.03	01.04.05		-	-			99
SZ1892SES	01.03.03							100
SZ1893NWN	01.03.03			-				101
SZ1893NWS SZ1893NEN	01.03.03 01.03.03			-				102
SZ1893NEN SZ1893NES	01.03.03			+				103
SZ1893NES SZ1893SWN	01.03.03	01.04.05						104
SZ1893SWN	01.03.03	01.04.00		+				105
SZ1893SEN	01.03.03							107
SZ1893SES	01.03.03	01.04.05						108
SZ1894SEN	01.03.03	01.01.00						109
SZ1894SES	01.03.03							110
SZ1992NWN	01.03.03							111
SZ1992NWS	01.03.03	01.04.05						112
SZ1992NEN	01.03.03							113
SZ1992SWN	01.03.03							114
SZ1993NWS	01.03.03							115
SZ1993NEN	01.03.03							116
SZ1993NES	01.03.03							117
SZ1993SWN	01.03.03							118
SZ1993SWS	01.03.03							119
SZ1993SEN	01.03.03							120
SZ1994NWS	01.03.03							121
SZ1994NES	01.03.03							122
SZ1994SWN	01.03.03							123
SZ1994SEN	01.03.03							124
SZ1994SES	01.06.06			-				125
SZ2093NWN	01.03.03			-				126
SZ2093NWS SZ2093NES	01.03.03			-				127 128
SZ2093NES SZ2093SWN	01.03.03 01.03.03			+	-			128
SZ2093SWN	01.03.03			+				130
SZ2093SWS	01.03.03			+				131
SZ2093SEN	01.03.03							132
SZ2094SWN	01.03.03							133
SZ2094SWS	01.03.03							134
SZ2094SES	01.04.05							135
SZ2193NWN	01.03.03	01.03.04						136
SZ2193NWS	01.03.03	01.03.04						137
SZ2193NEN	01.03.03							138
SZ2193NES	01.03.03							139
SZ2193SWN	01.03.03							140
SZ2193SWS	01.03.03							141
SZ2193SEN	01.03.03							142
SZ2194NWN	01.03.03							143
SZ2194NWS	01.03.03							144
SZ2194NES	01.03.03							145
SZ2194SWN	01.03.03							146
SZ2194SWS	01.04.05							147
SZ2194SEN	01.03.03							148
SZ2293NWS	01.06.06							149
SZ2294NWS	01.03.03							150

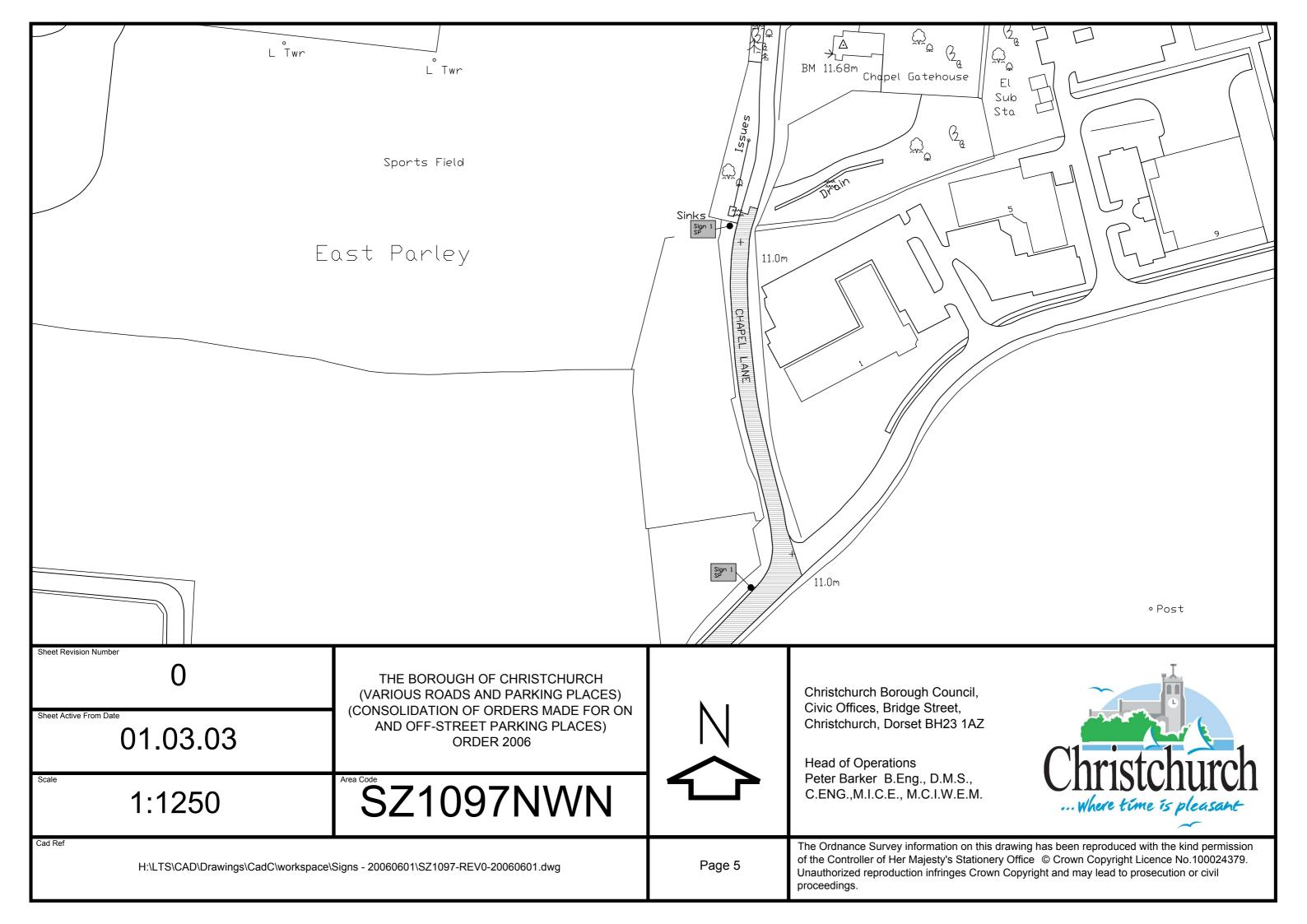
THIS SIGNS SHEET REVISION NUMBER 3 THIS SIGNS SHEET ACTIVE FROM 01.06.06

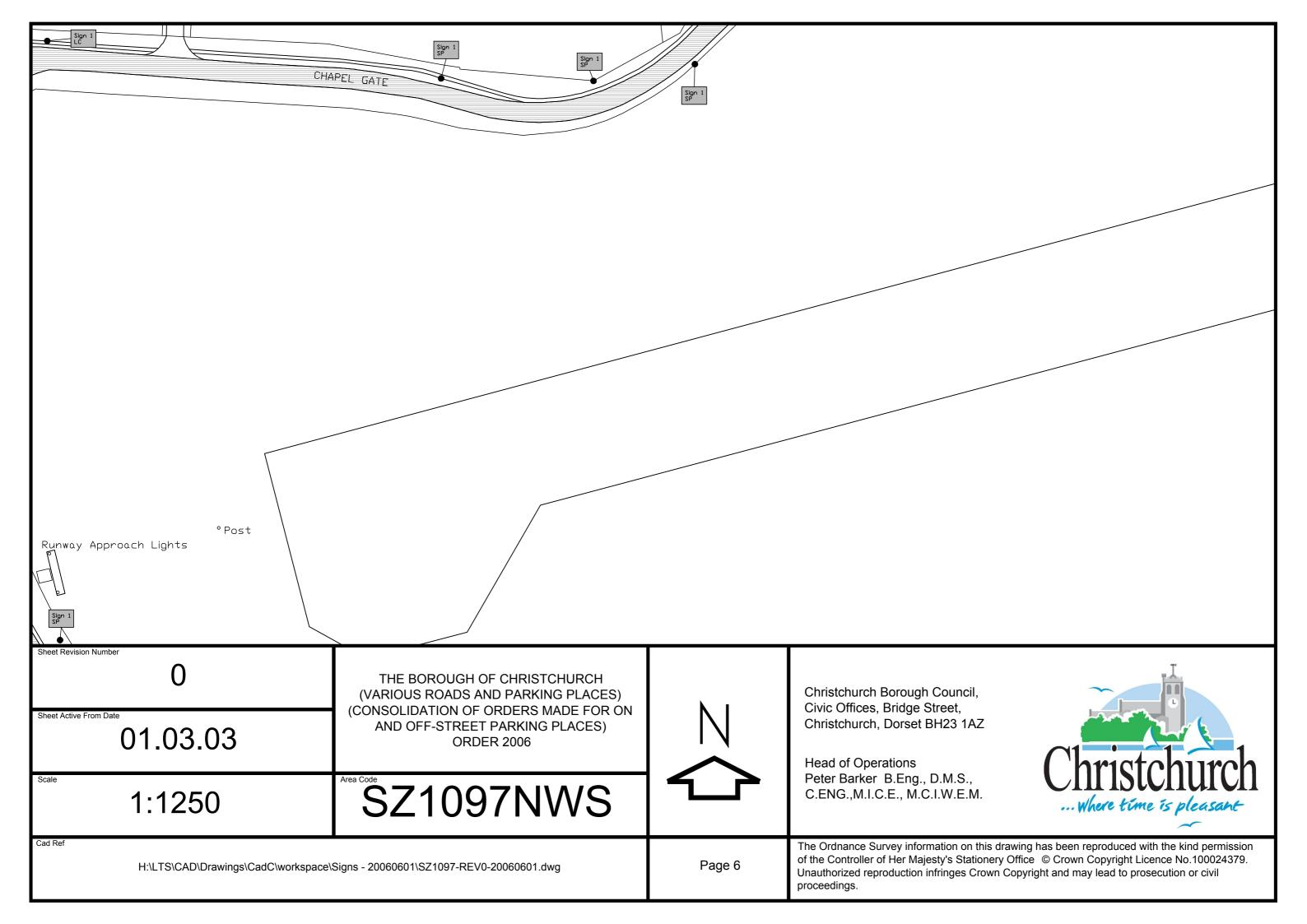


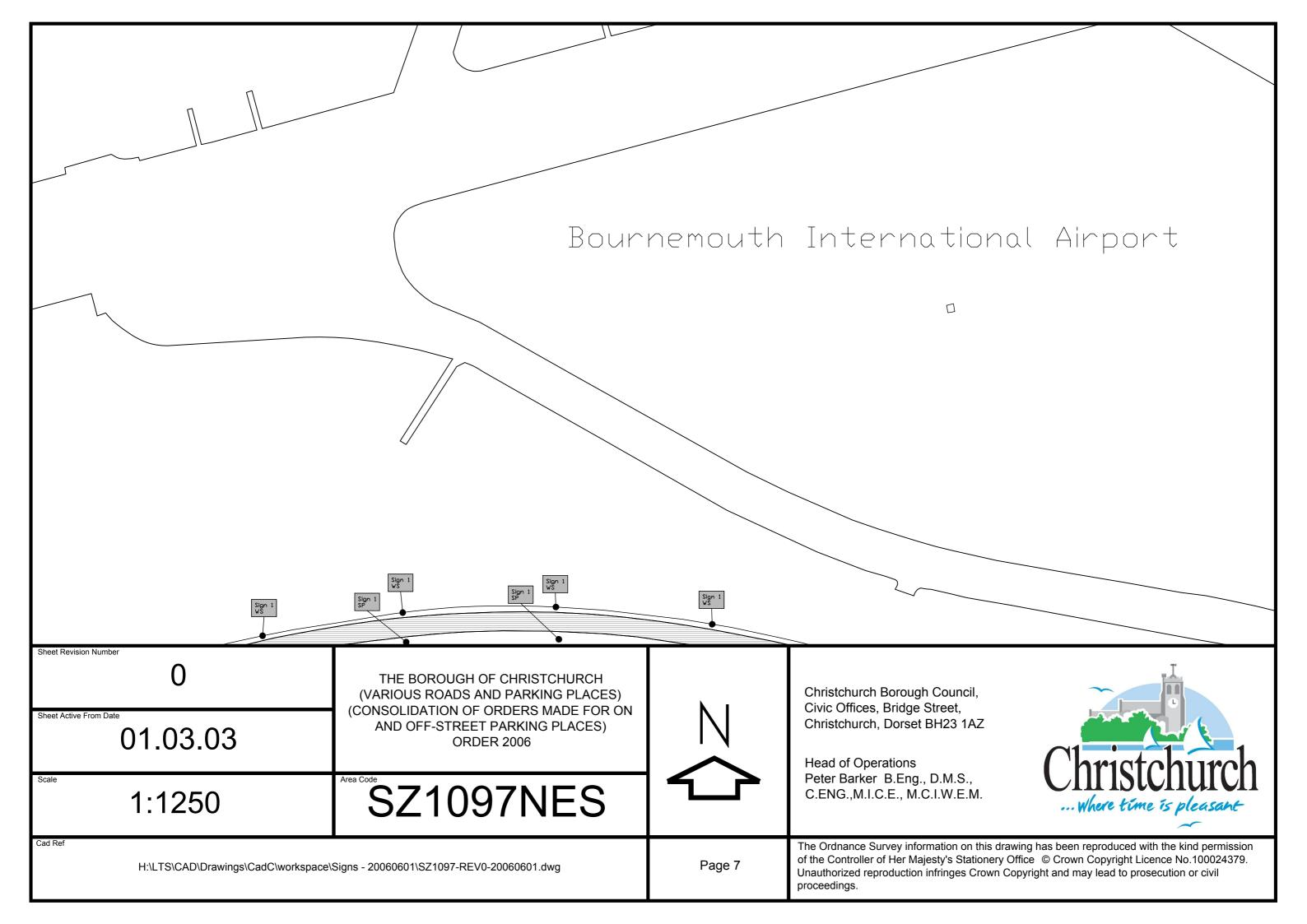


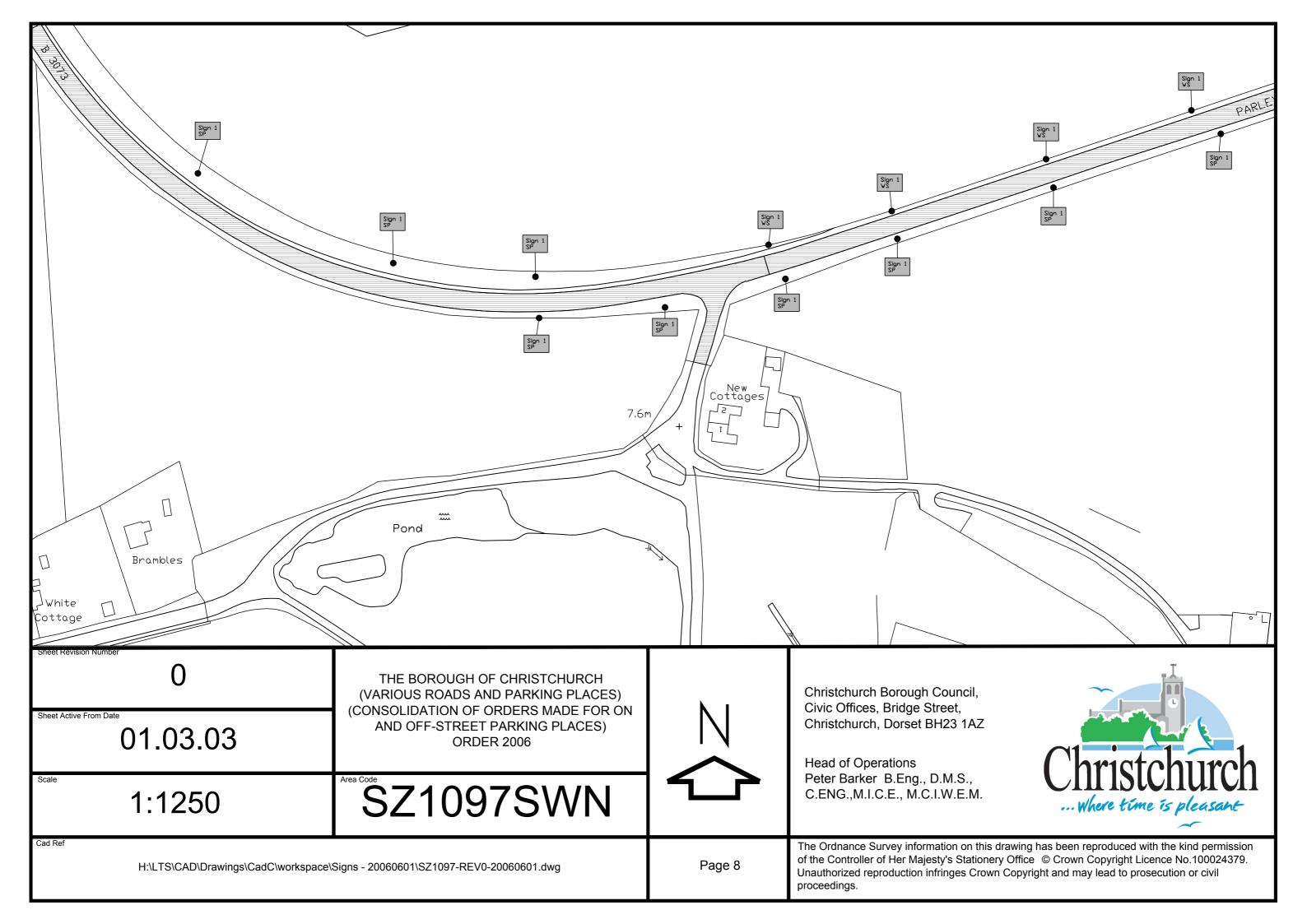


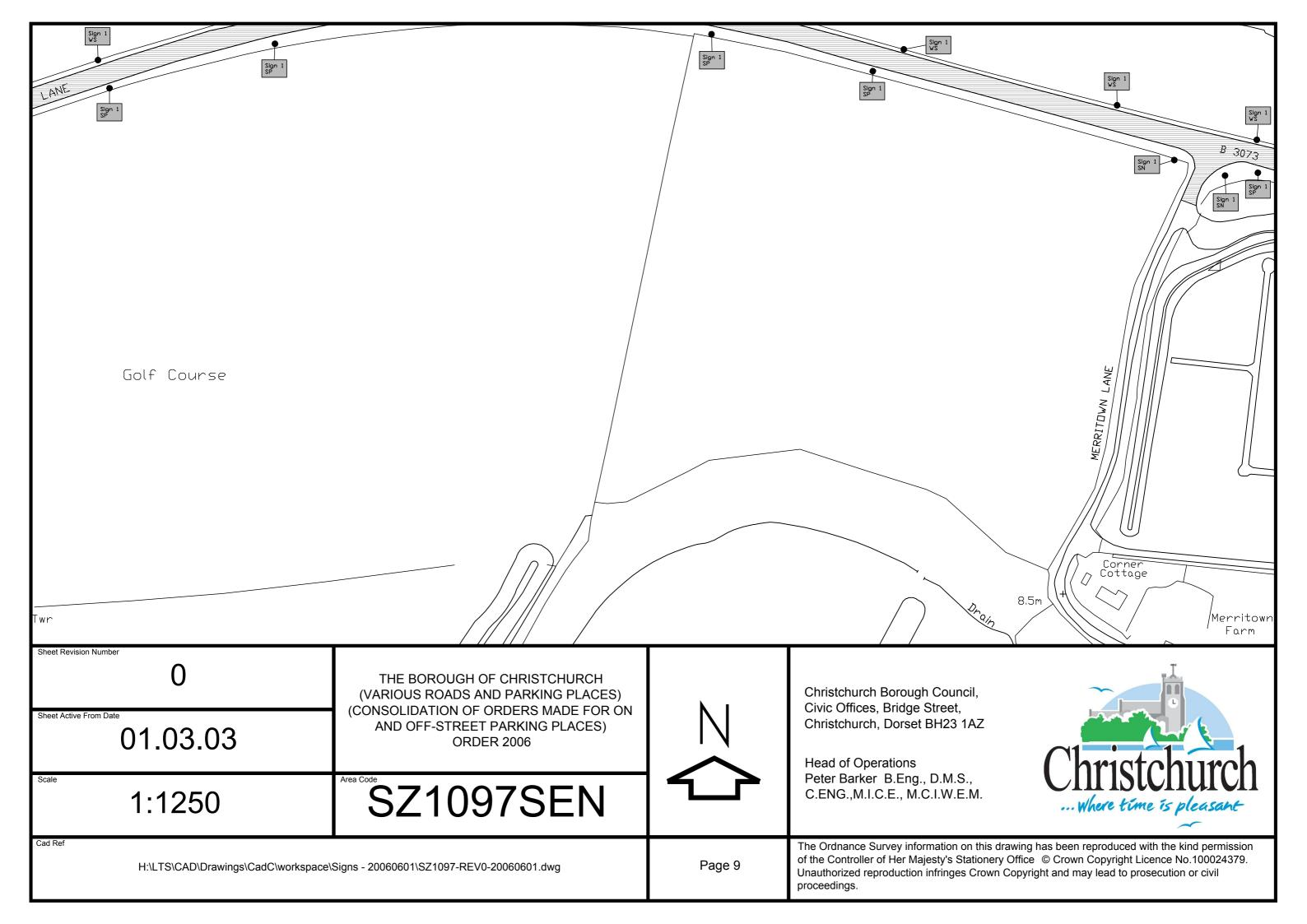


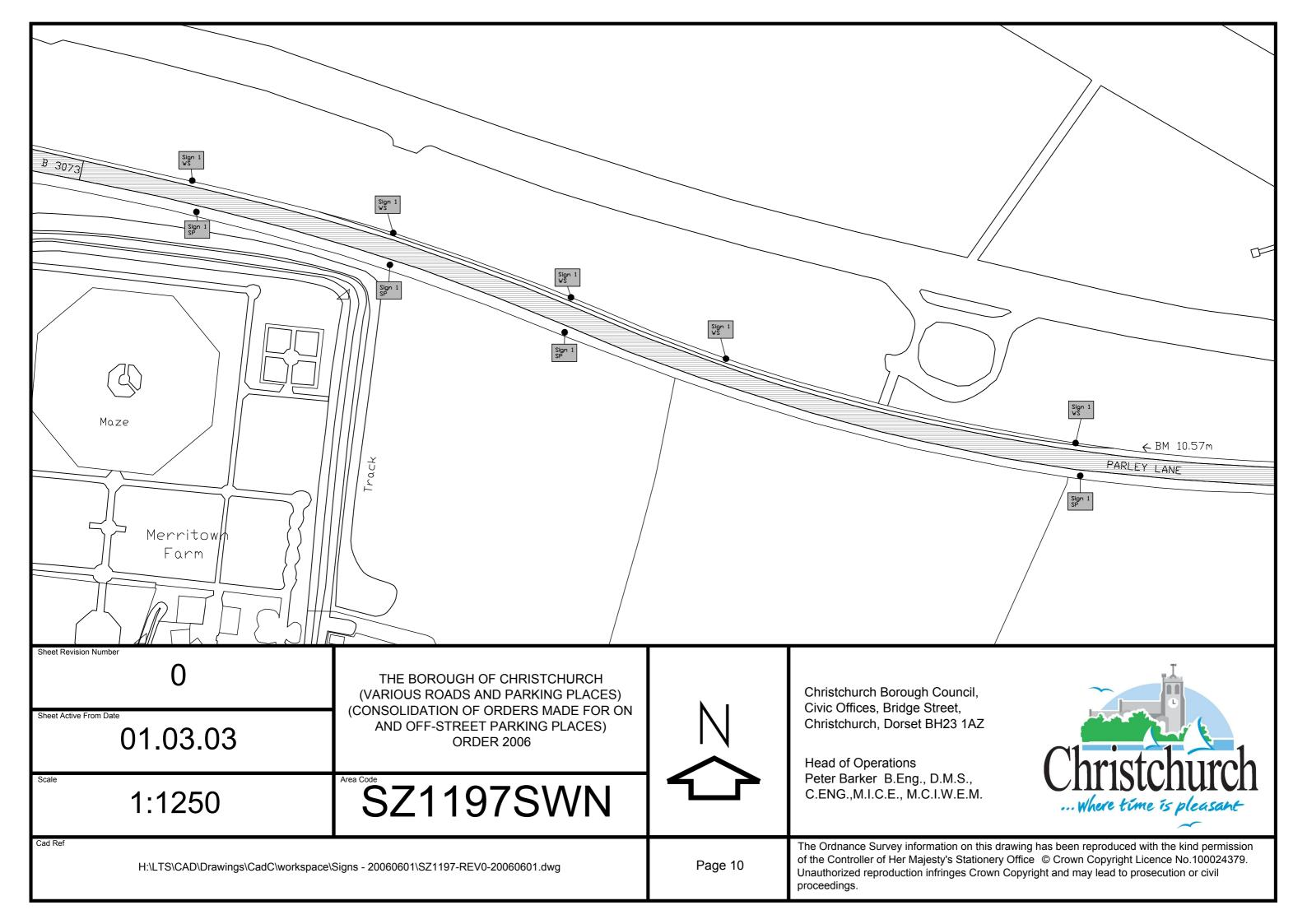


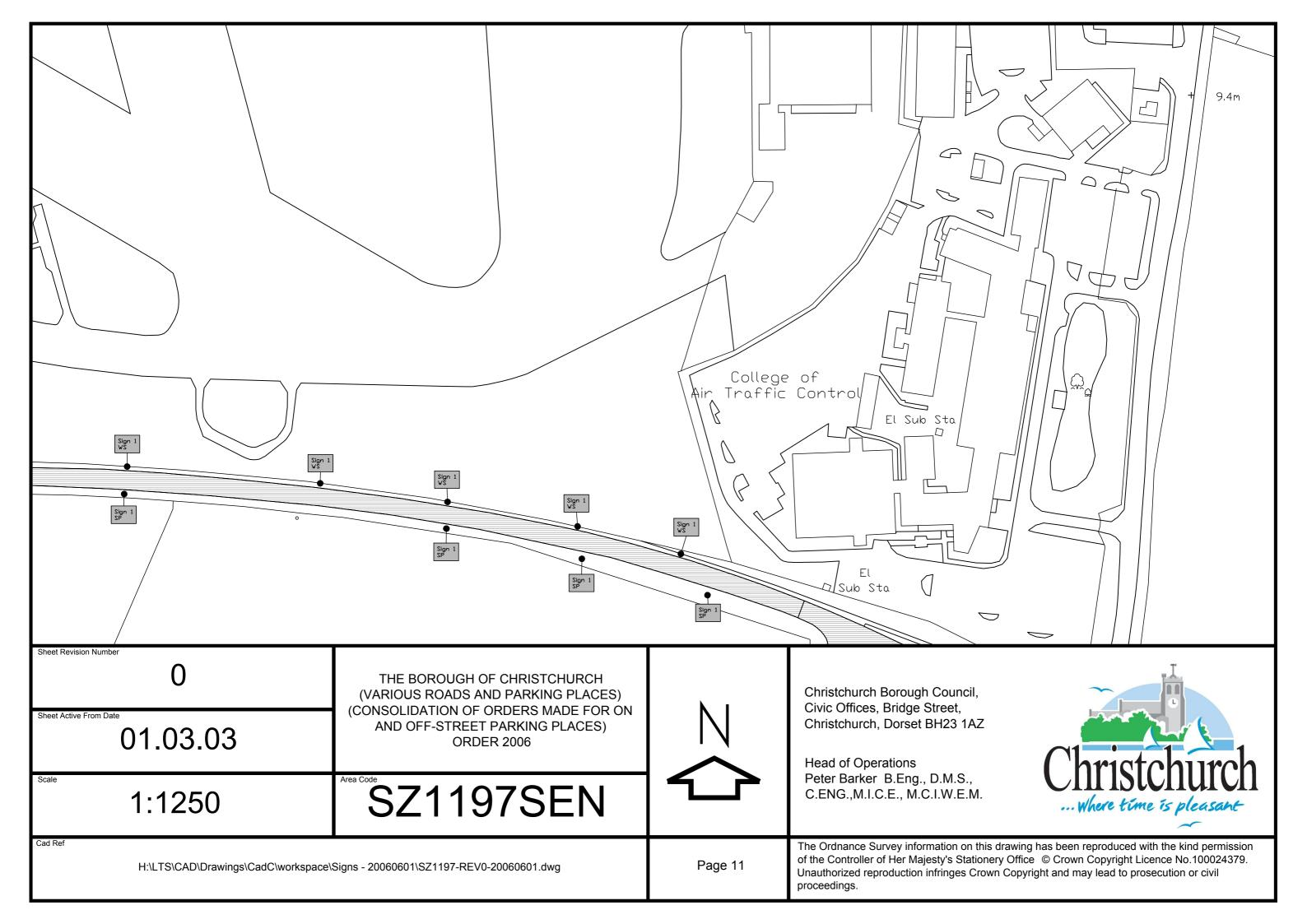


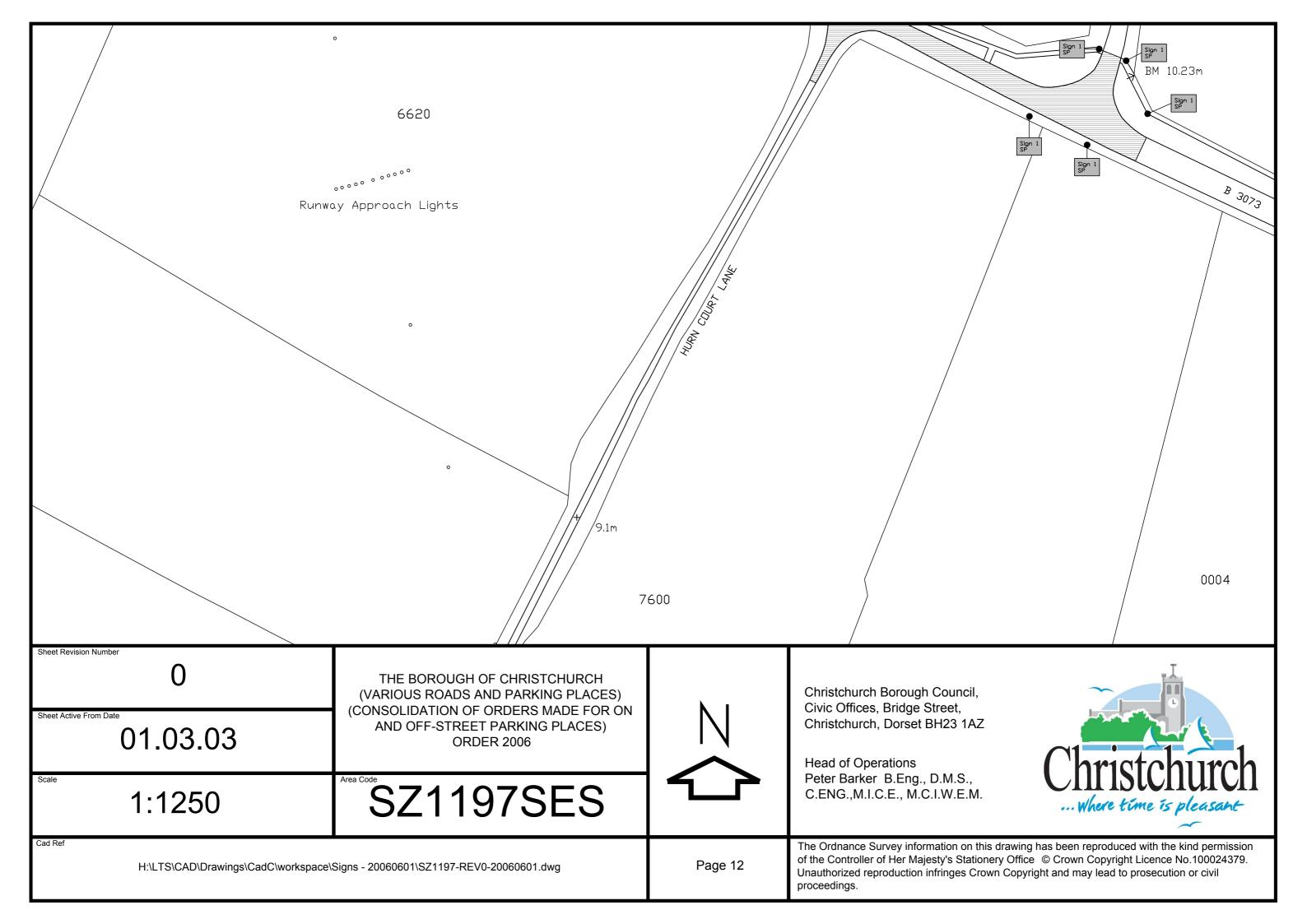


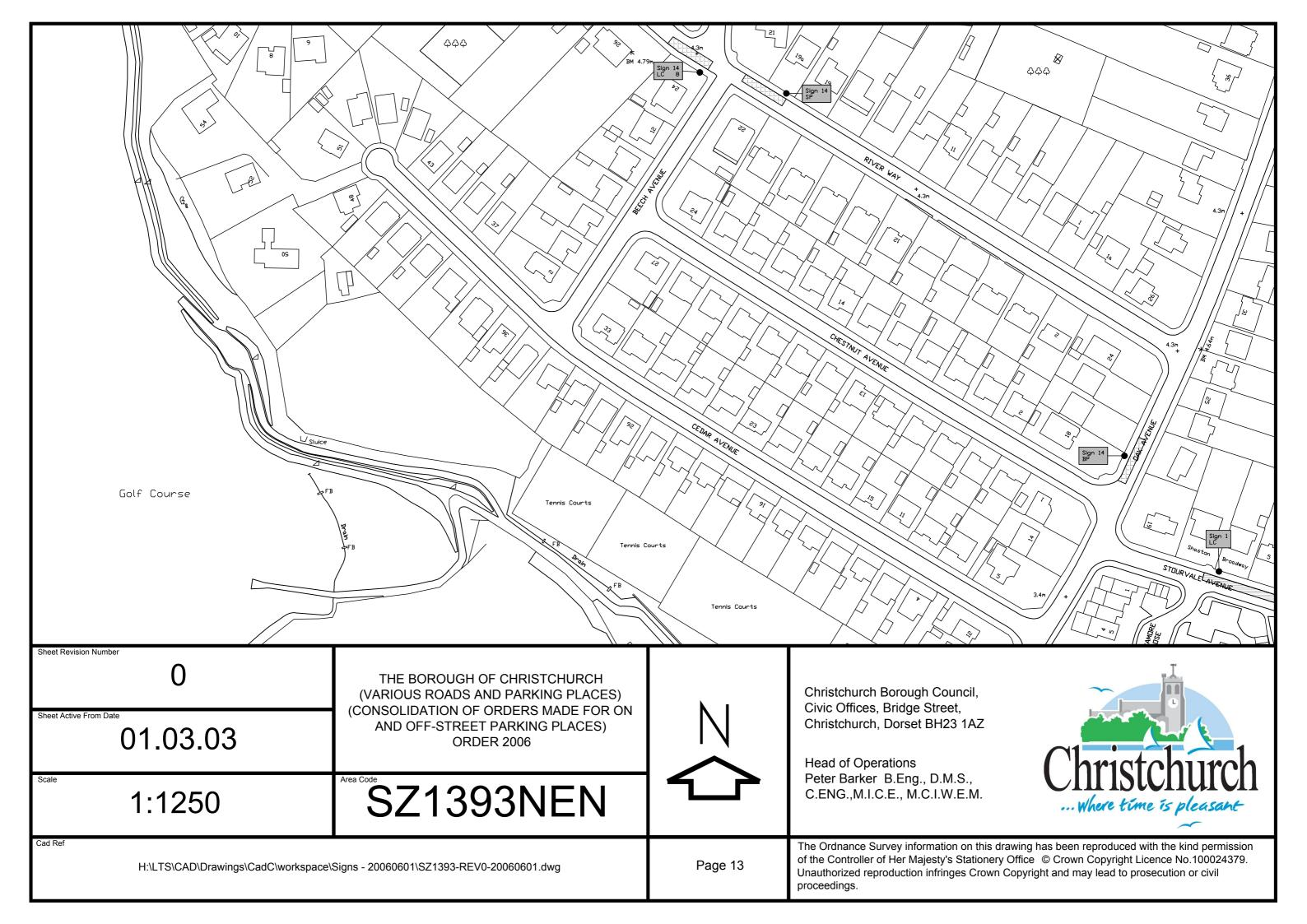


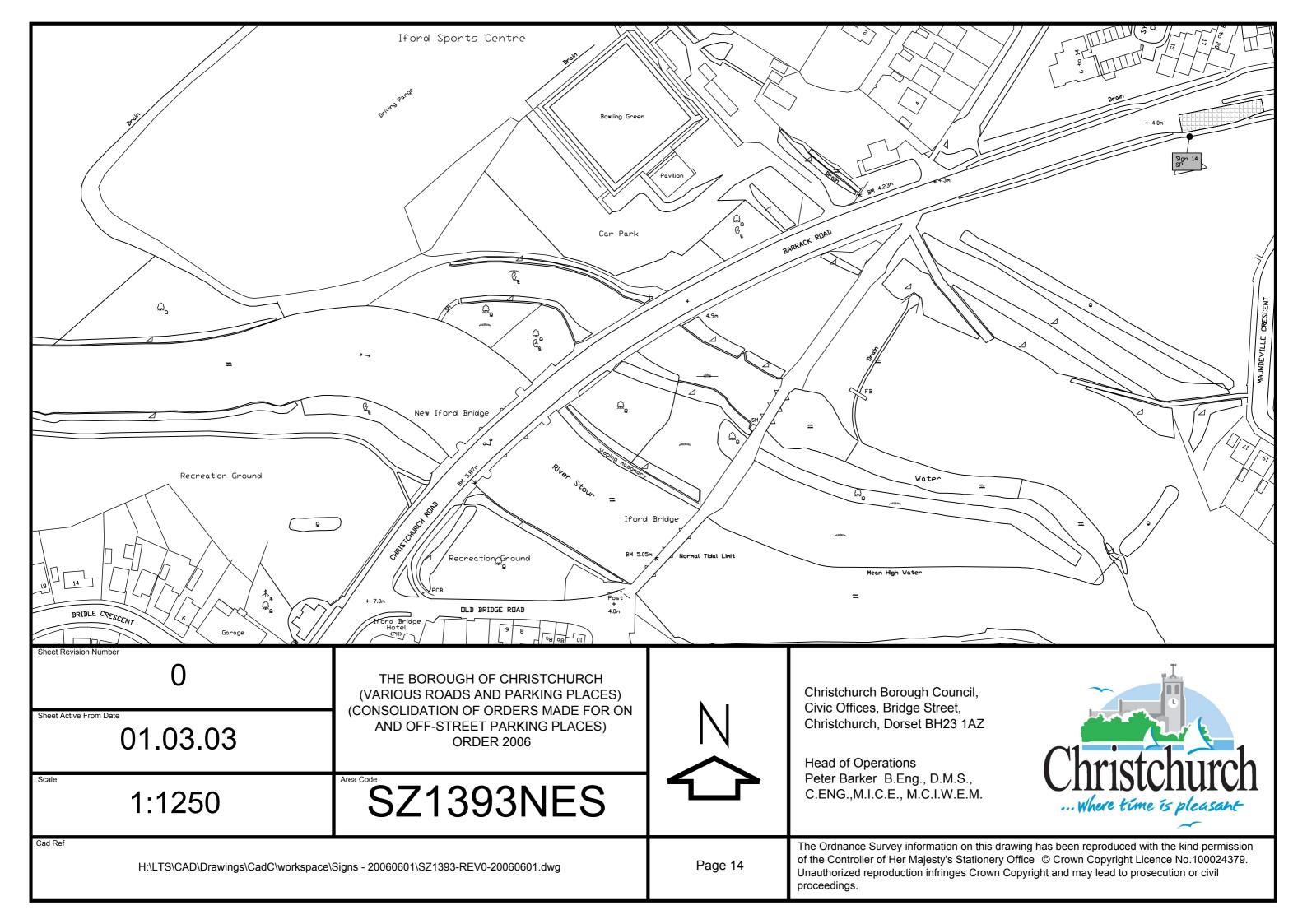


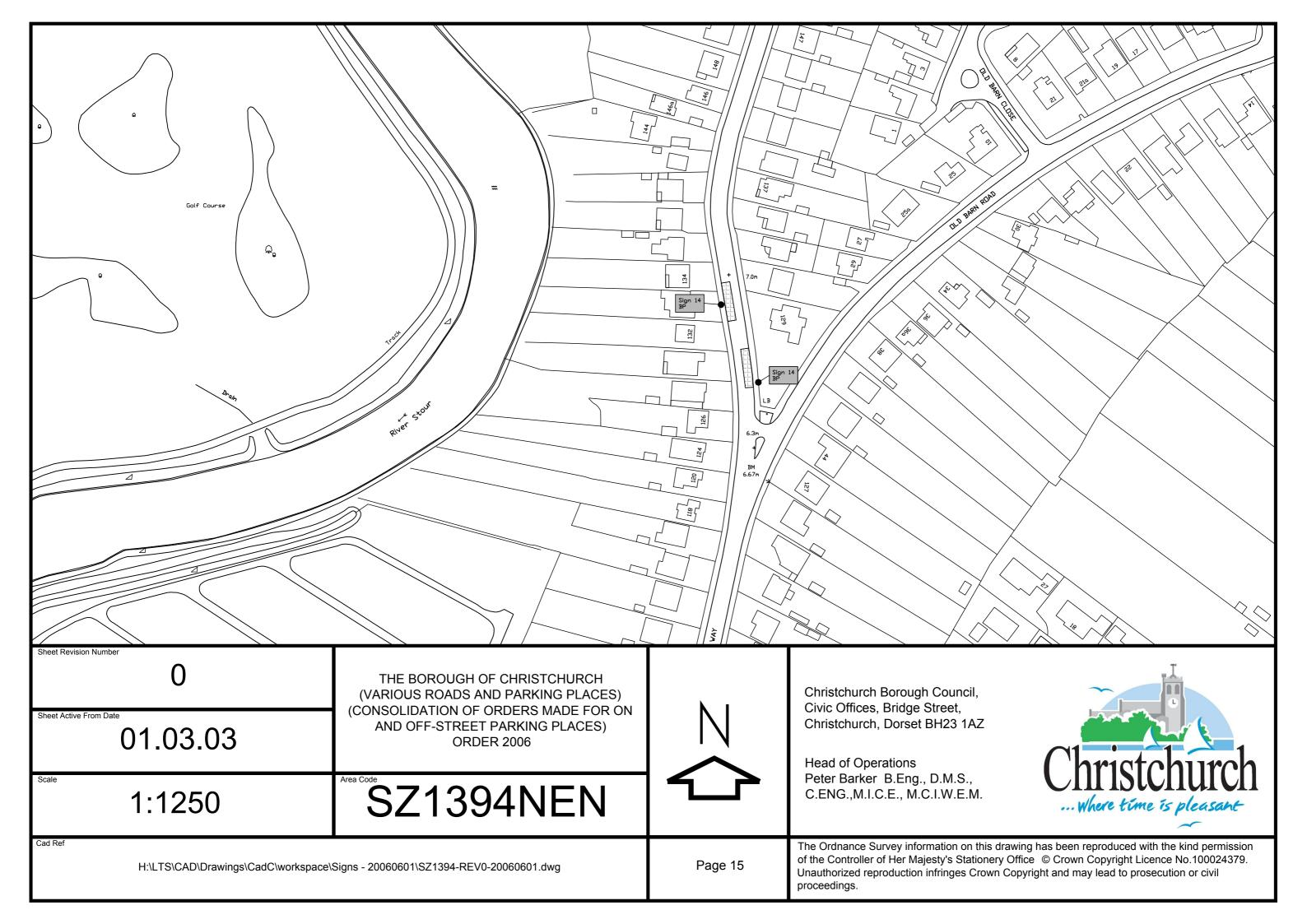


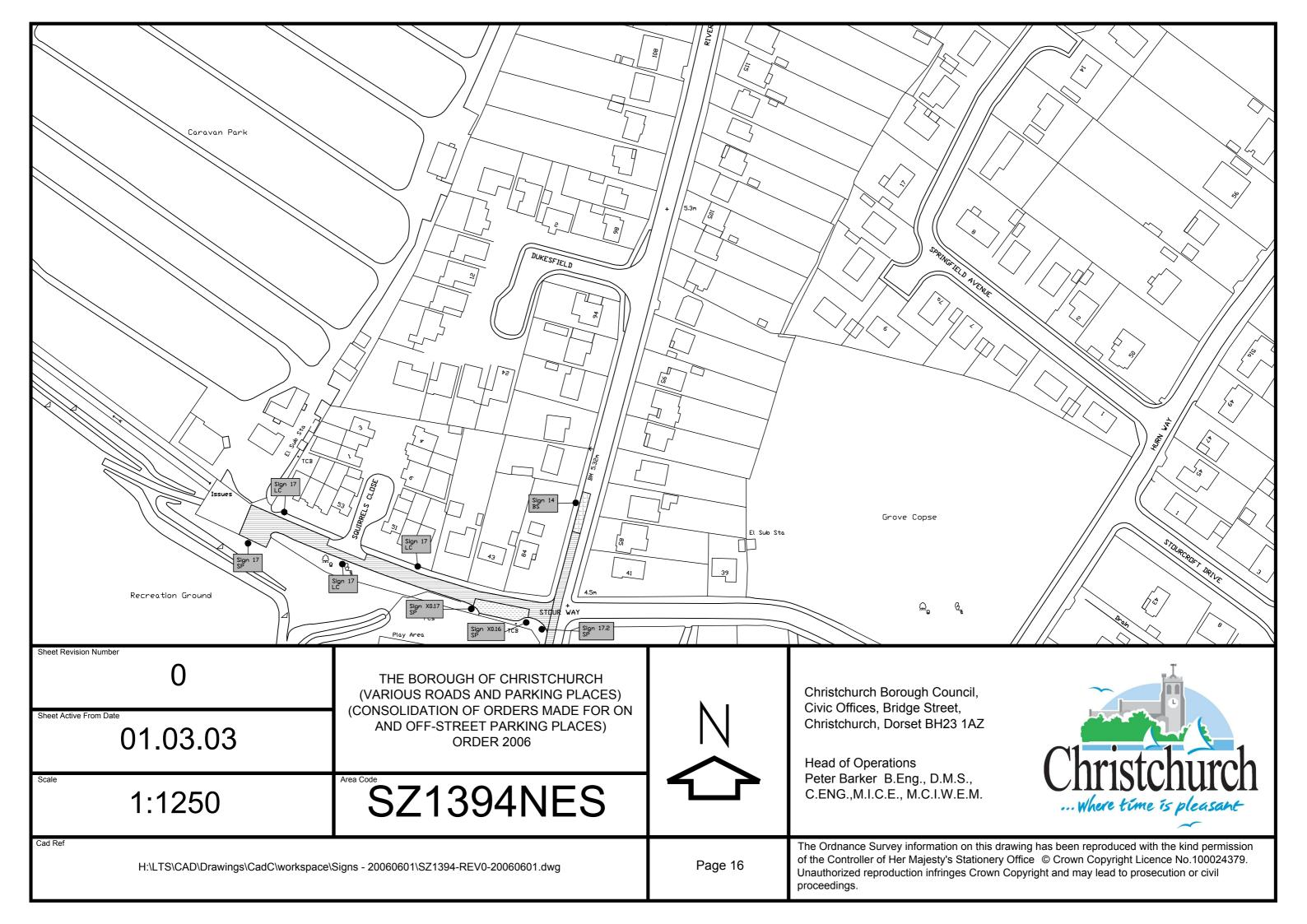


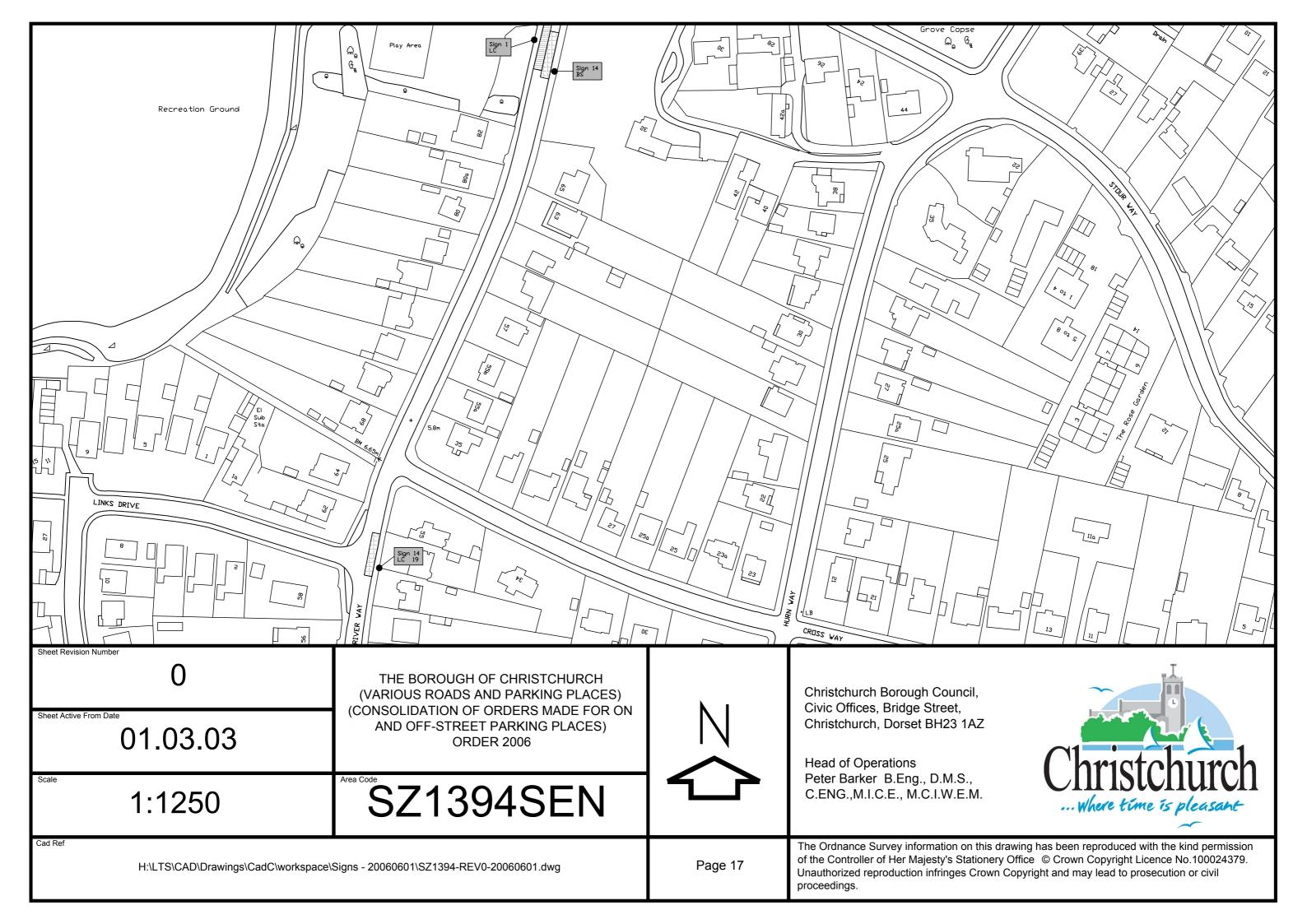


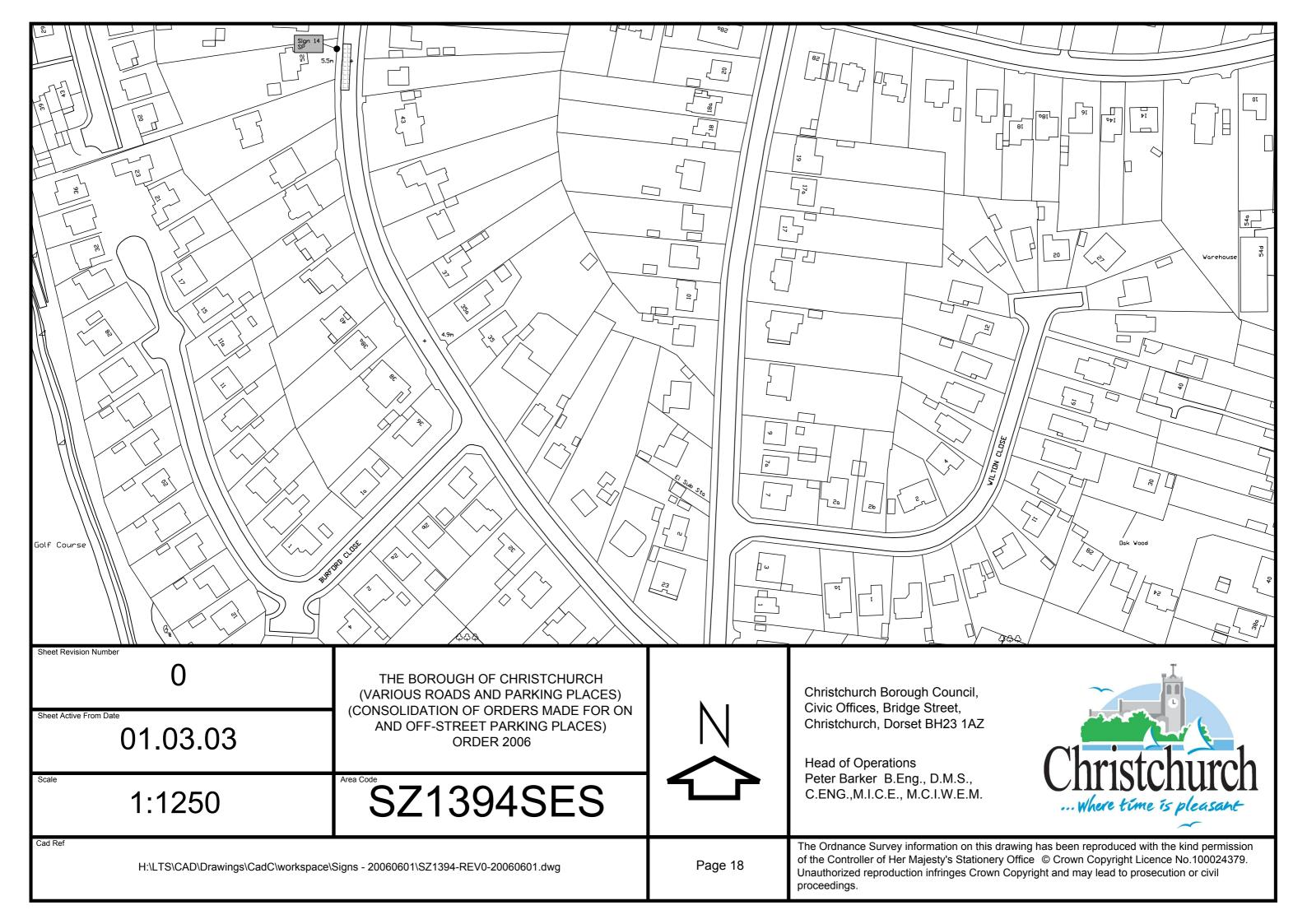


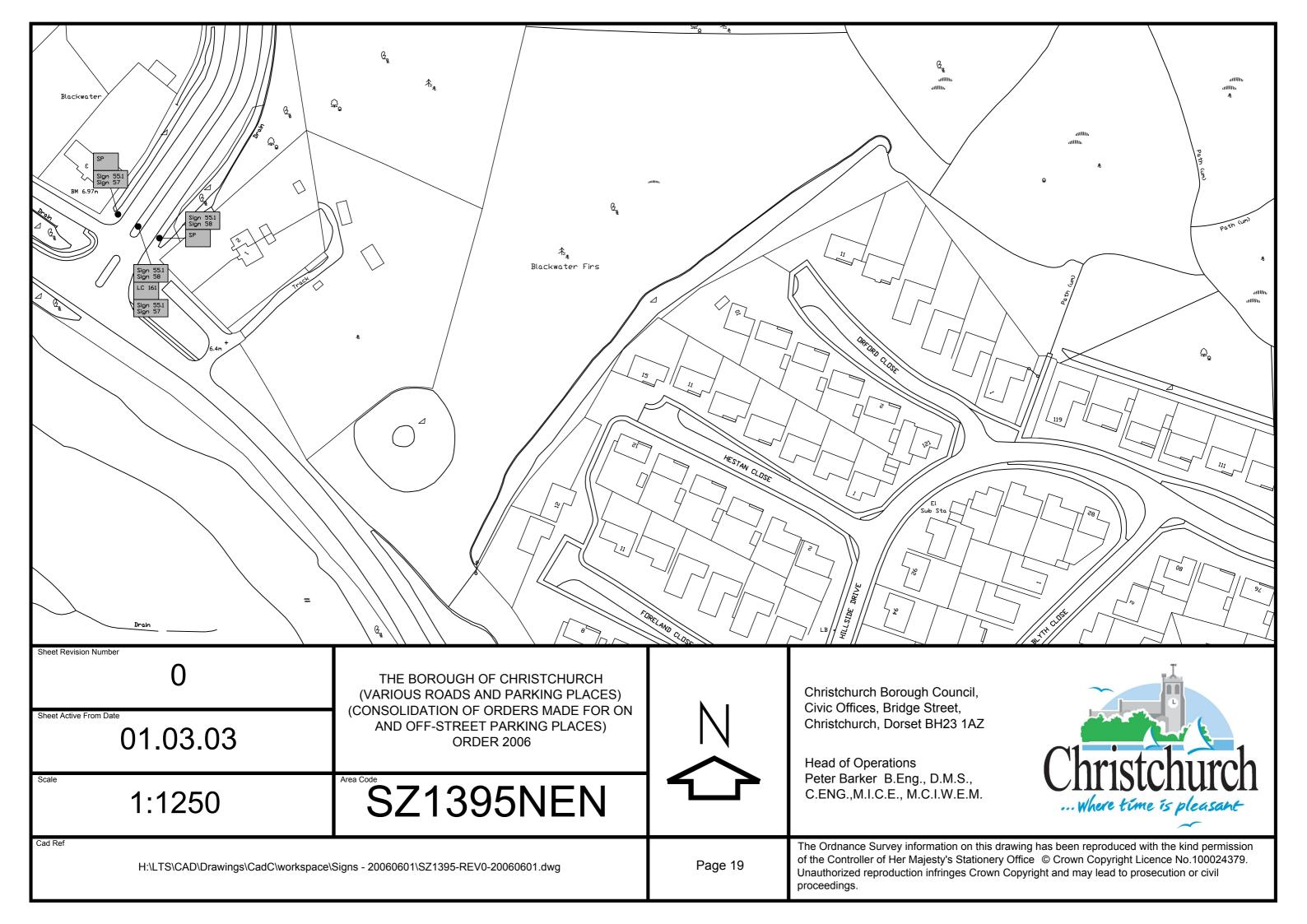


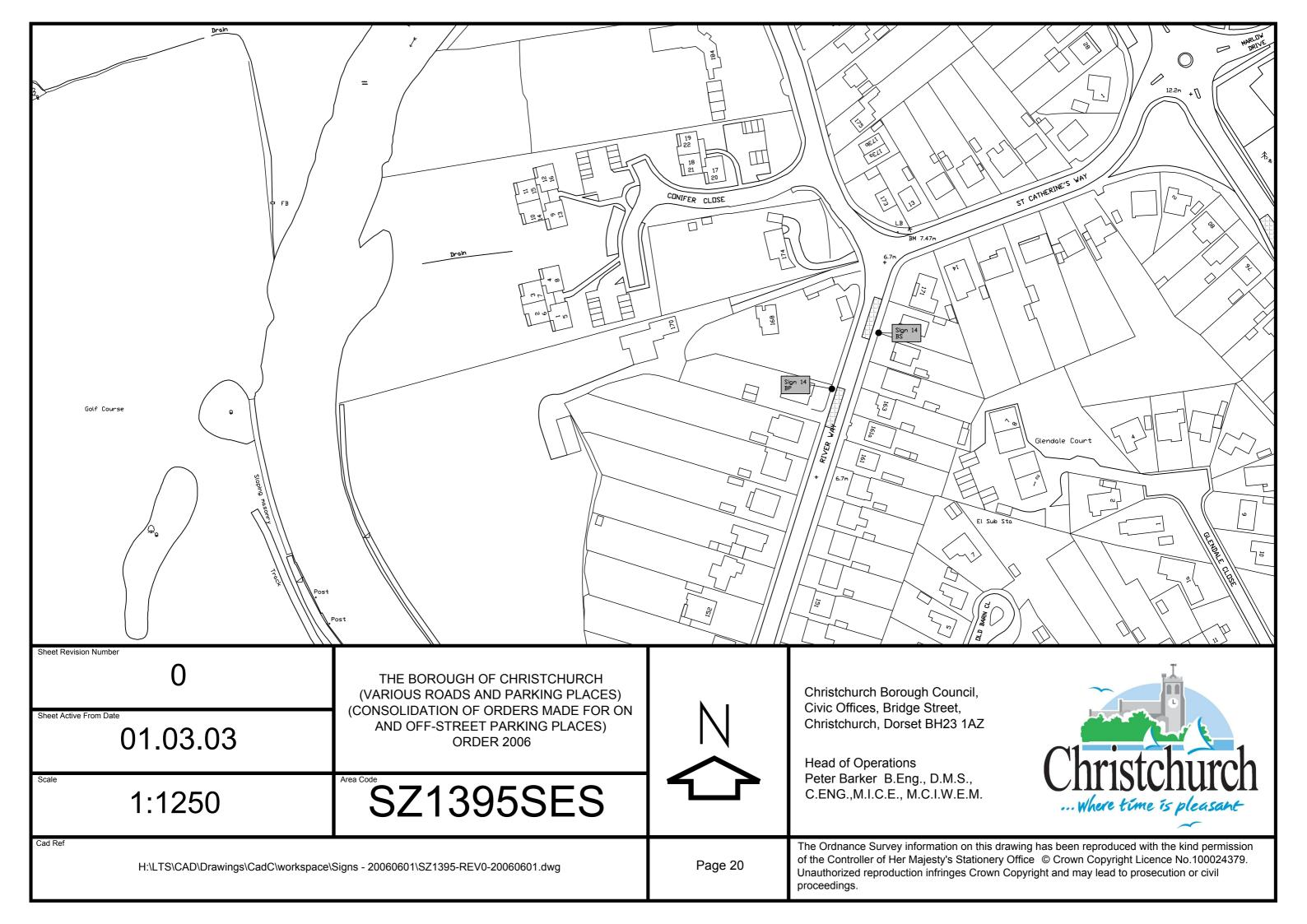


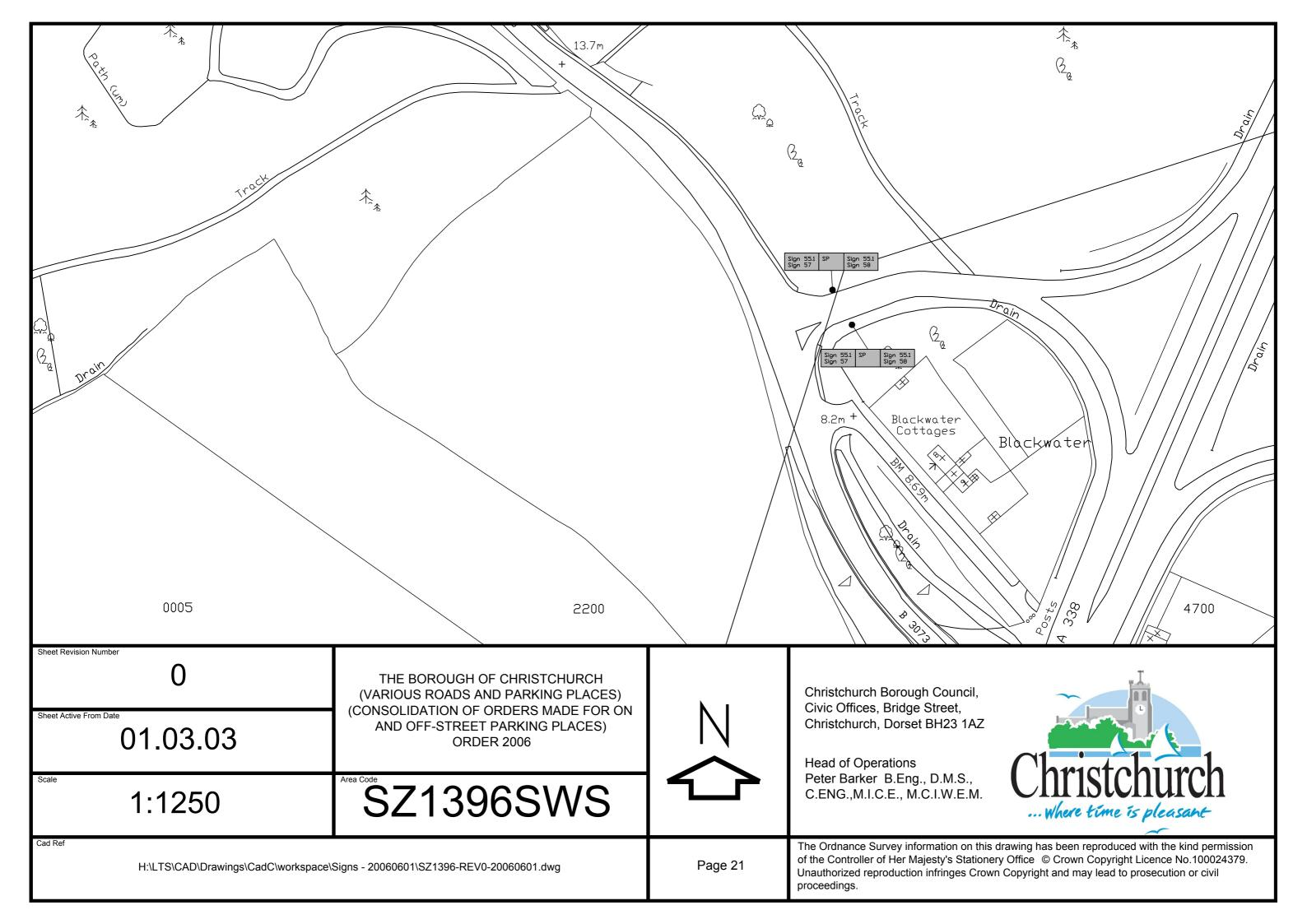


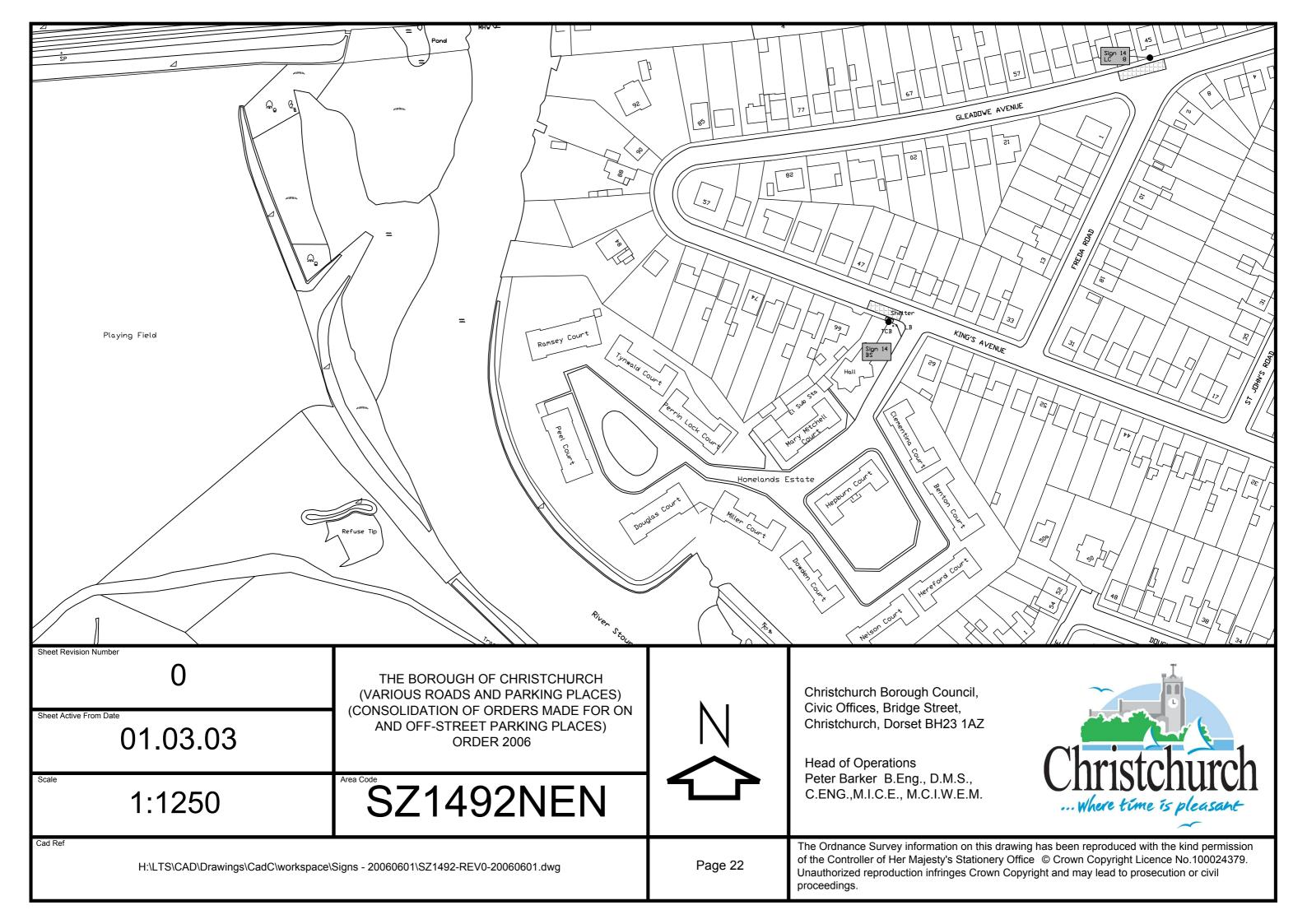


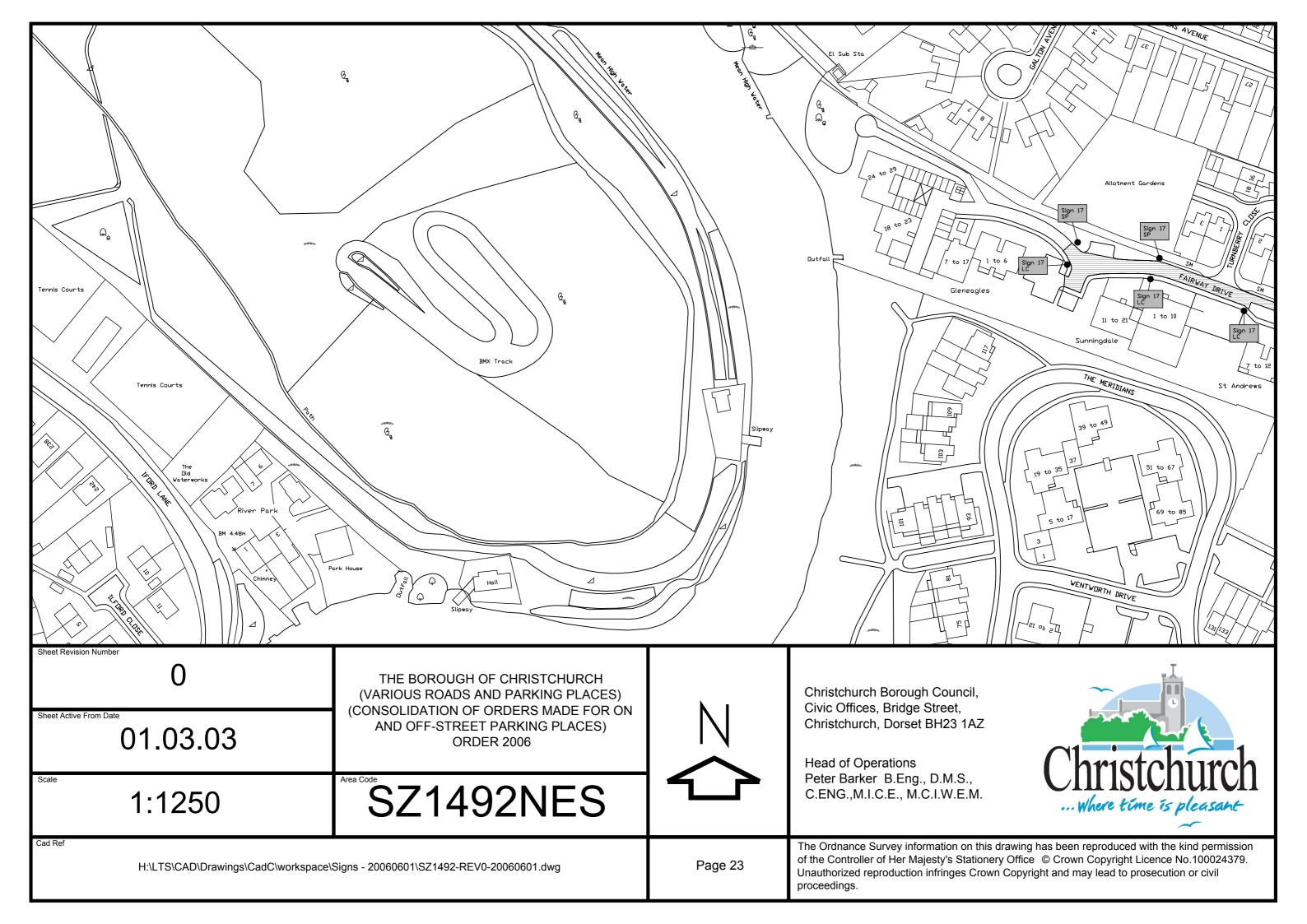


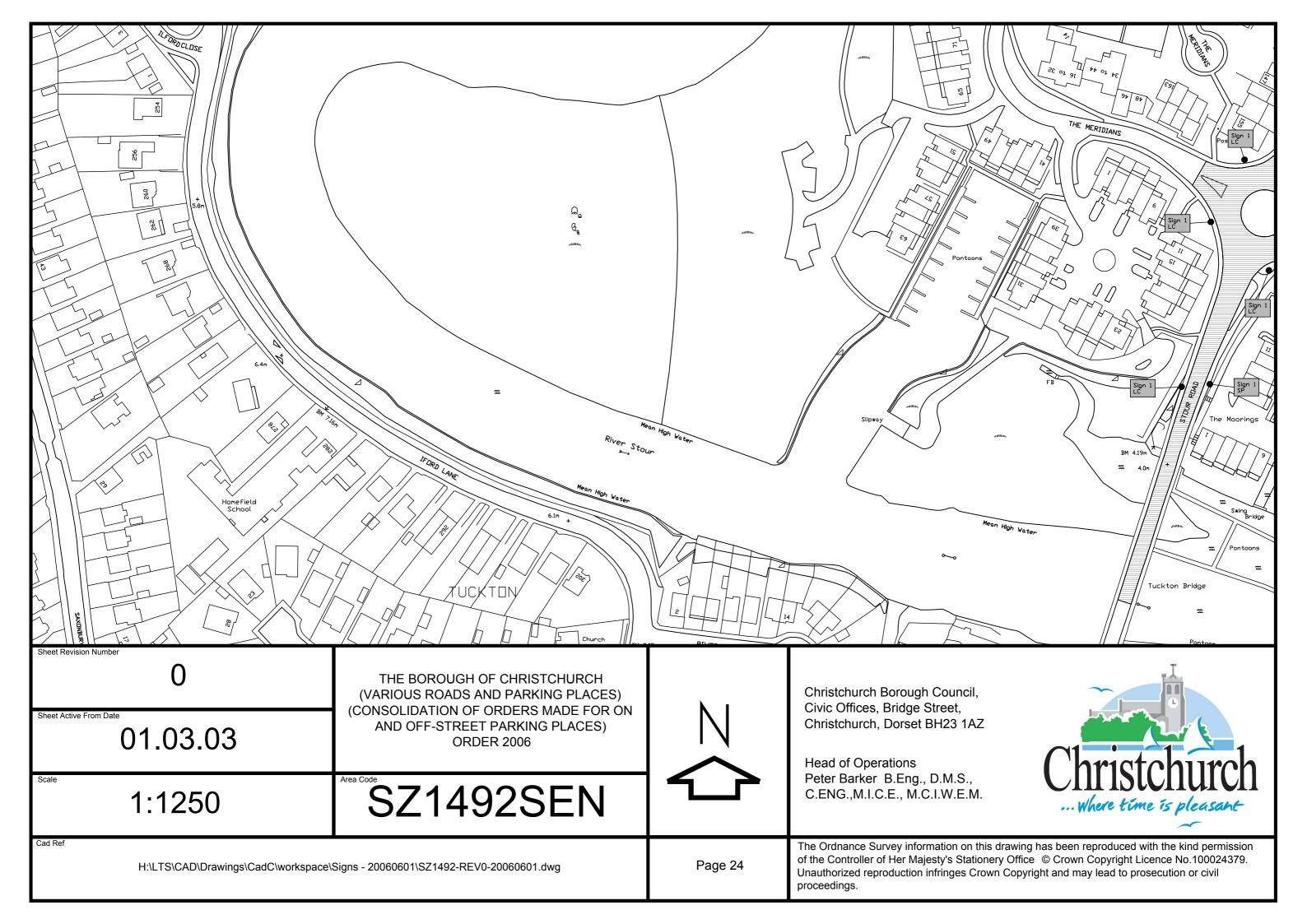


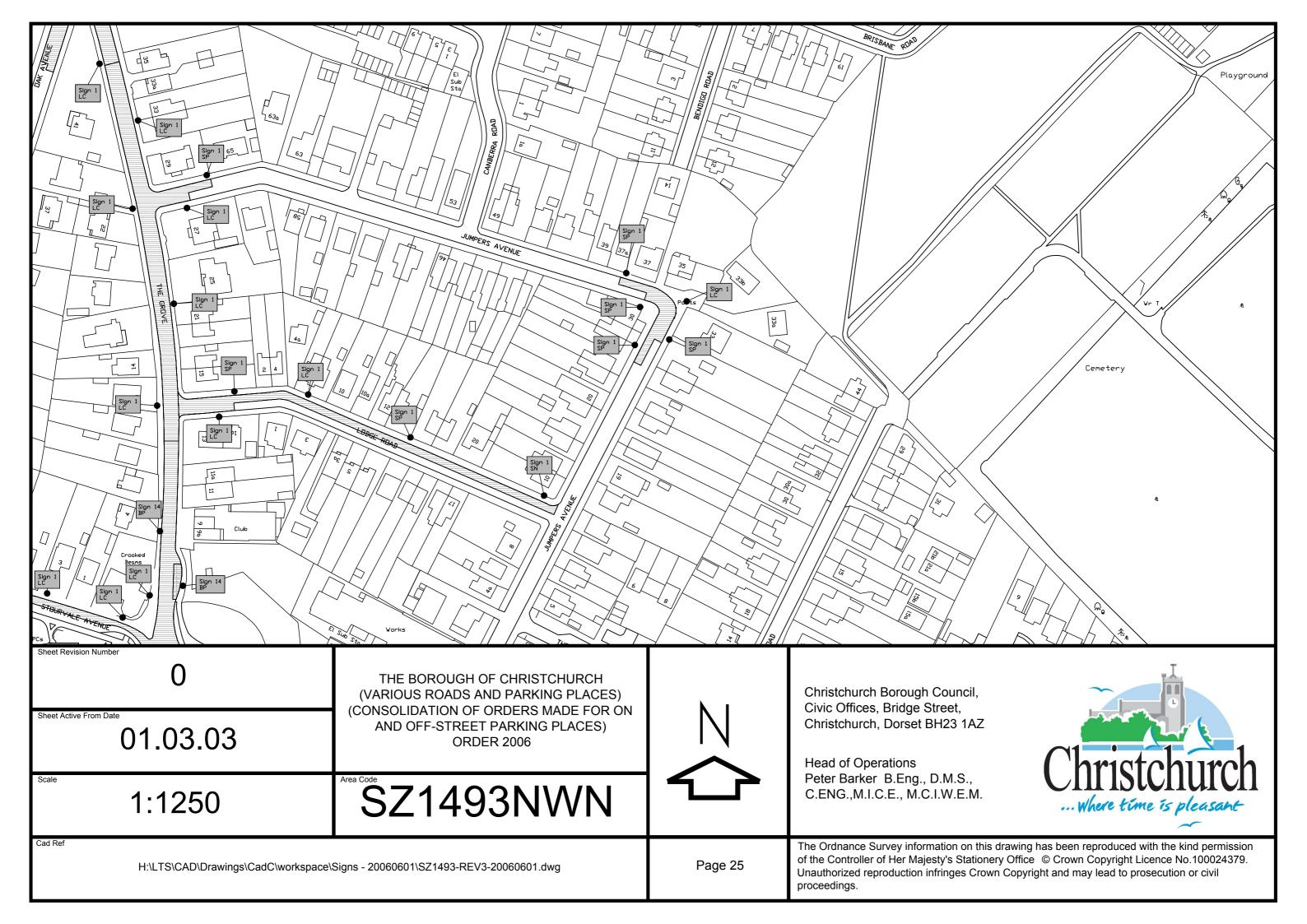


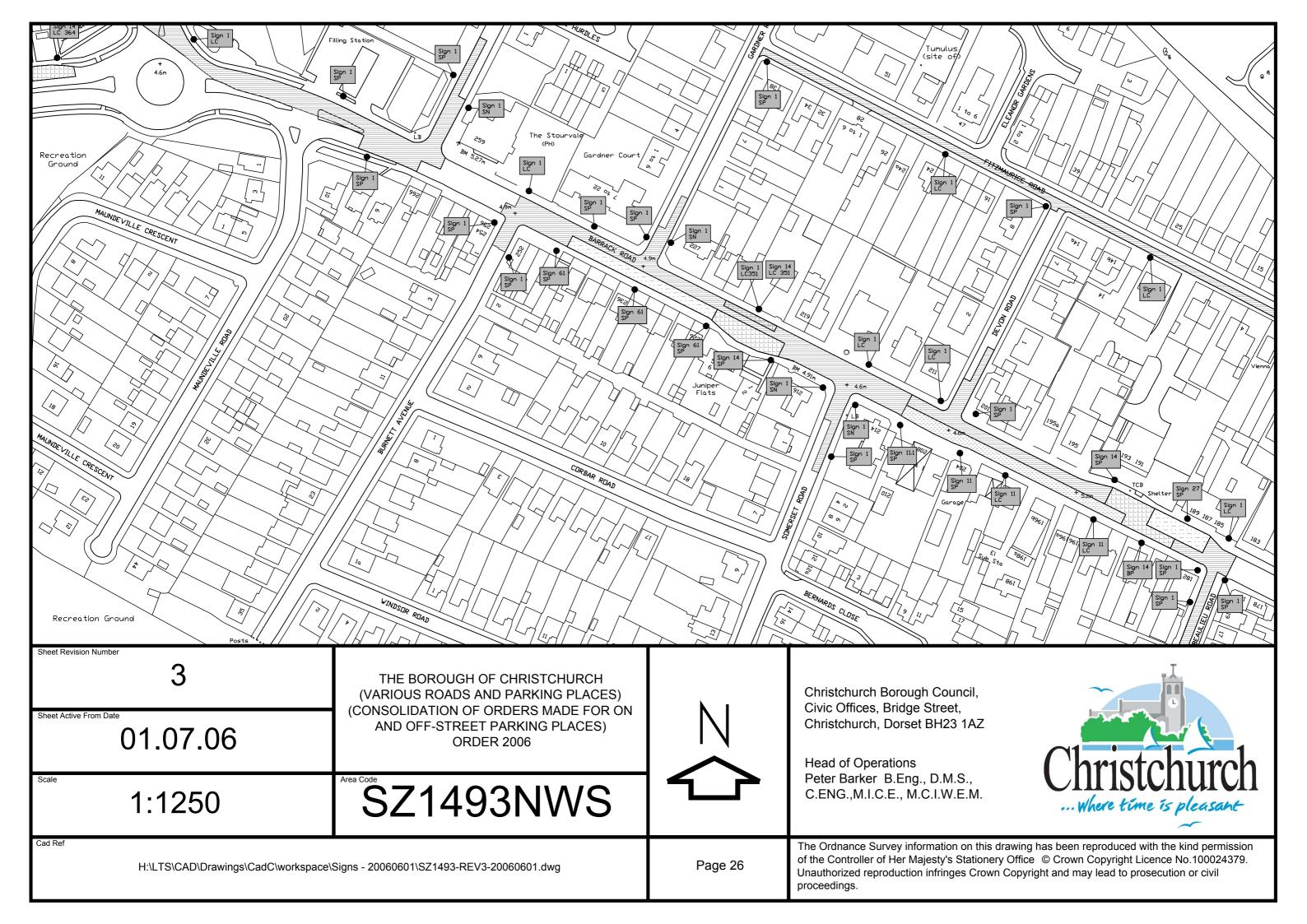


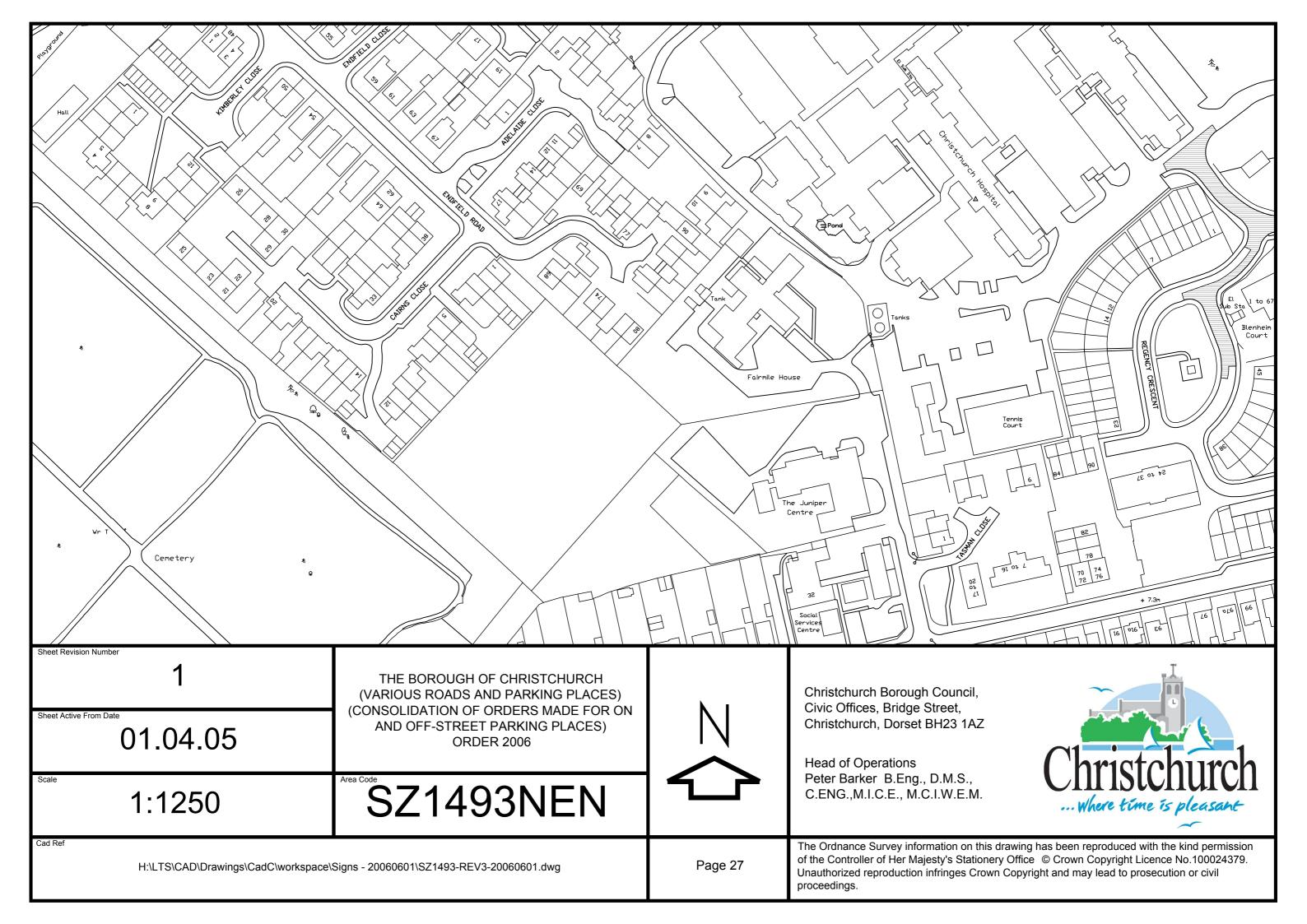


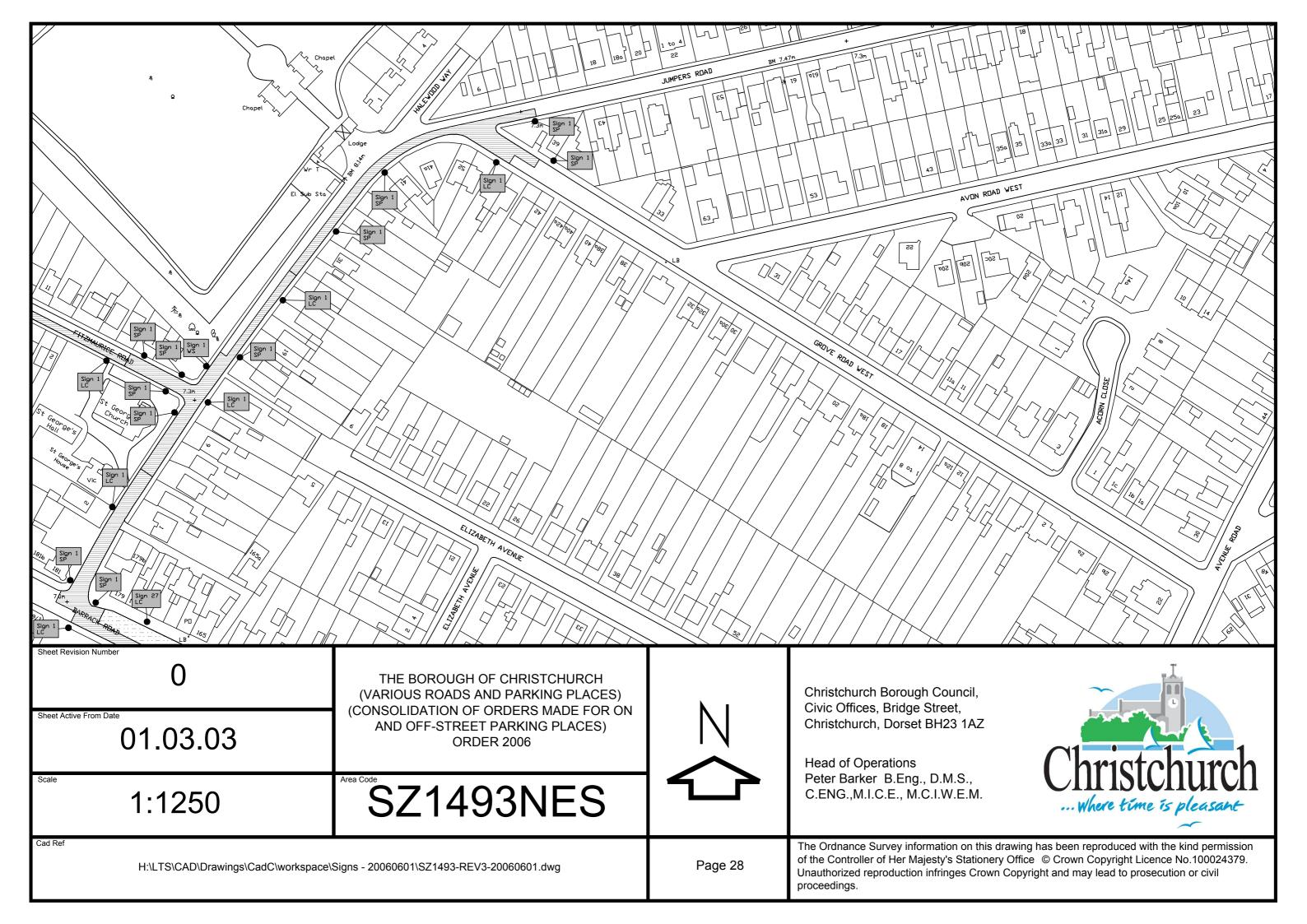


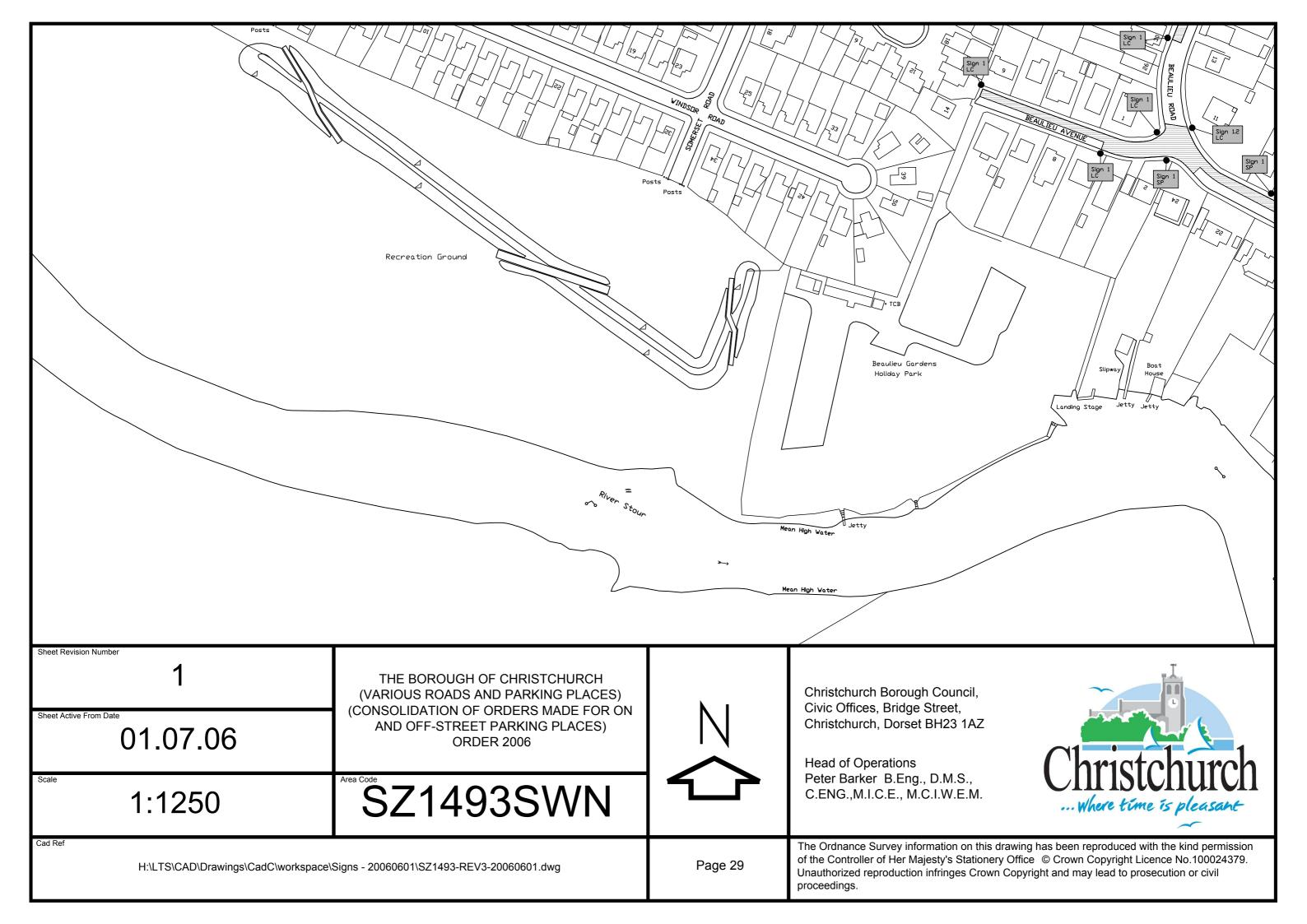


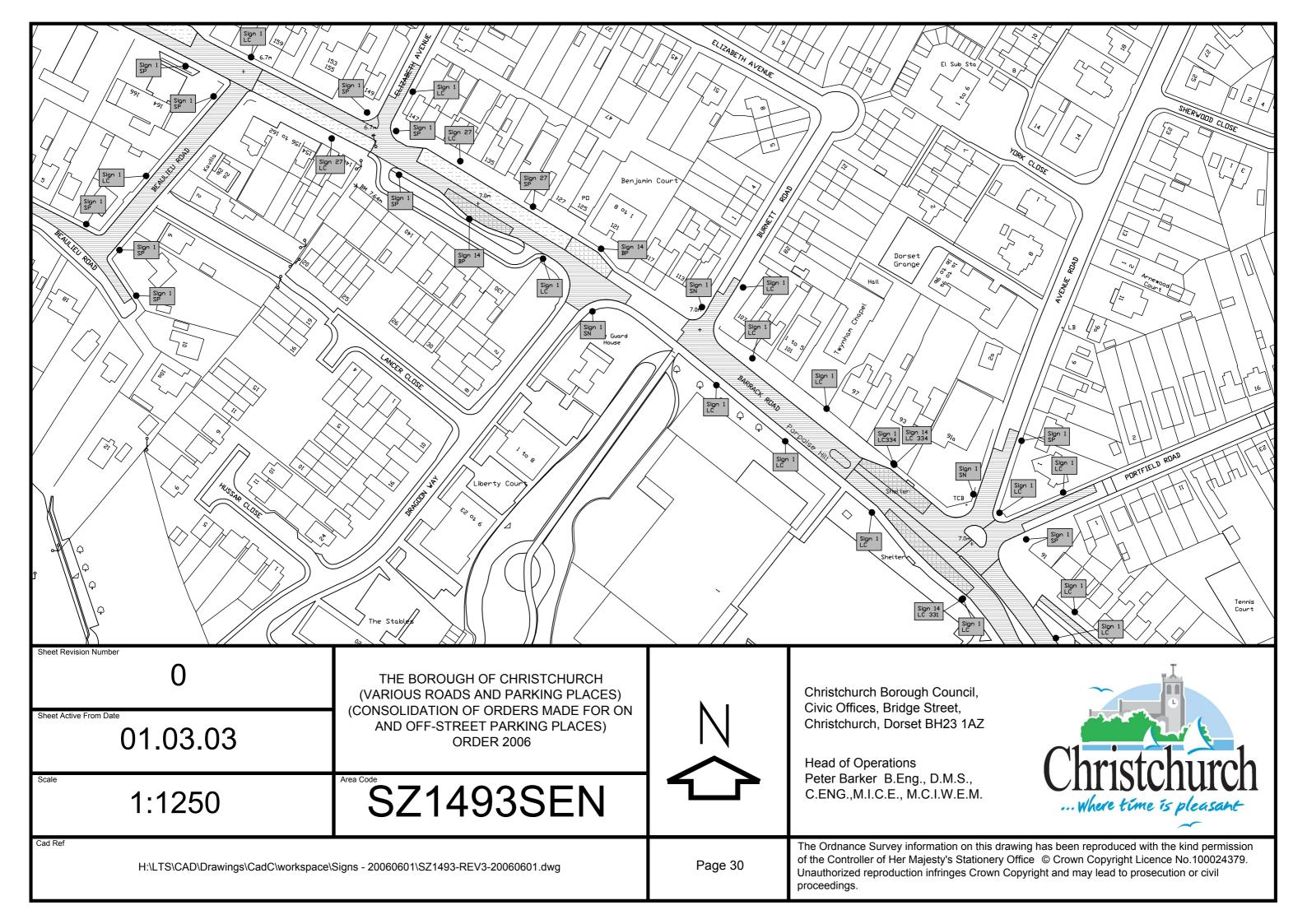


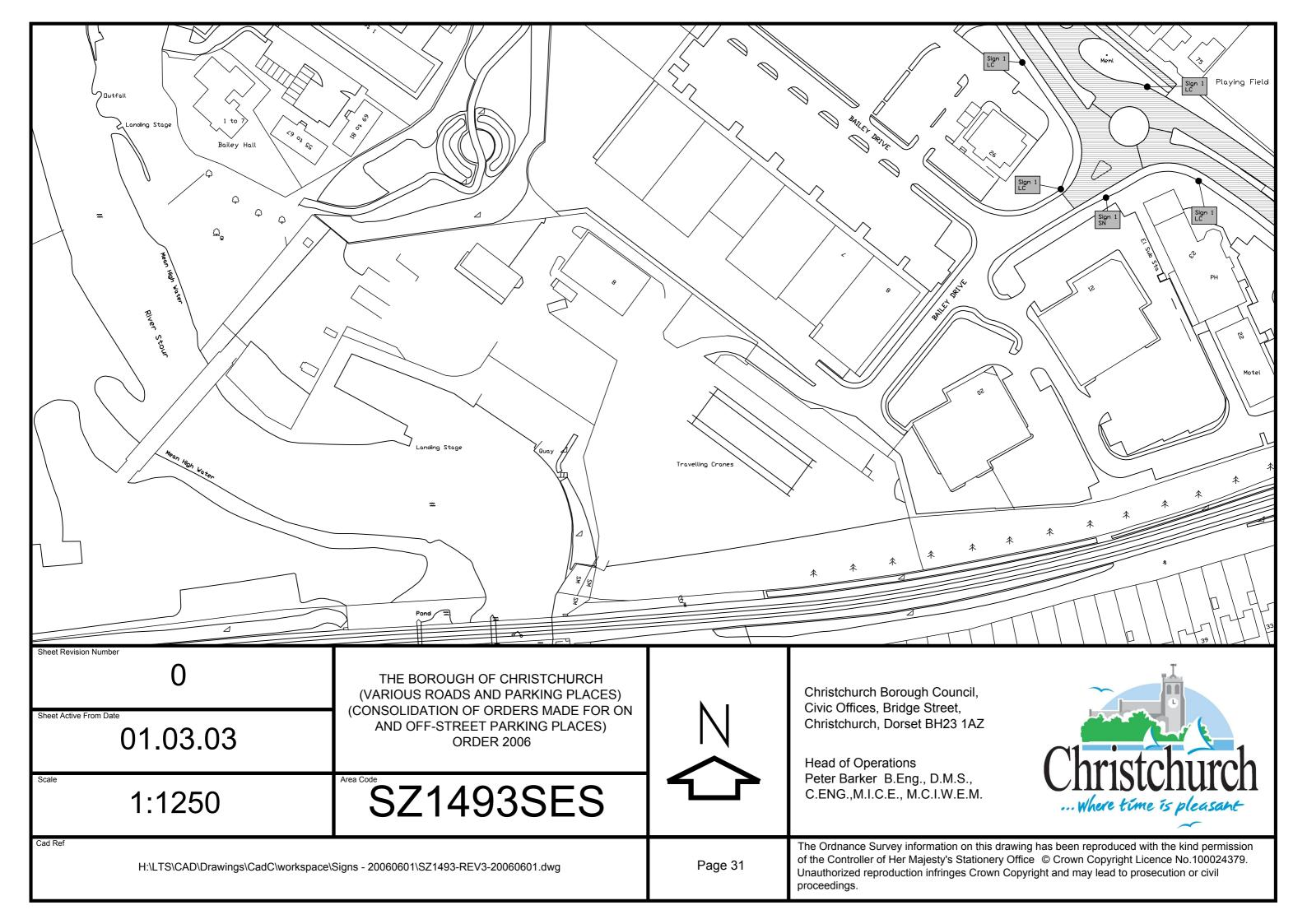


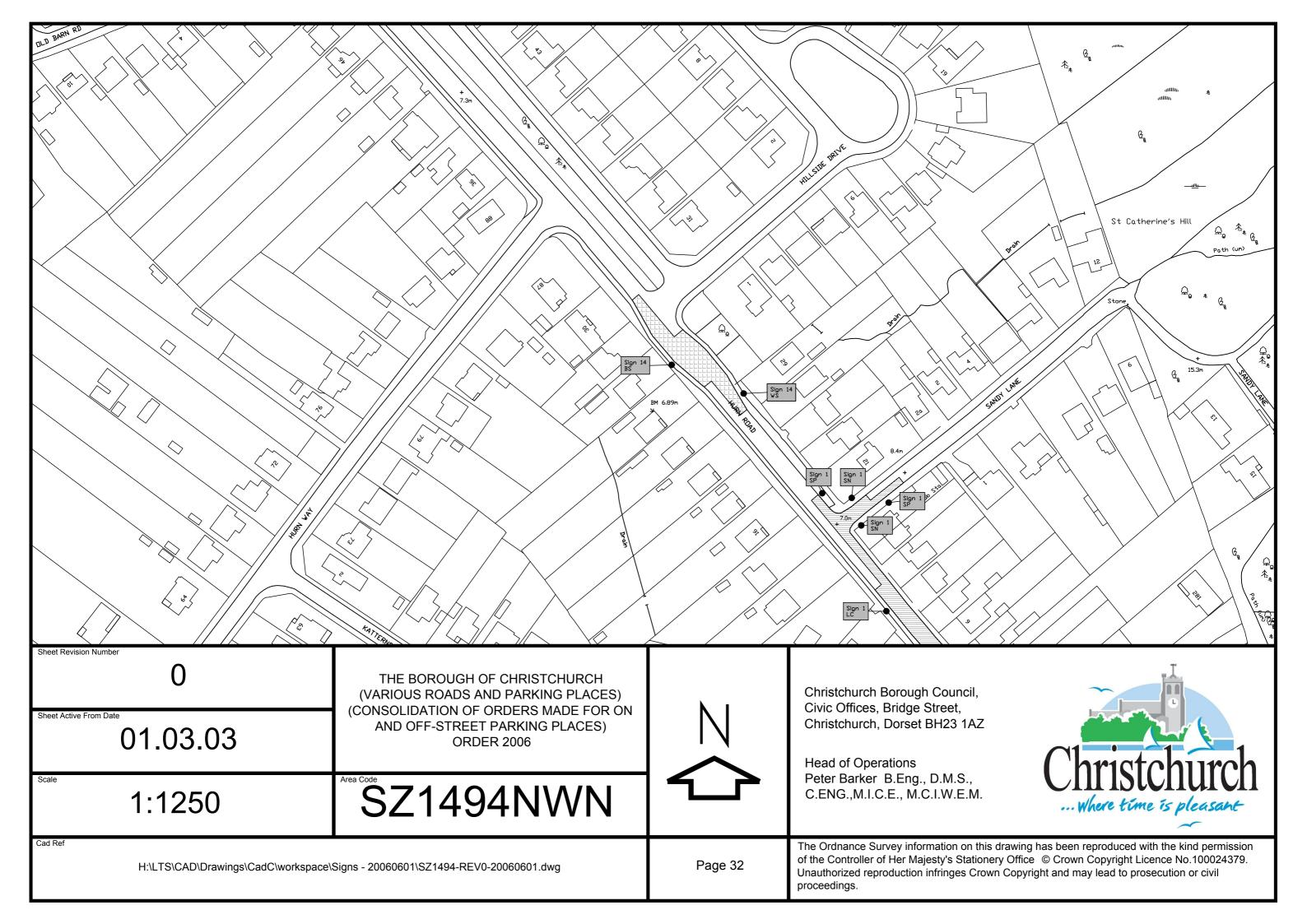


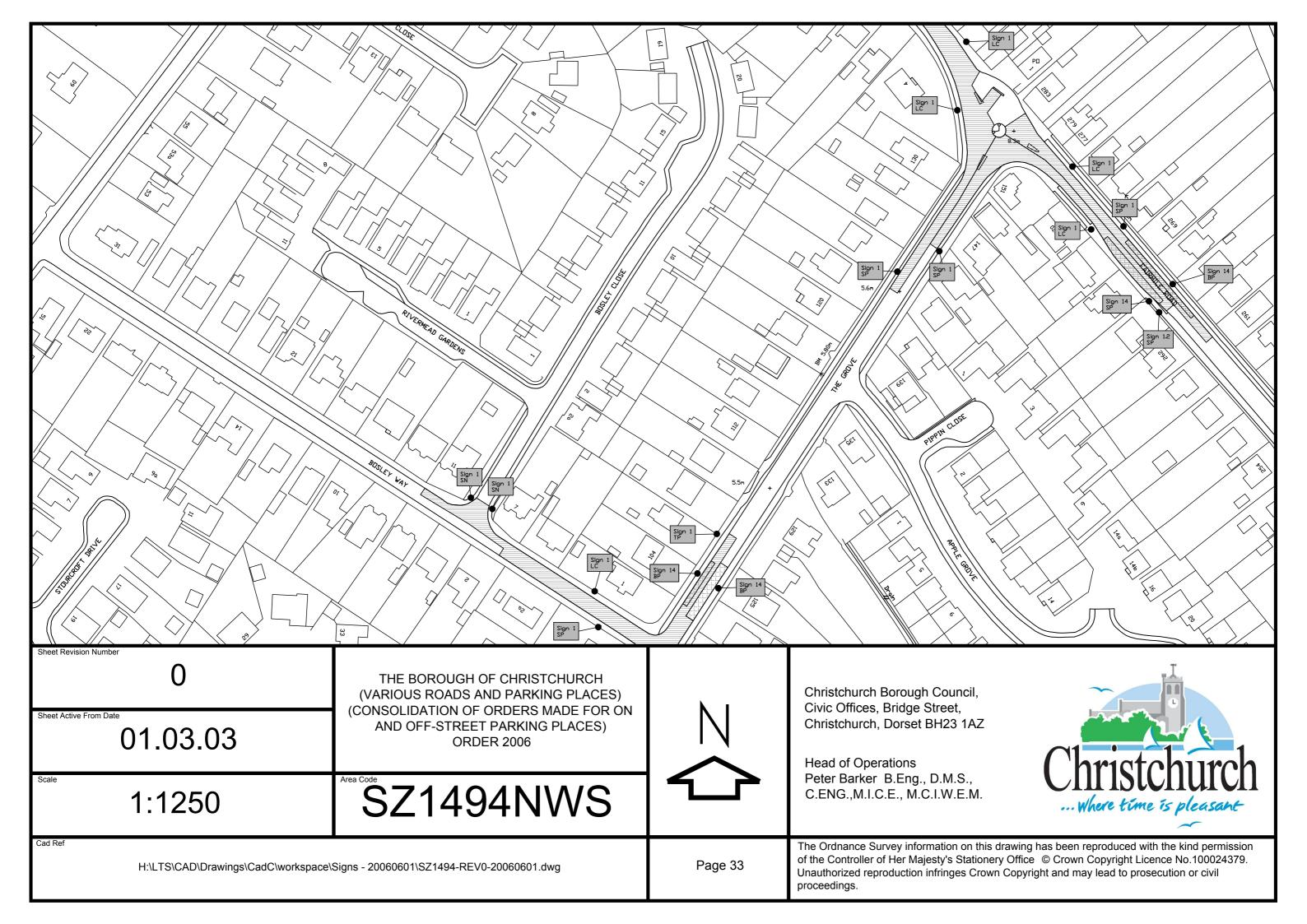


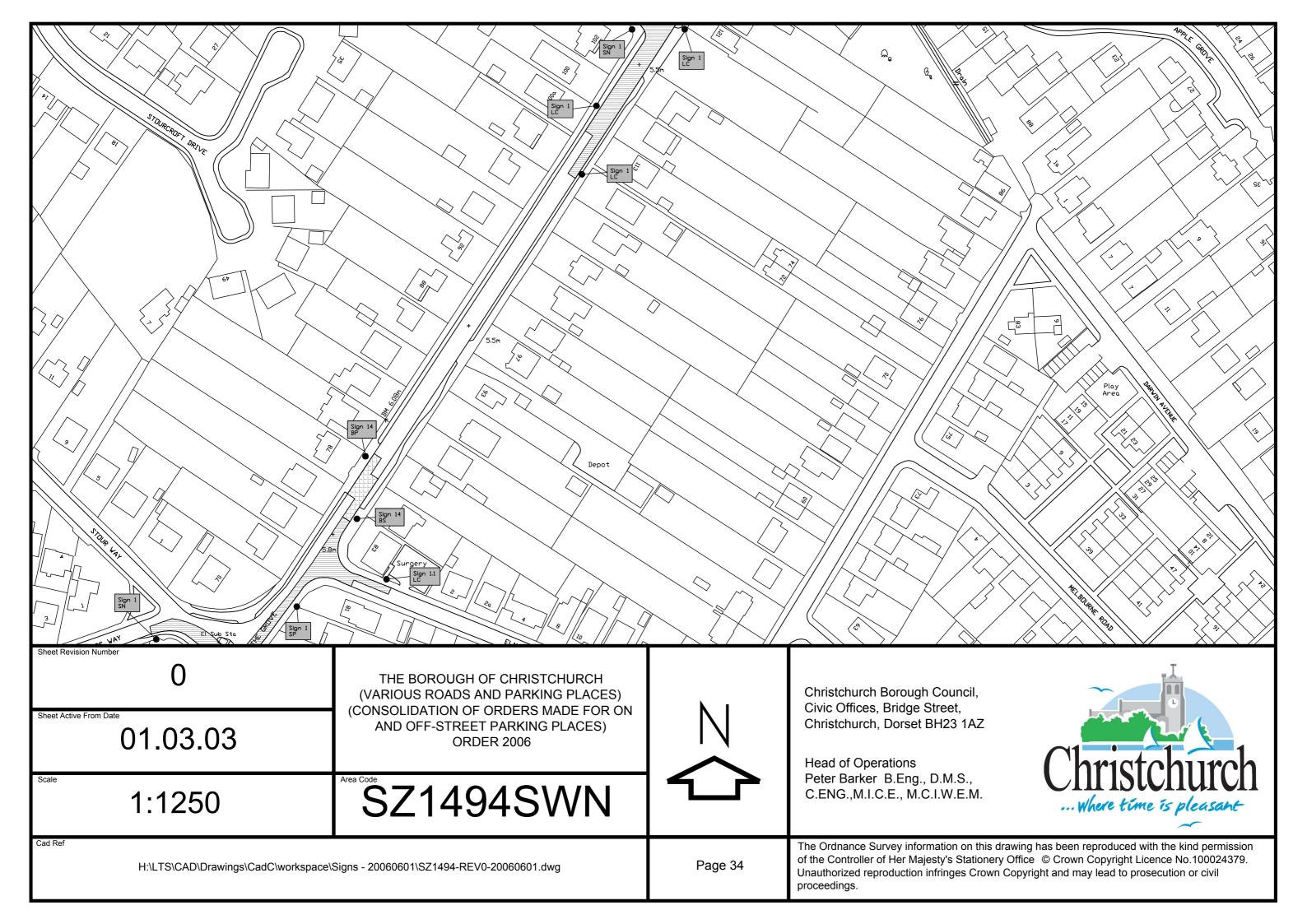


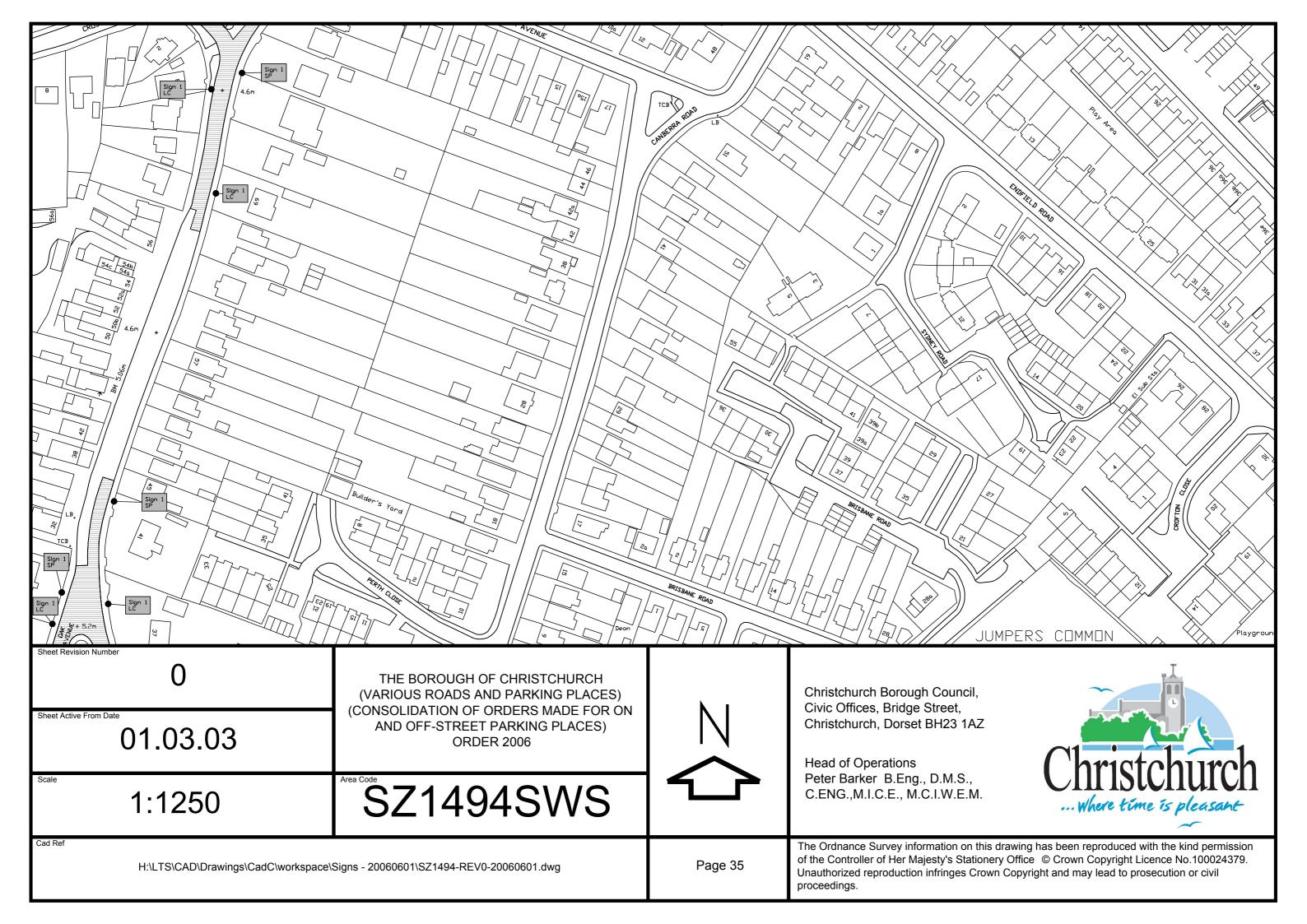


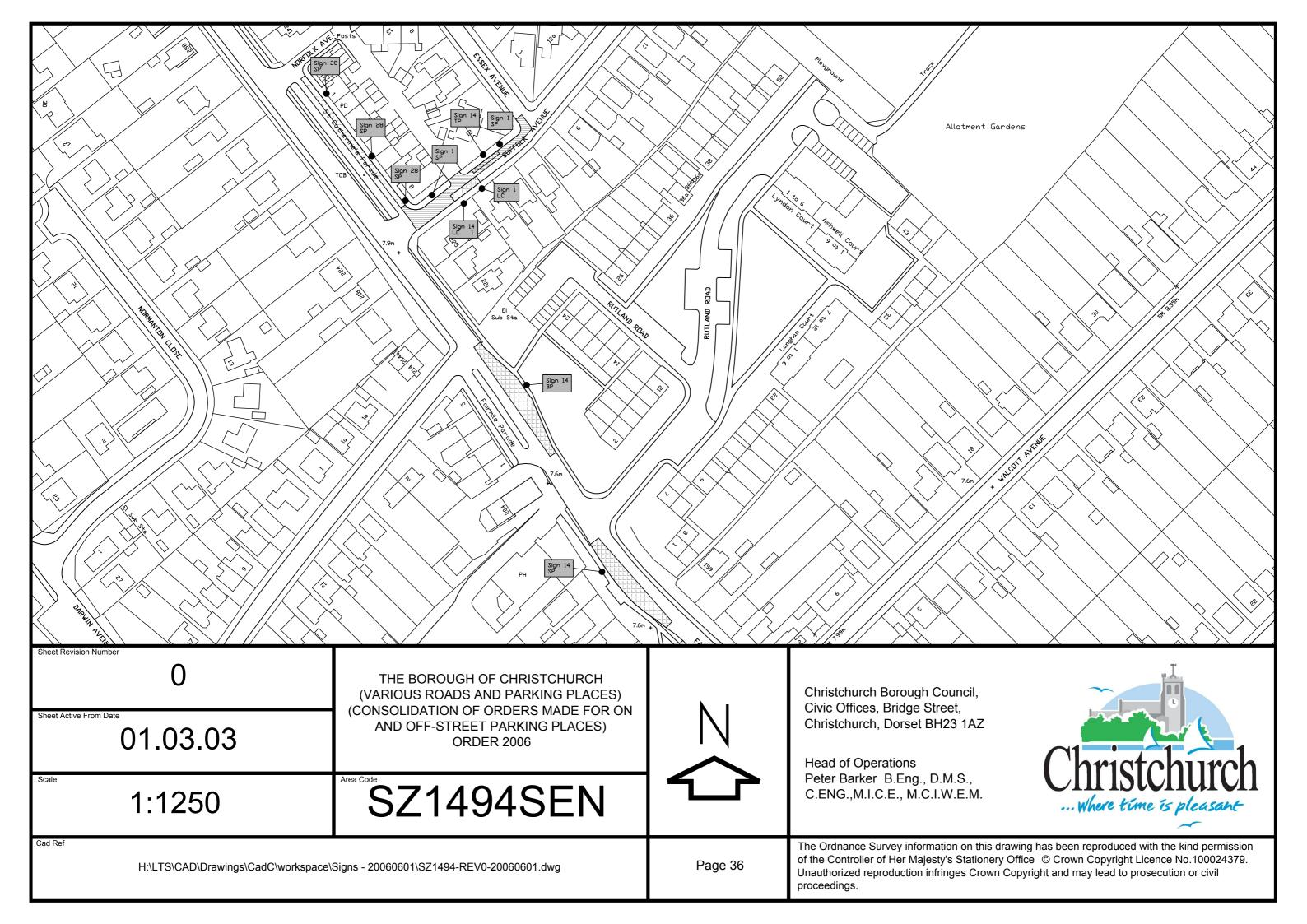


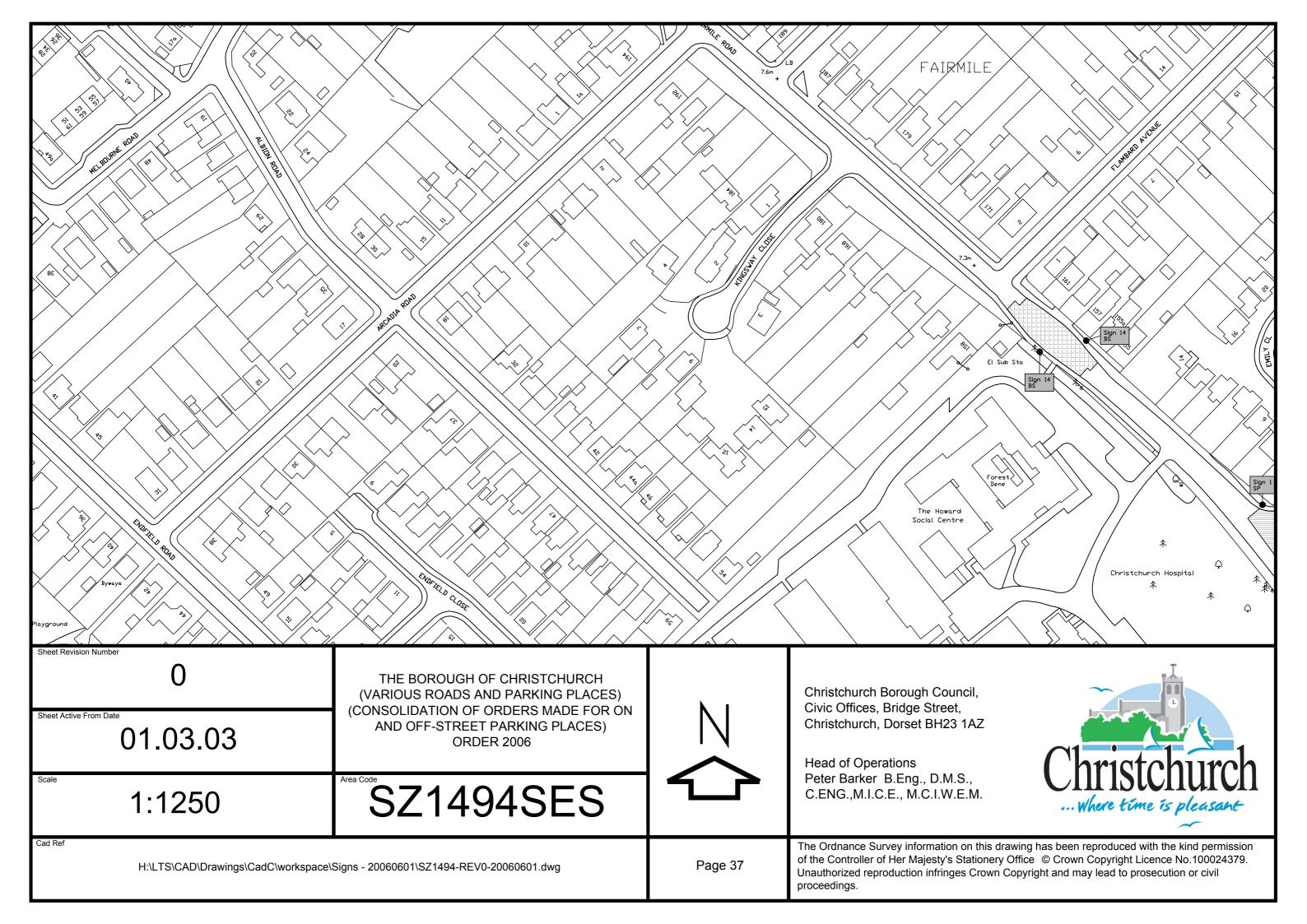


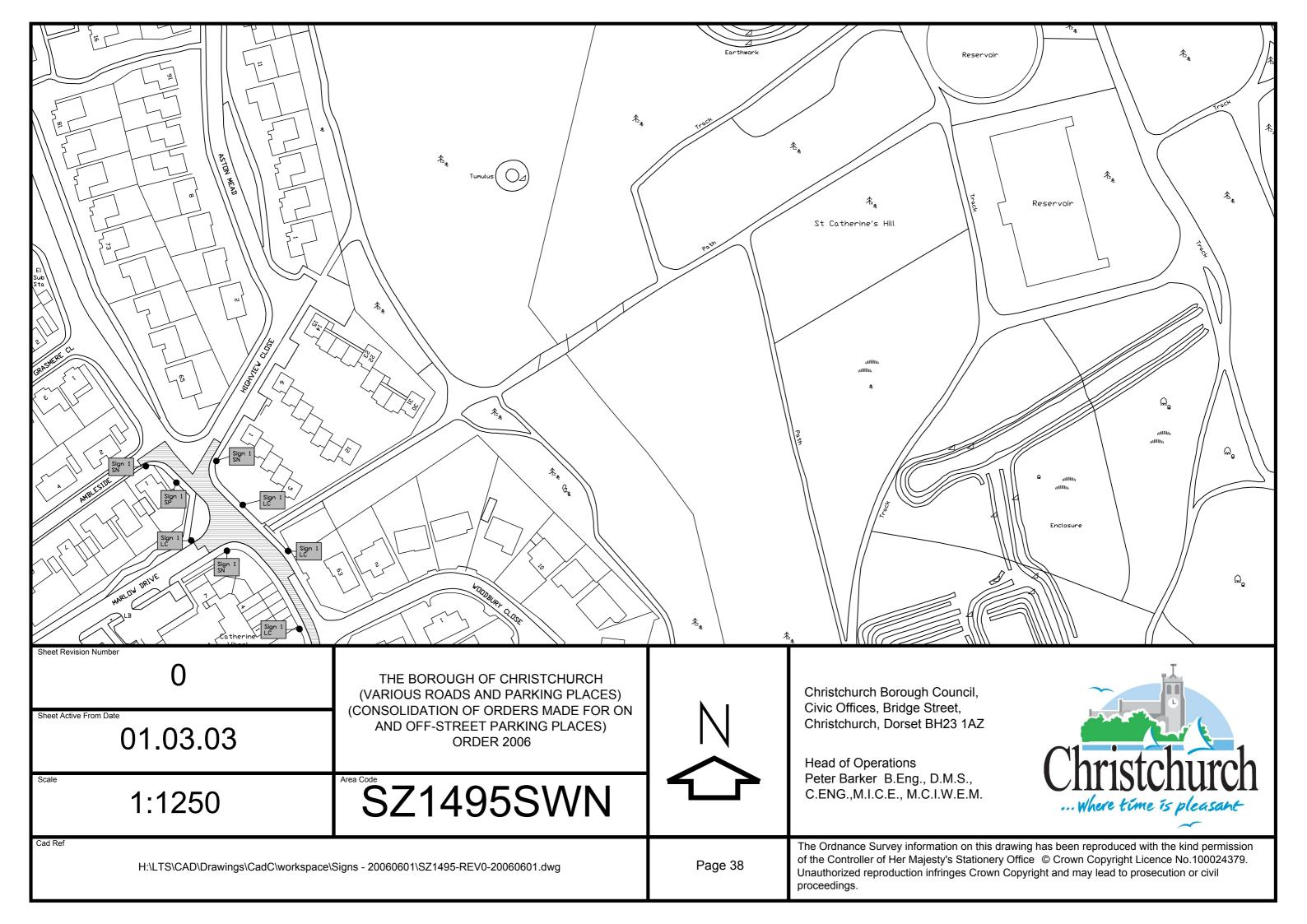


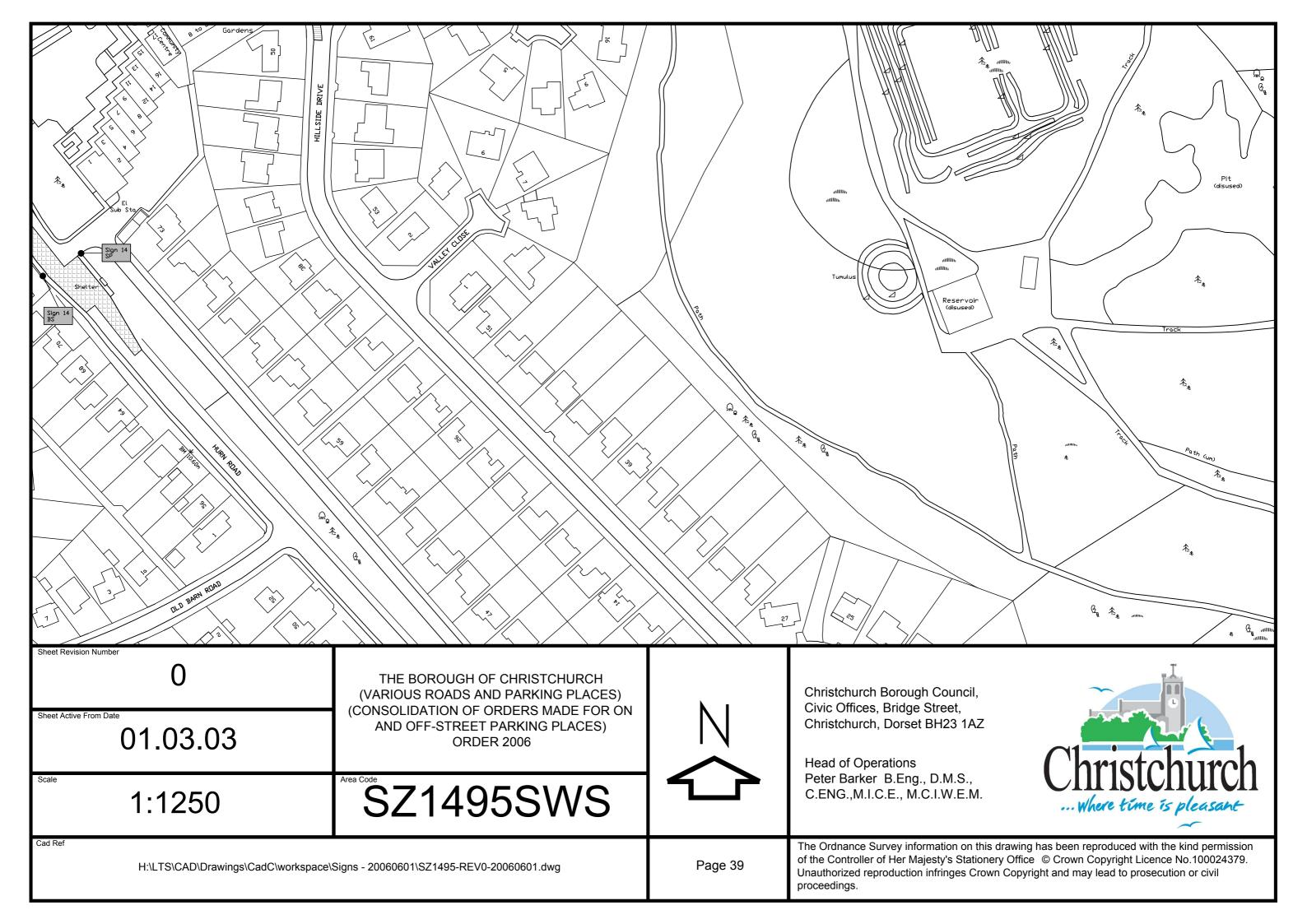


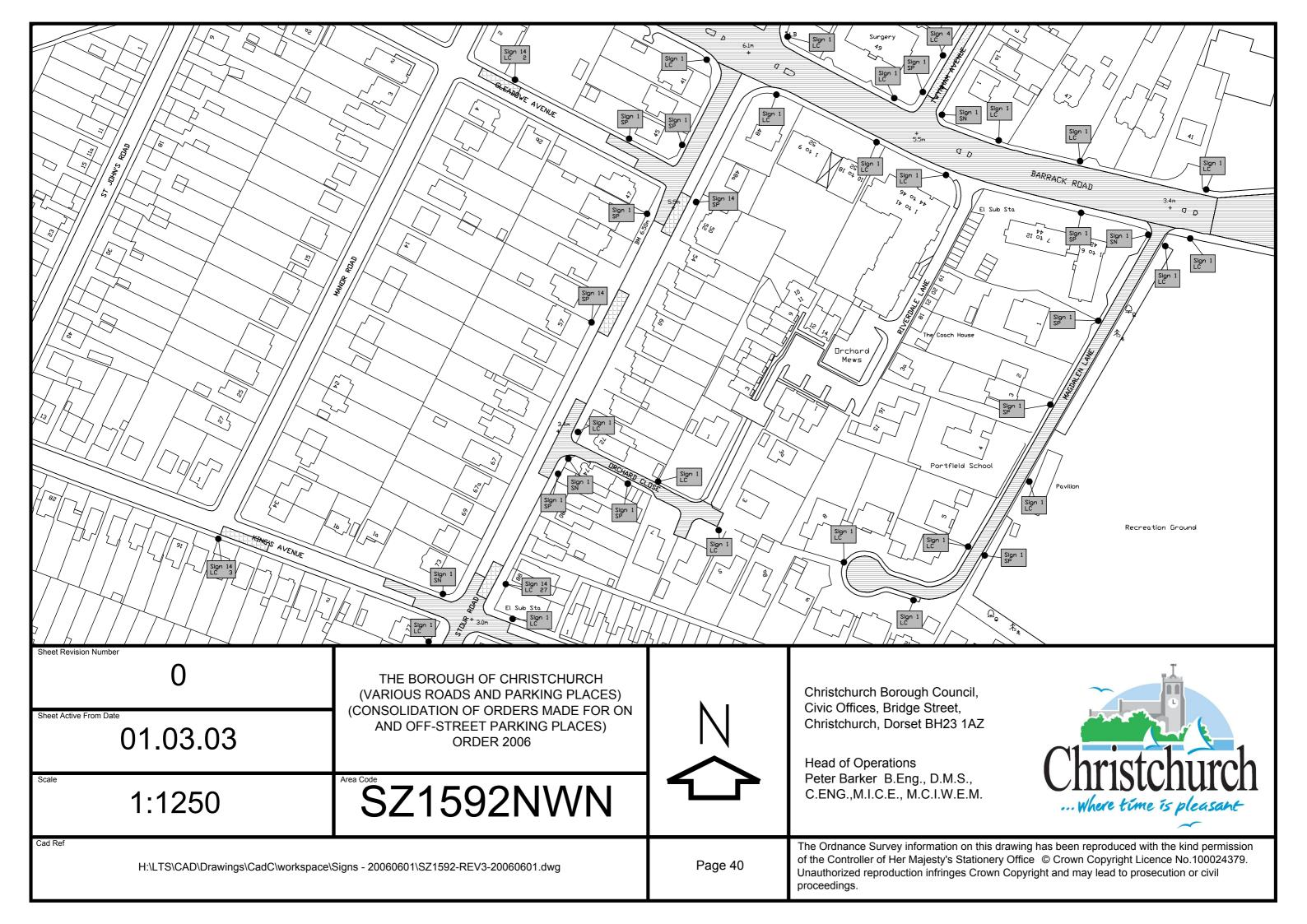


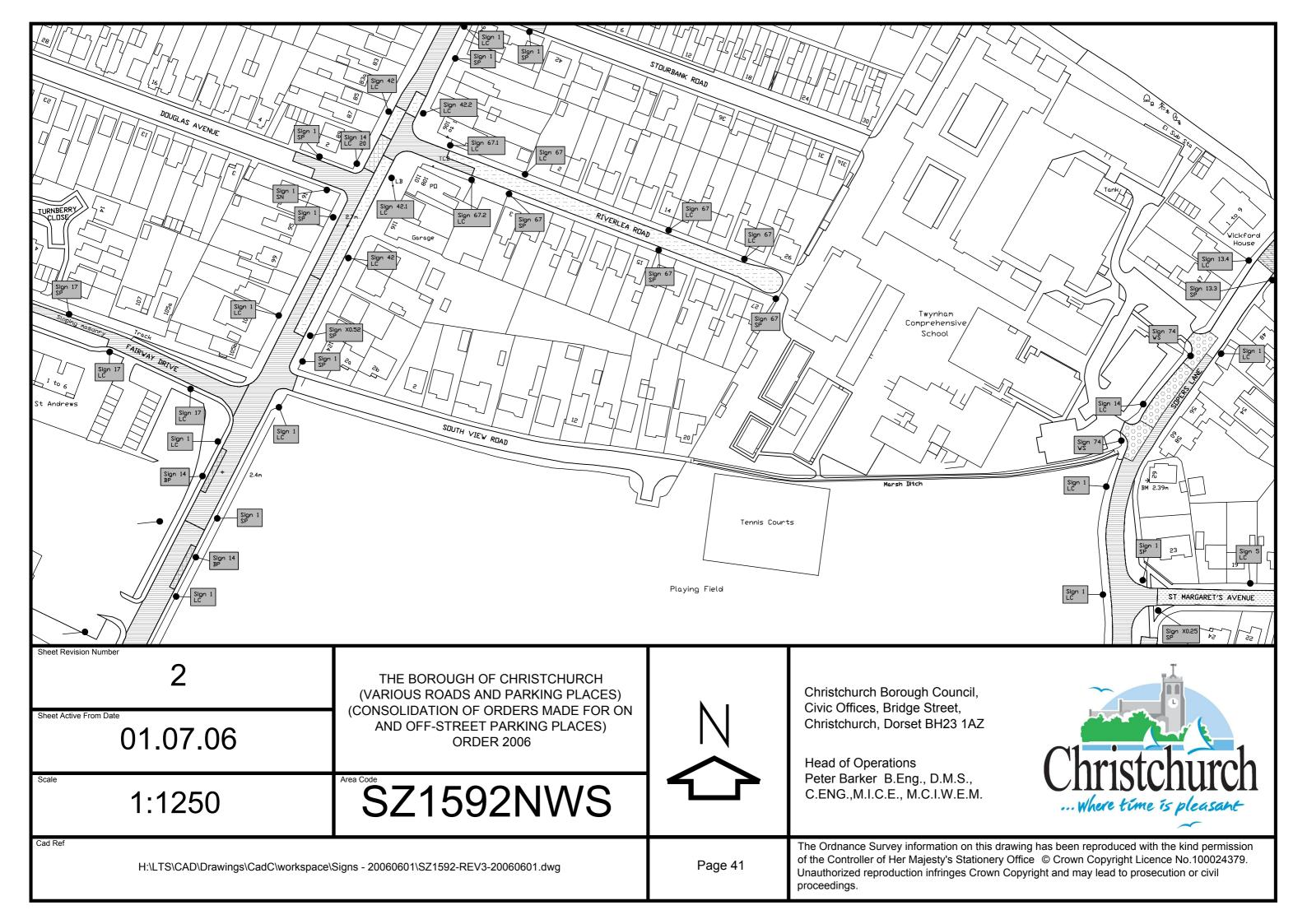


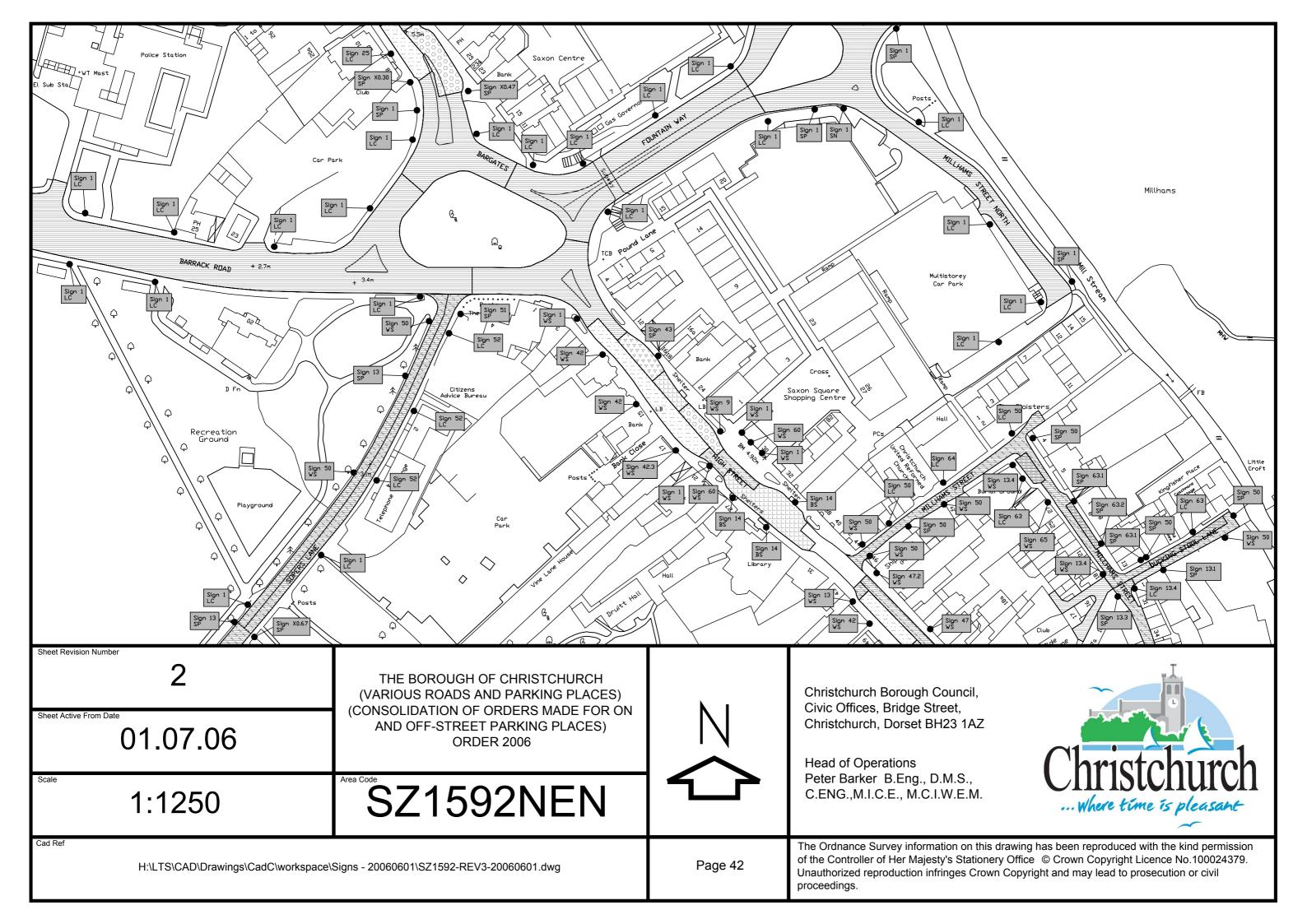


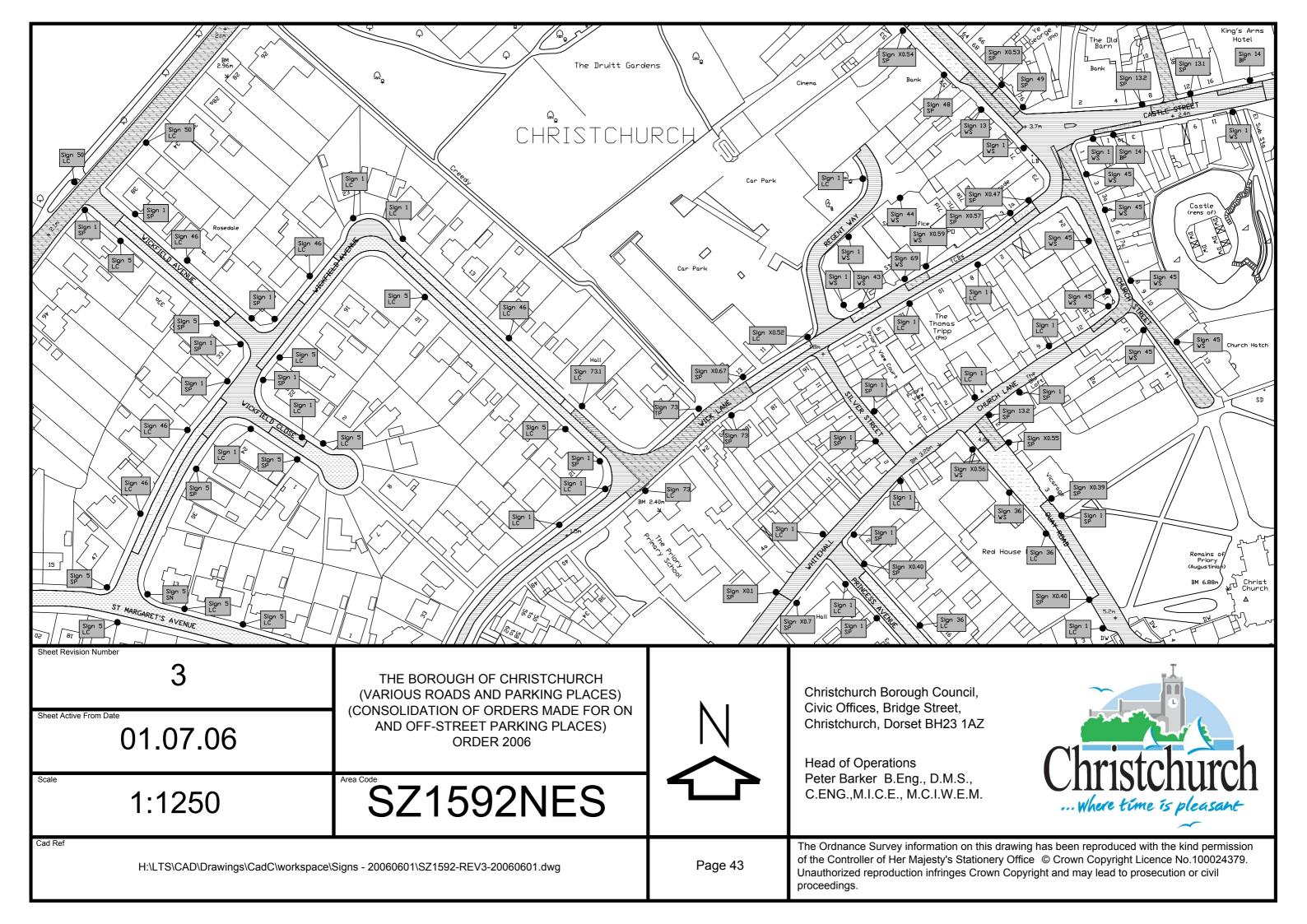


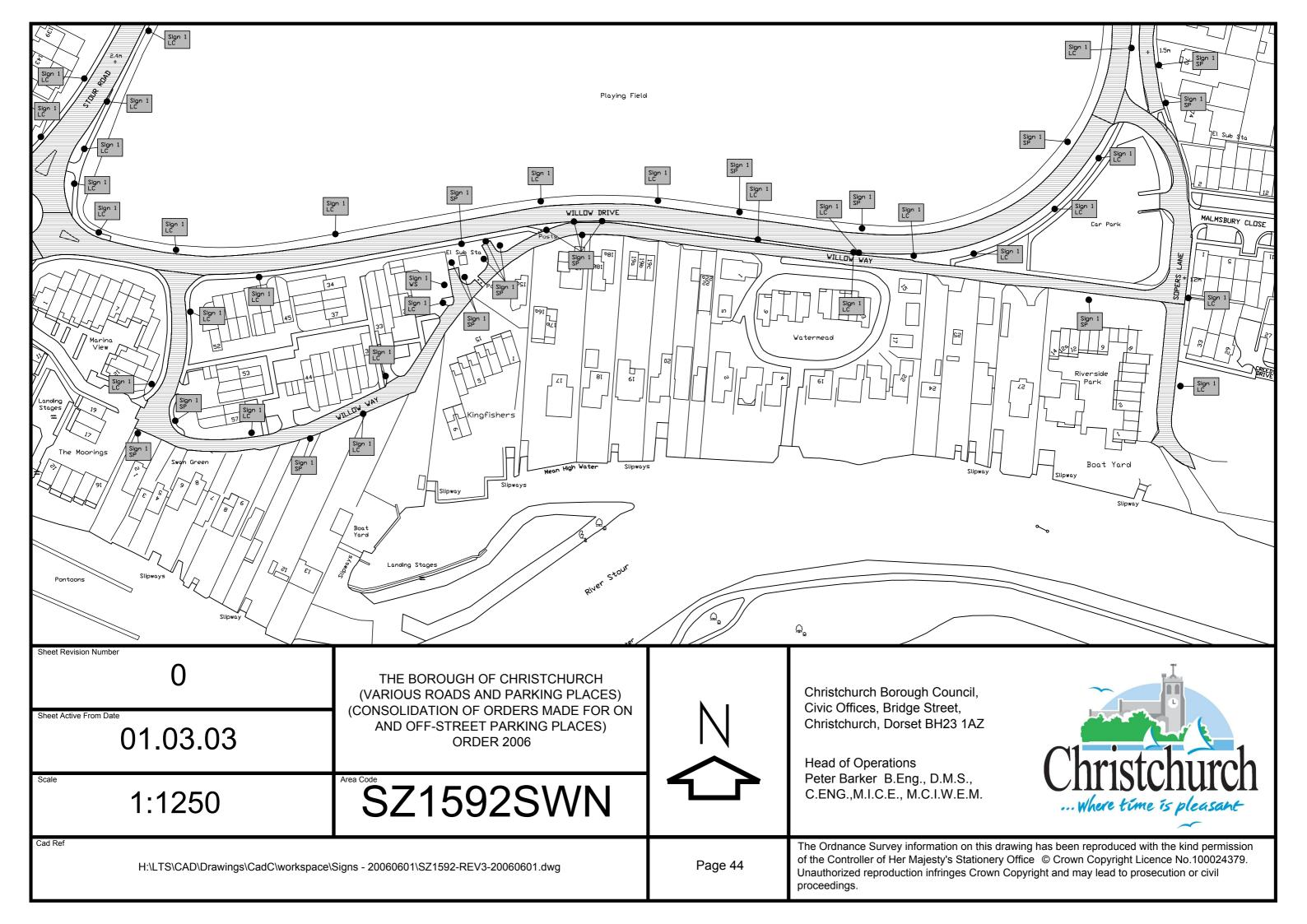


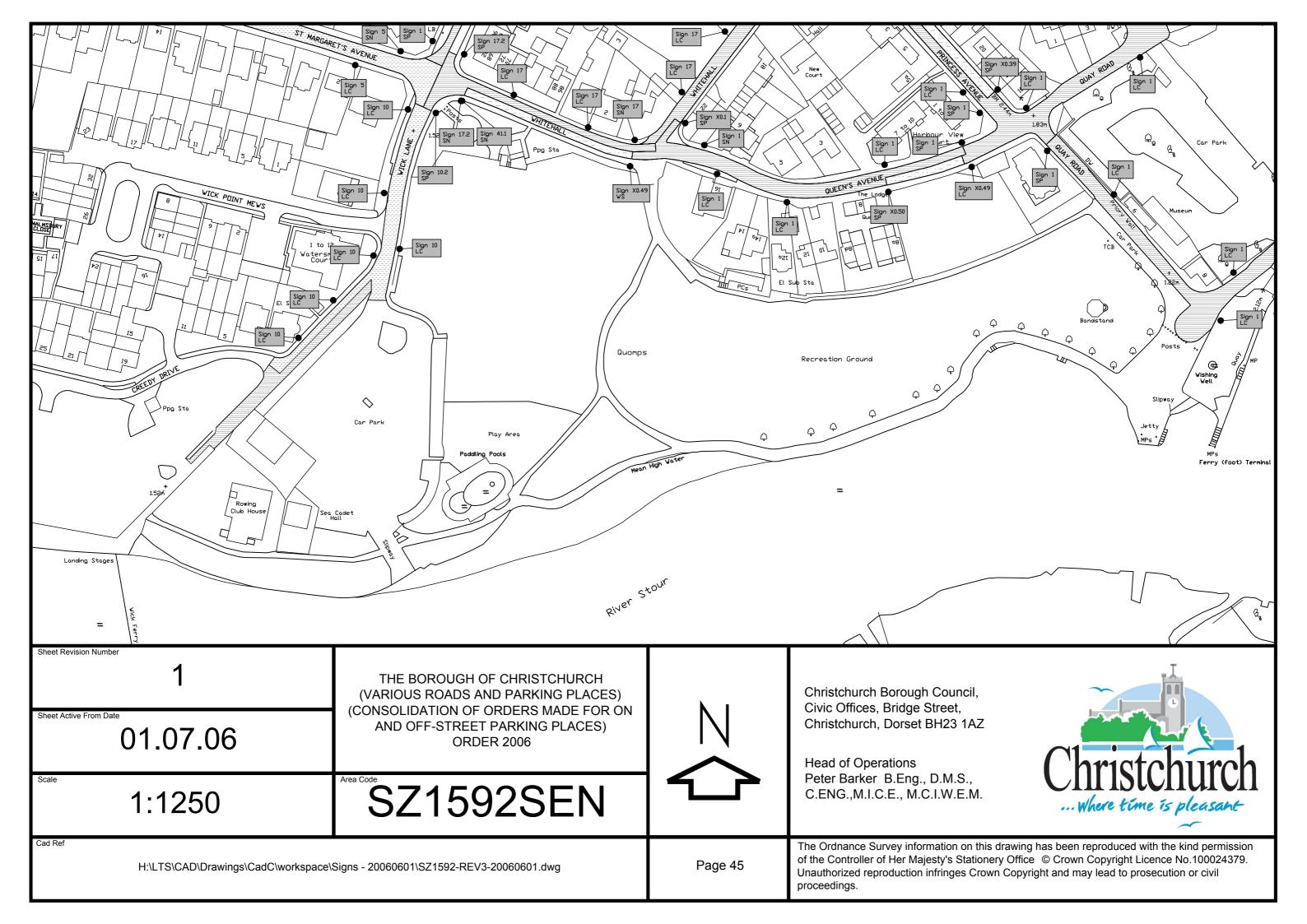


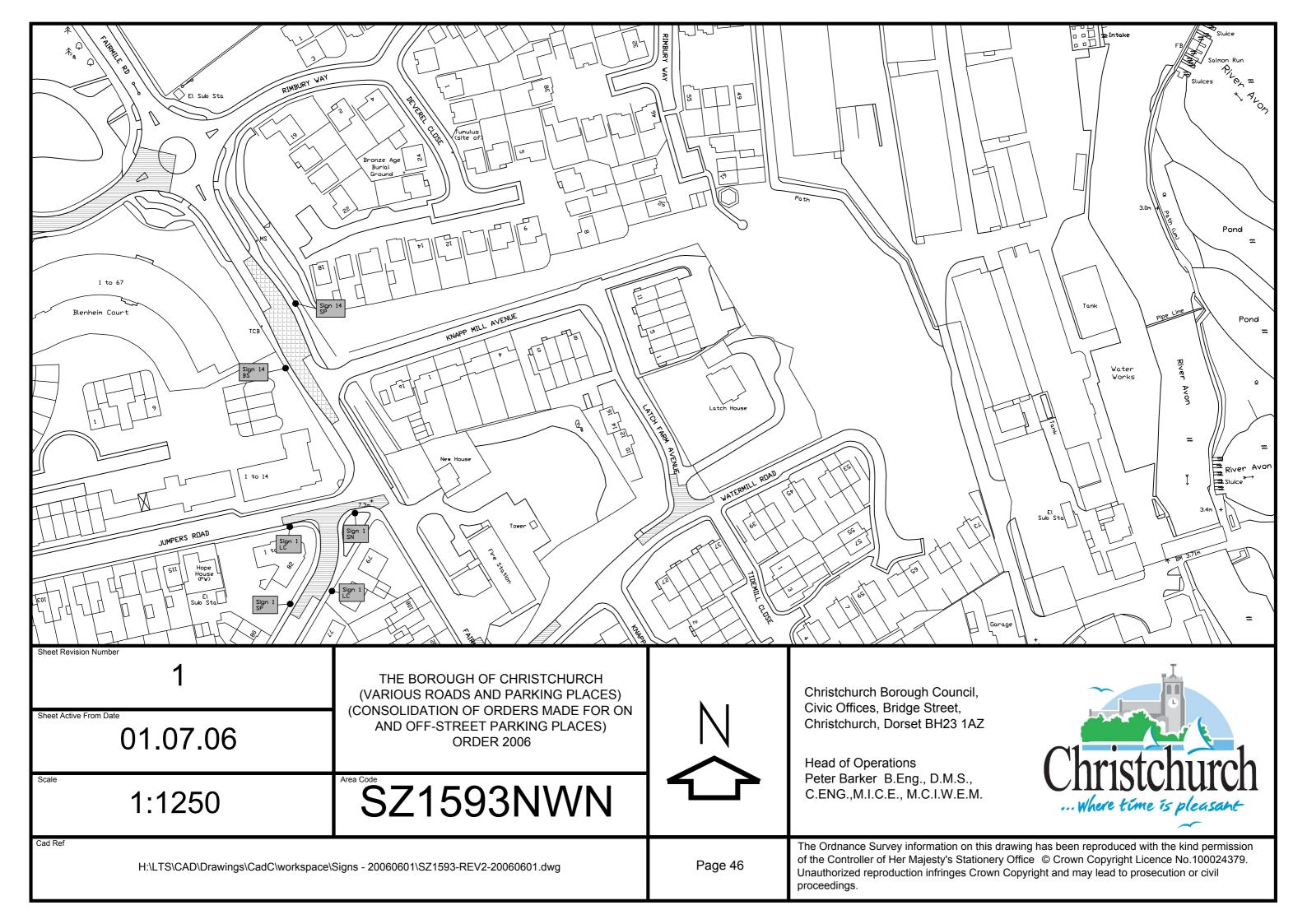


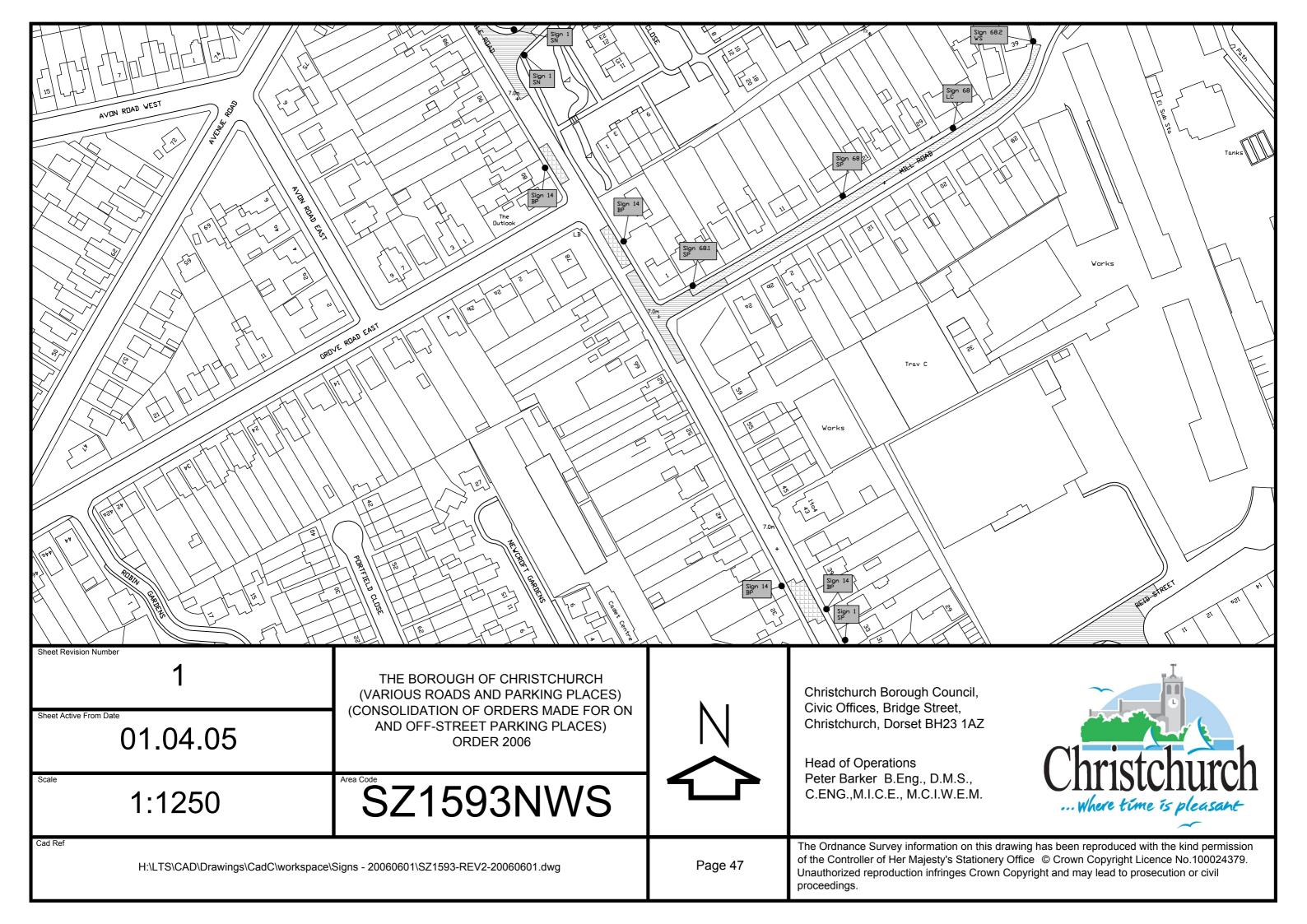


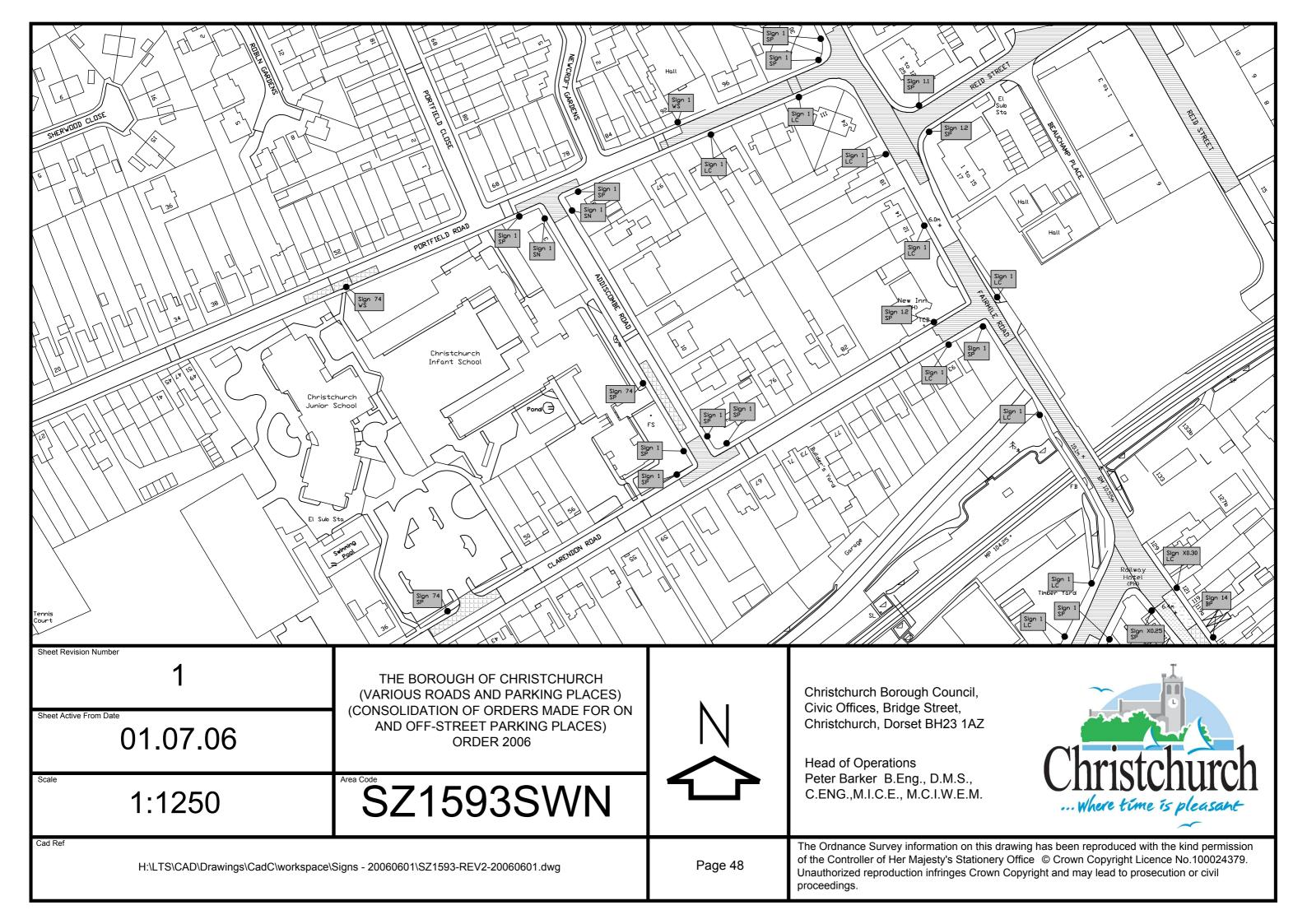


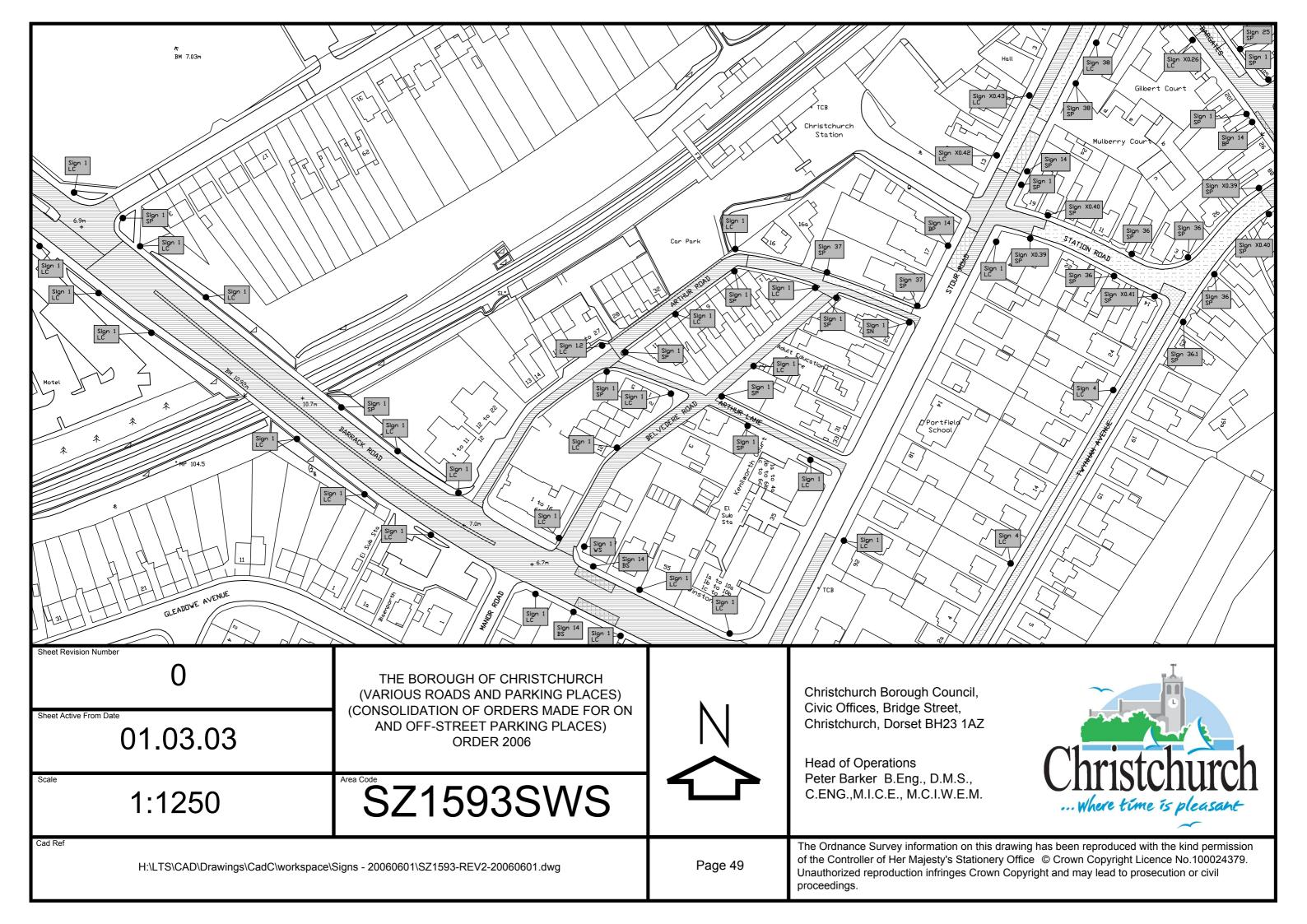


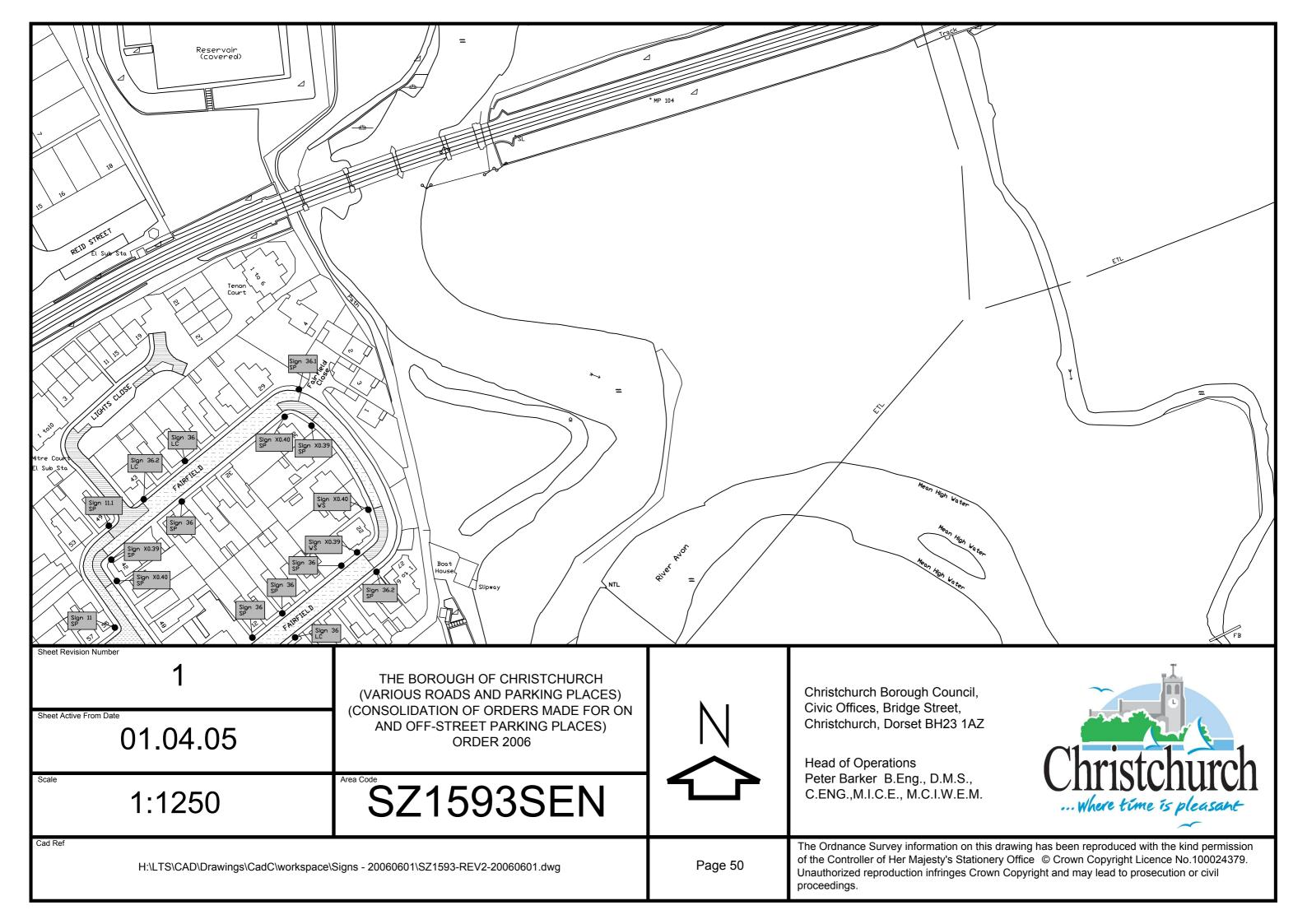


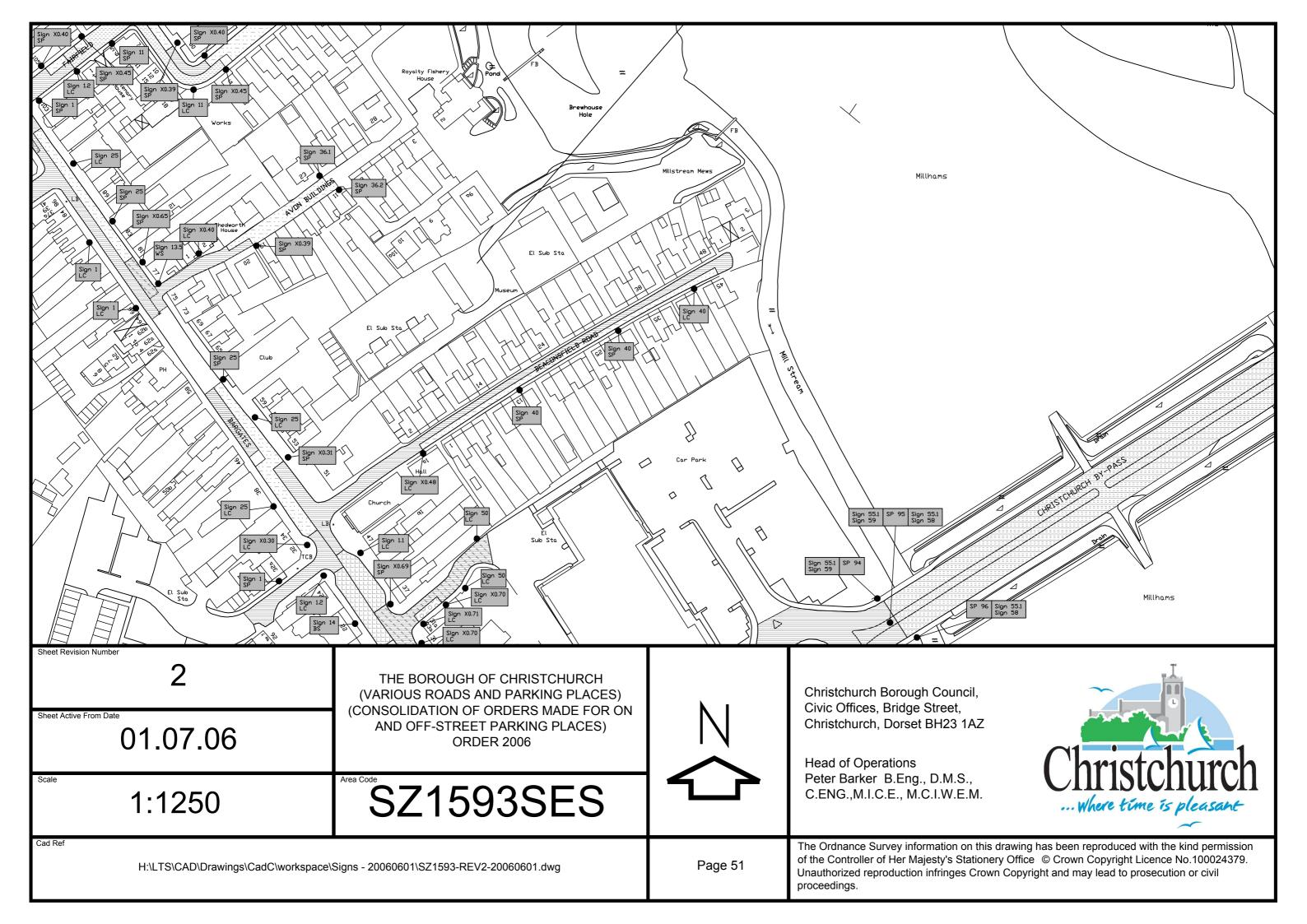


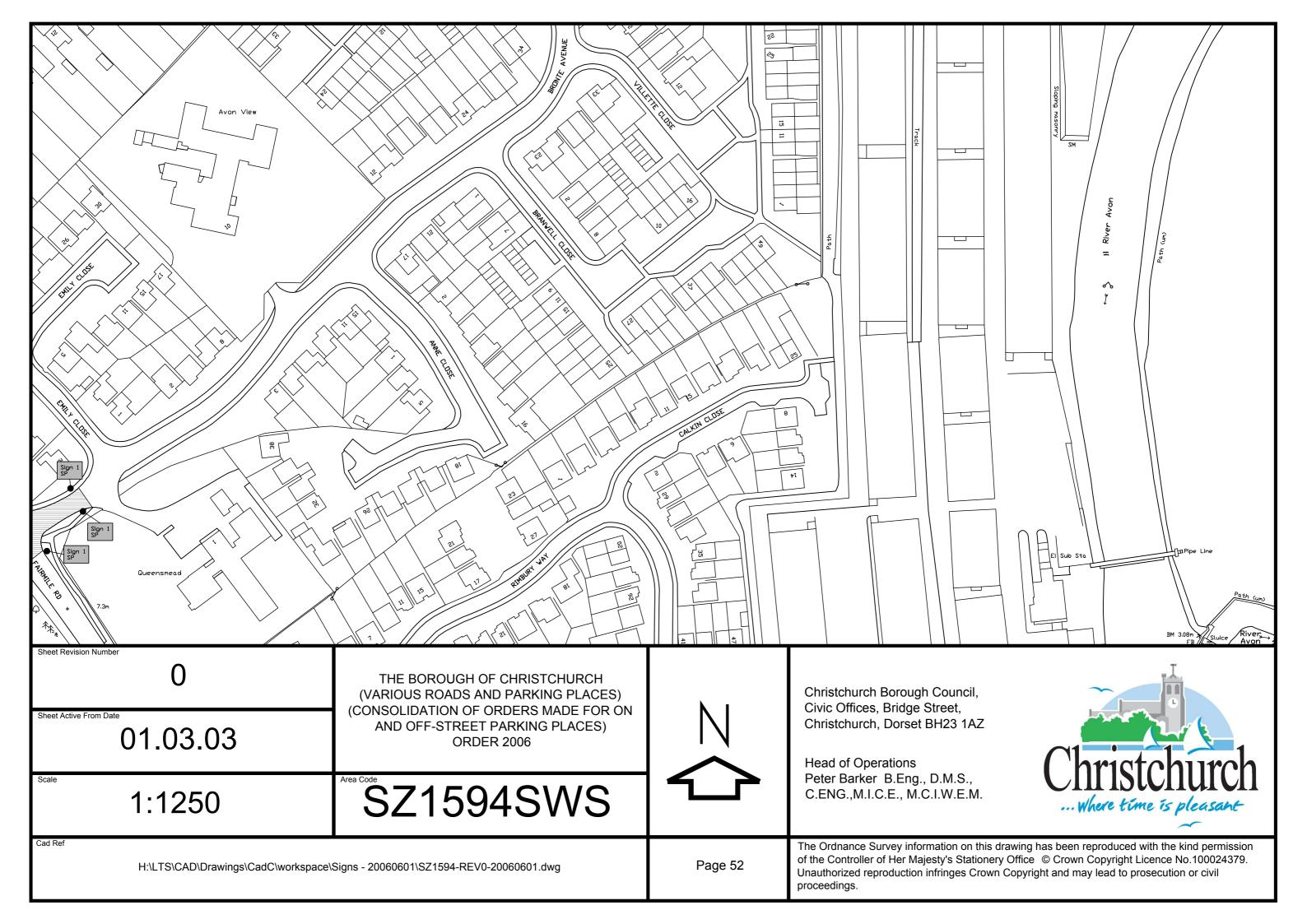


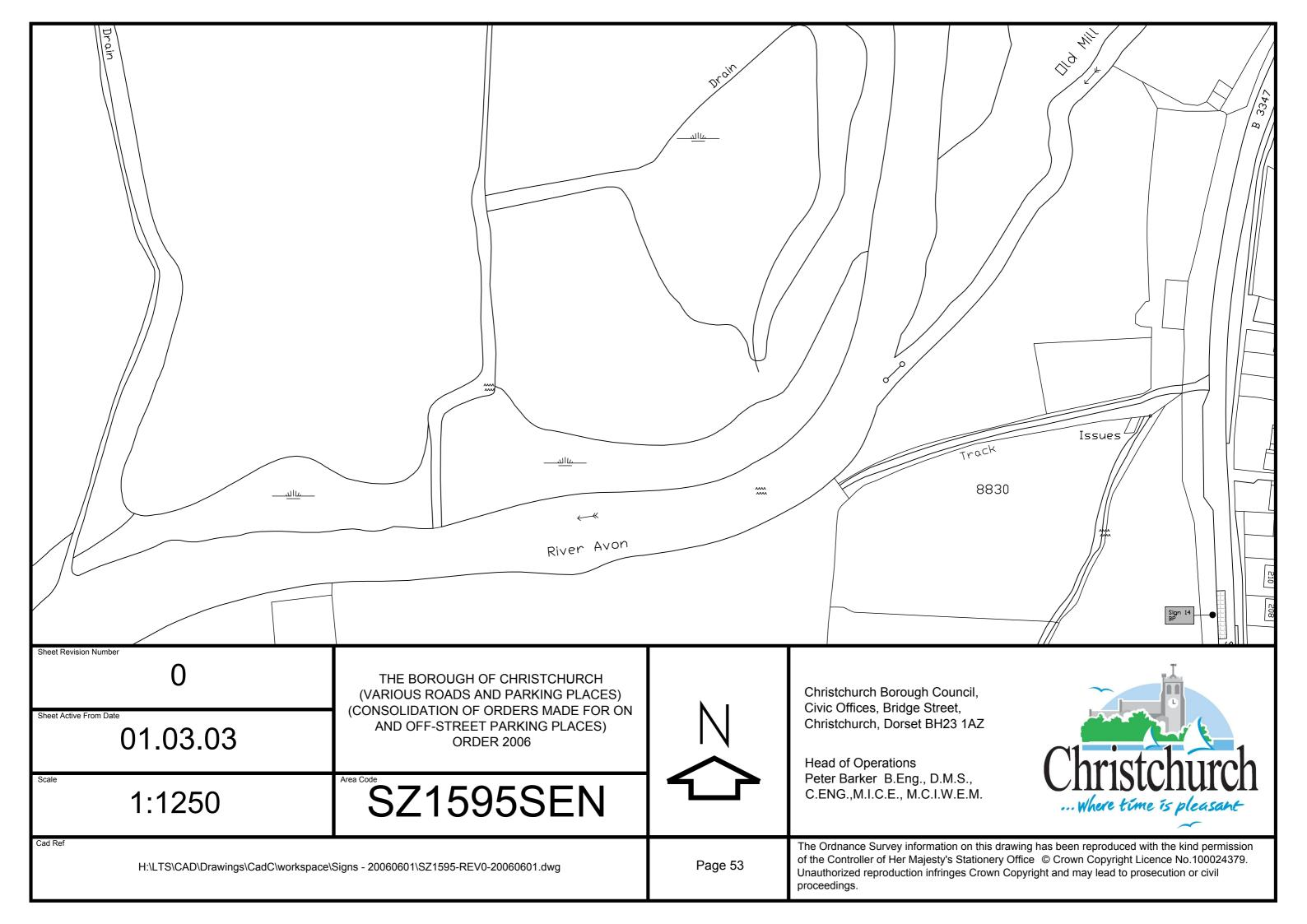


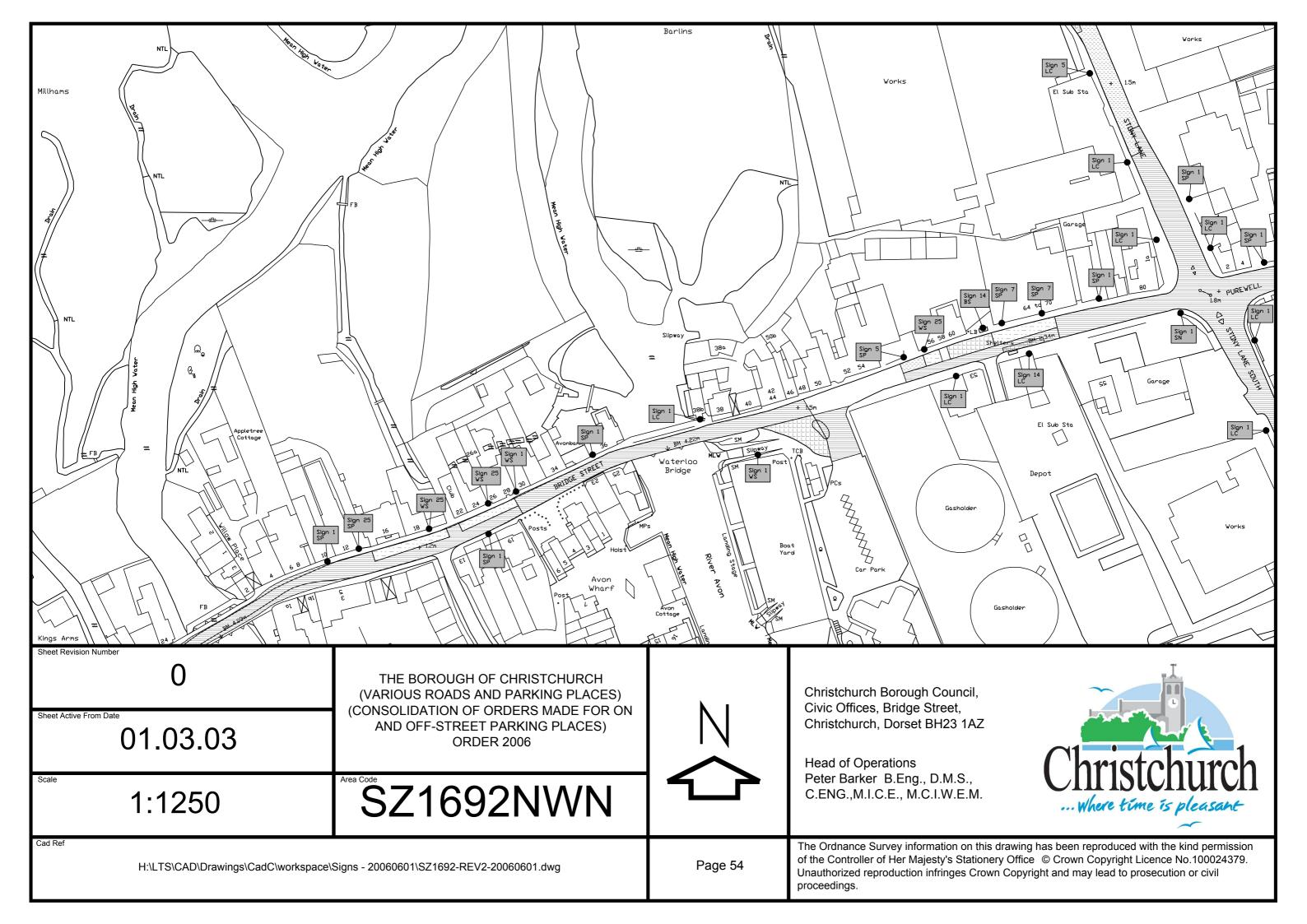


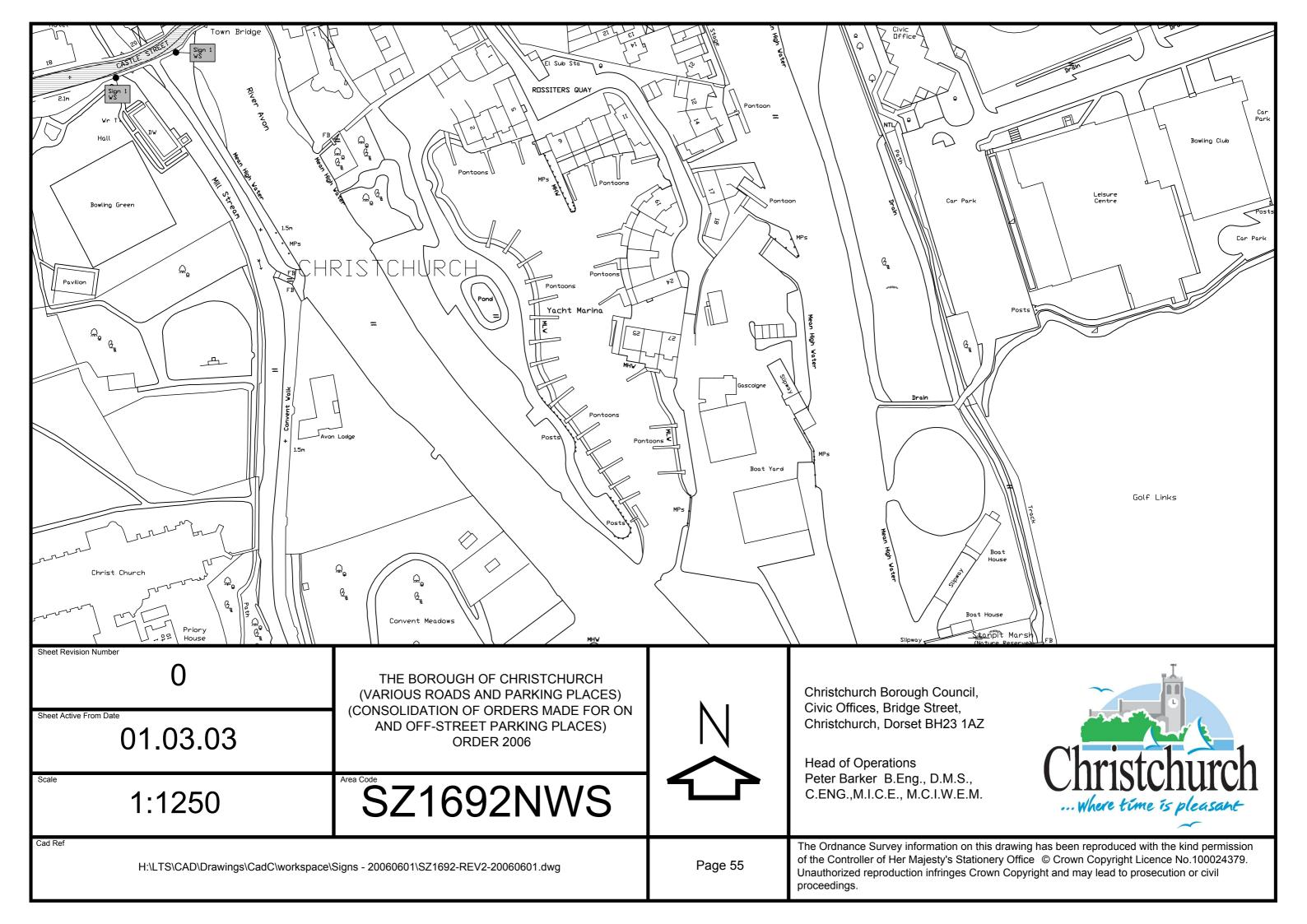


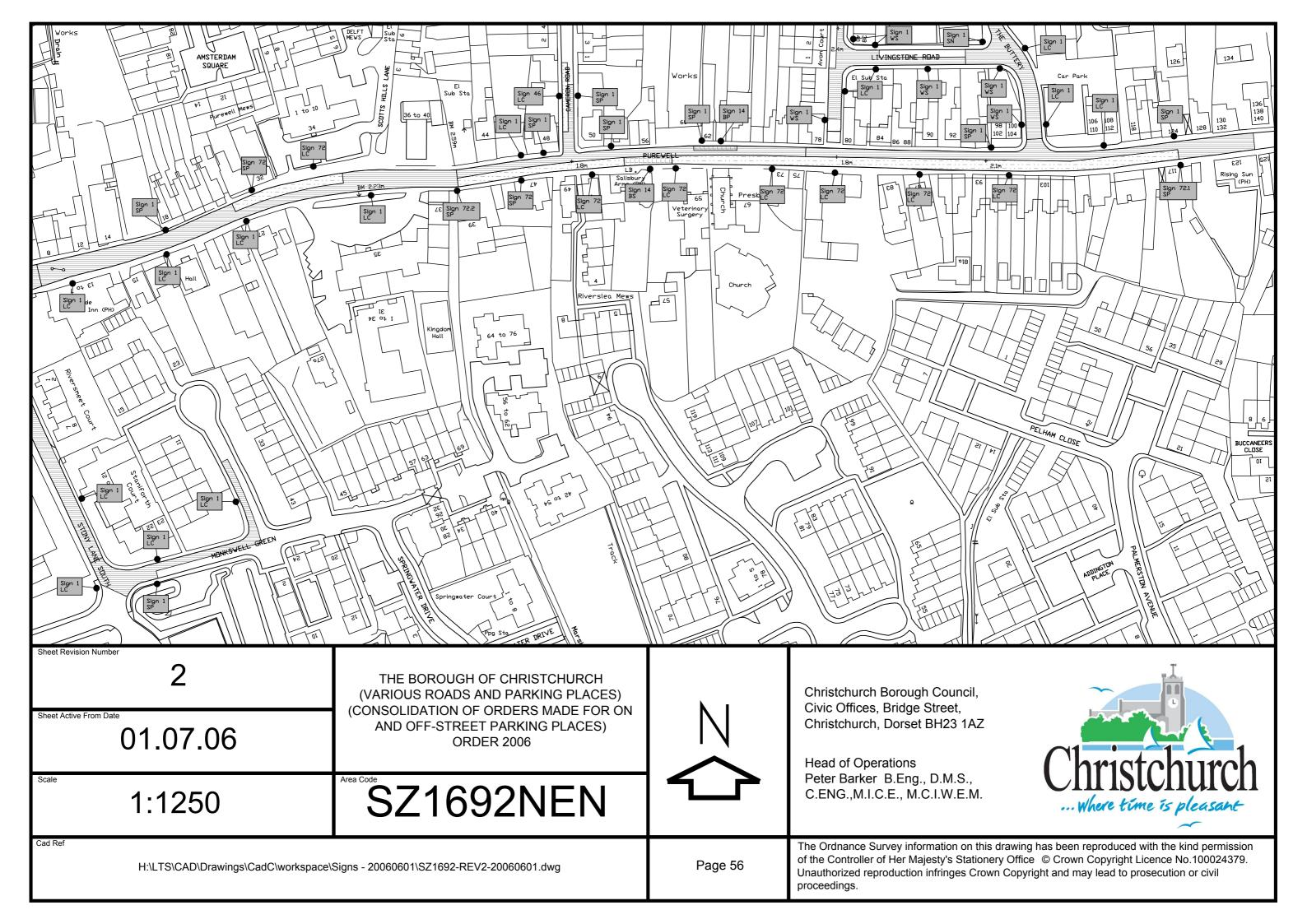


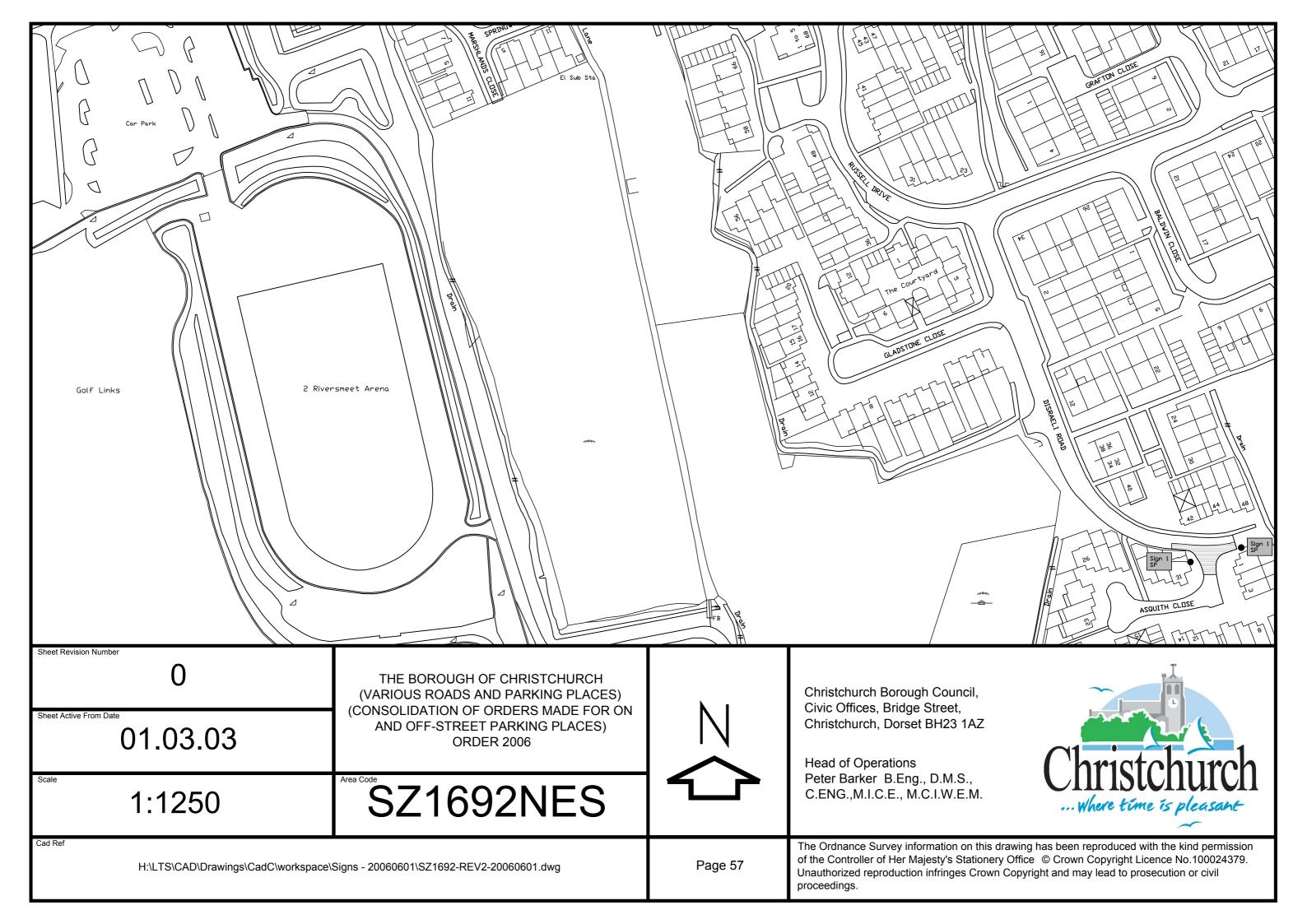


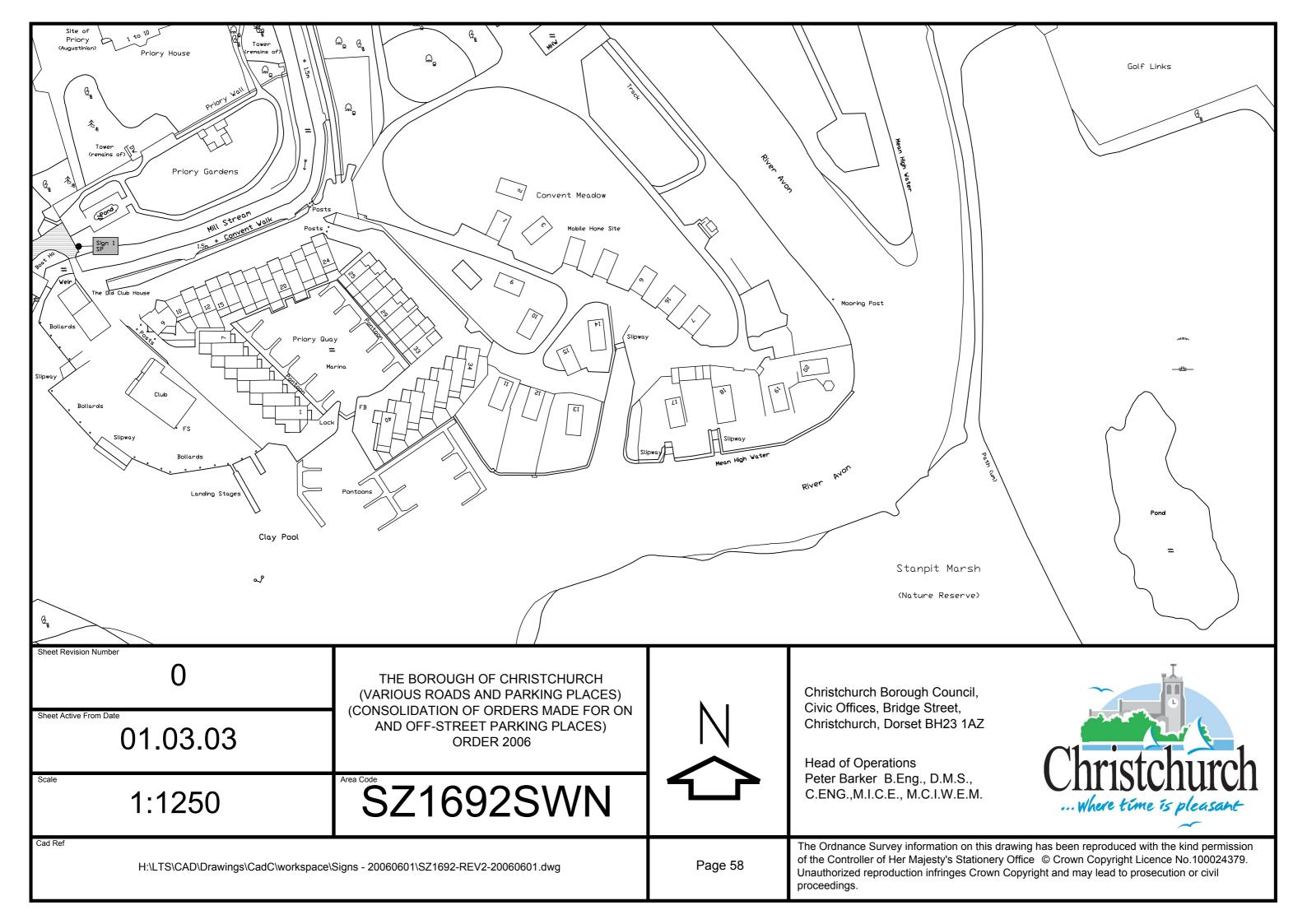


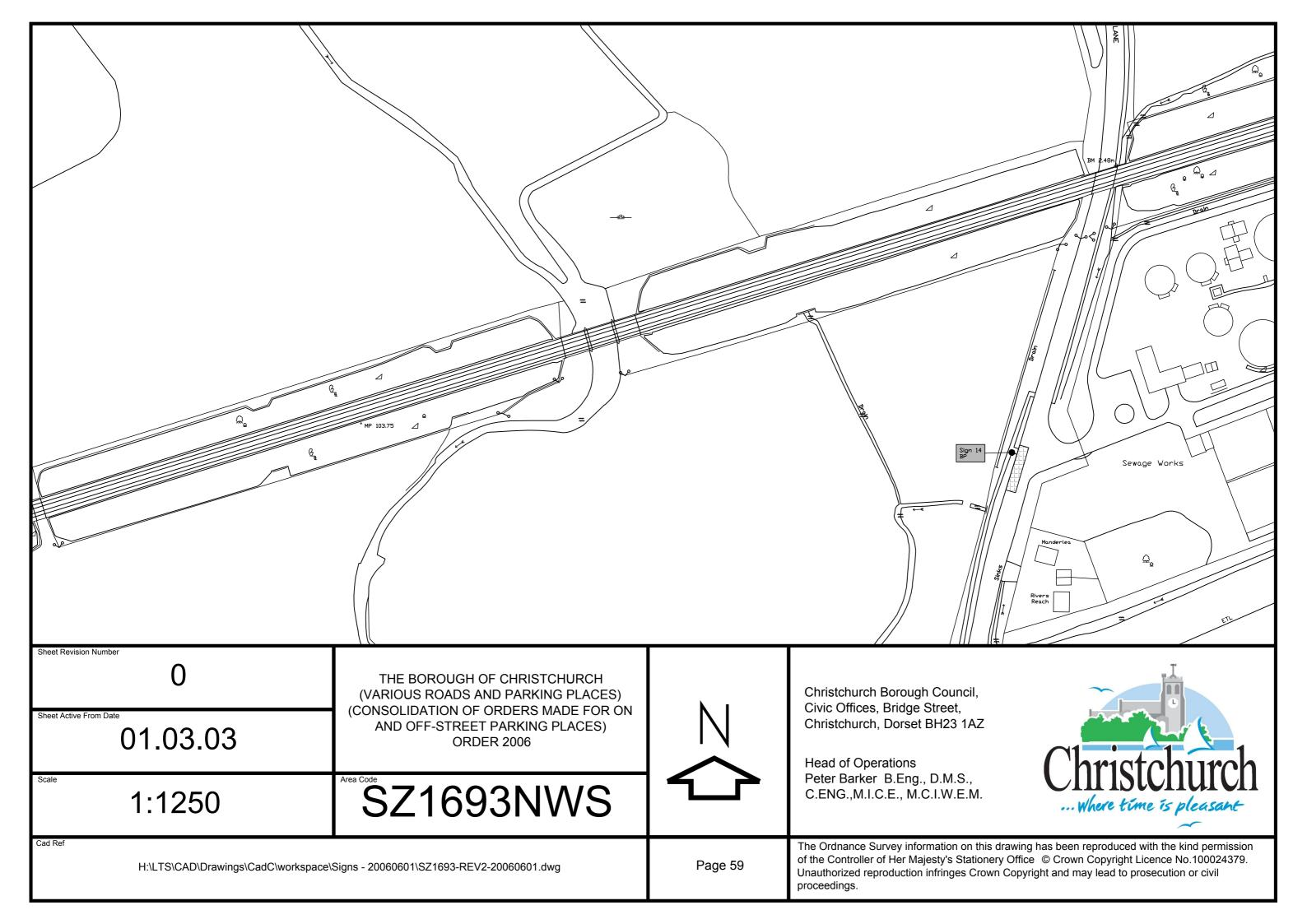


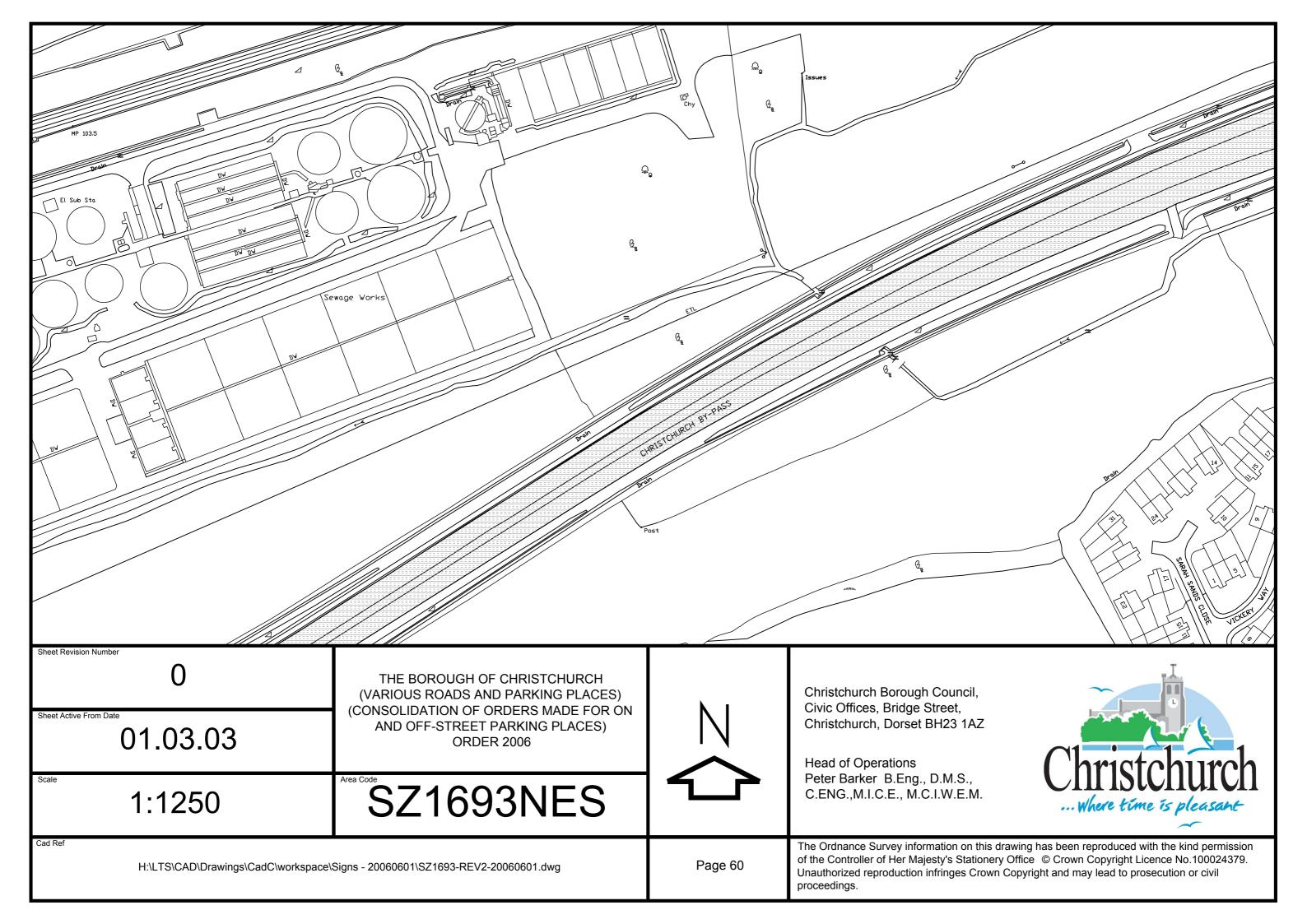


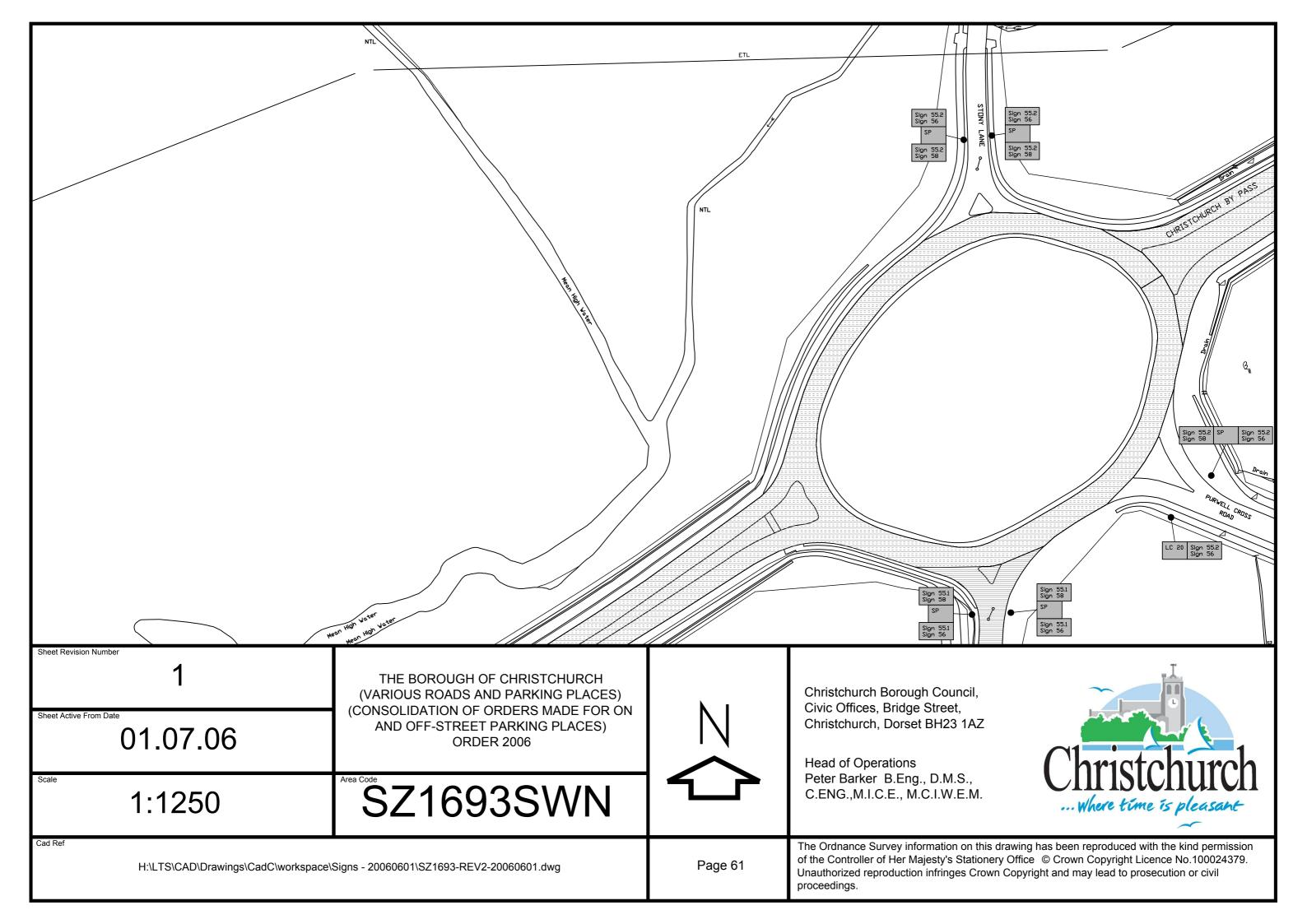


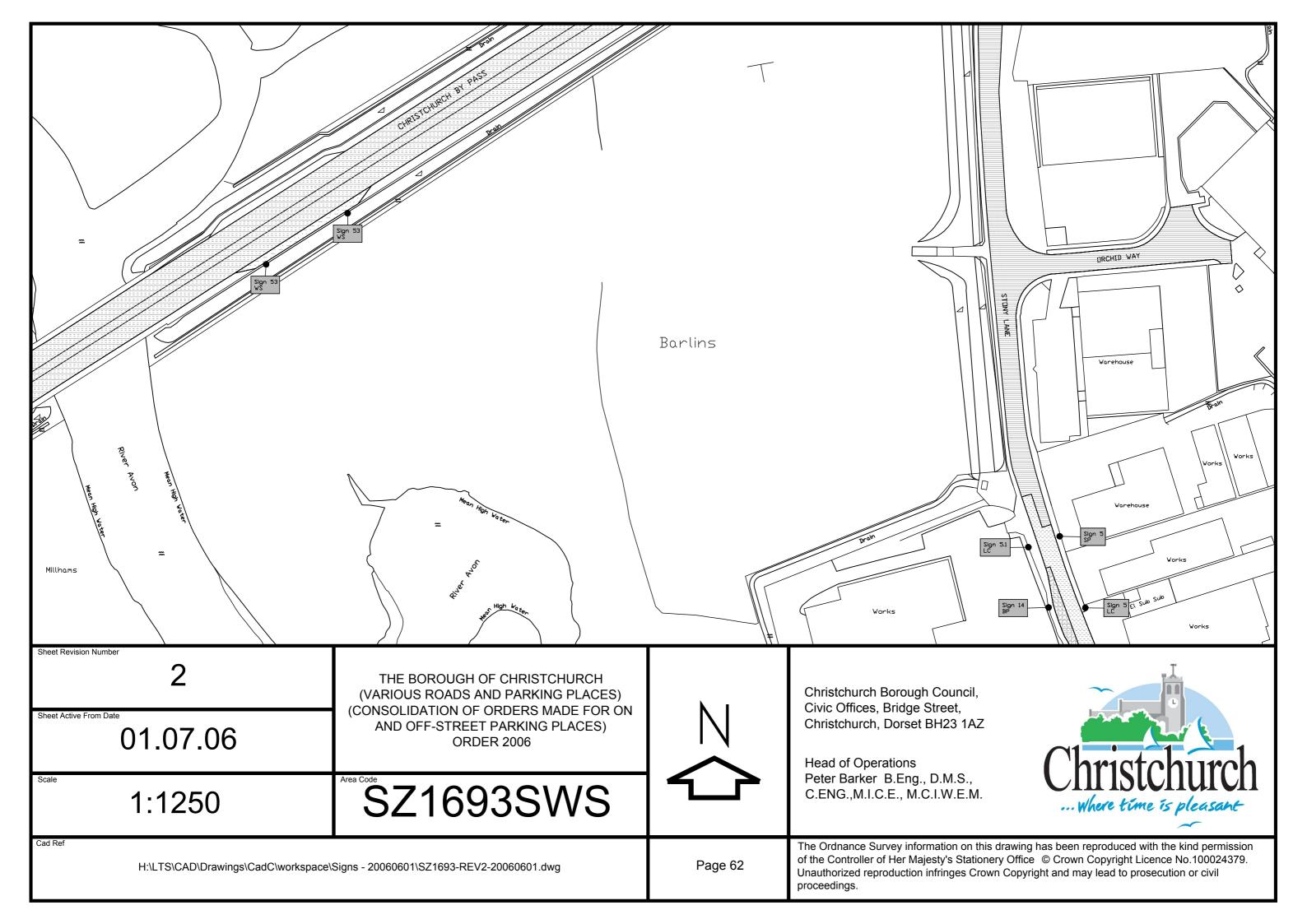


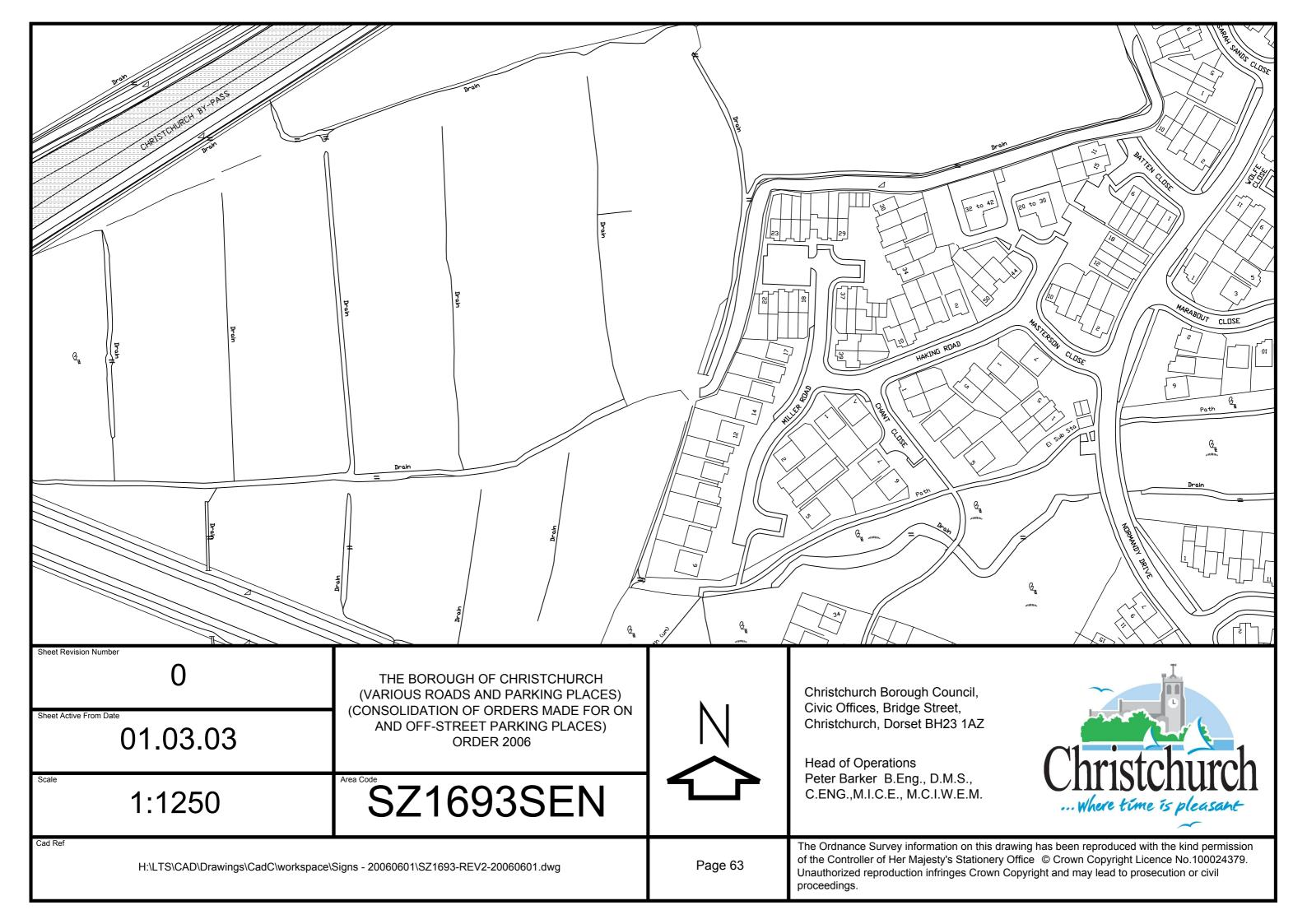


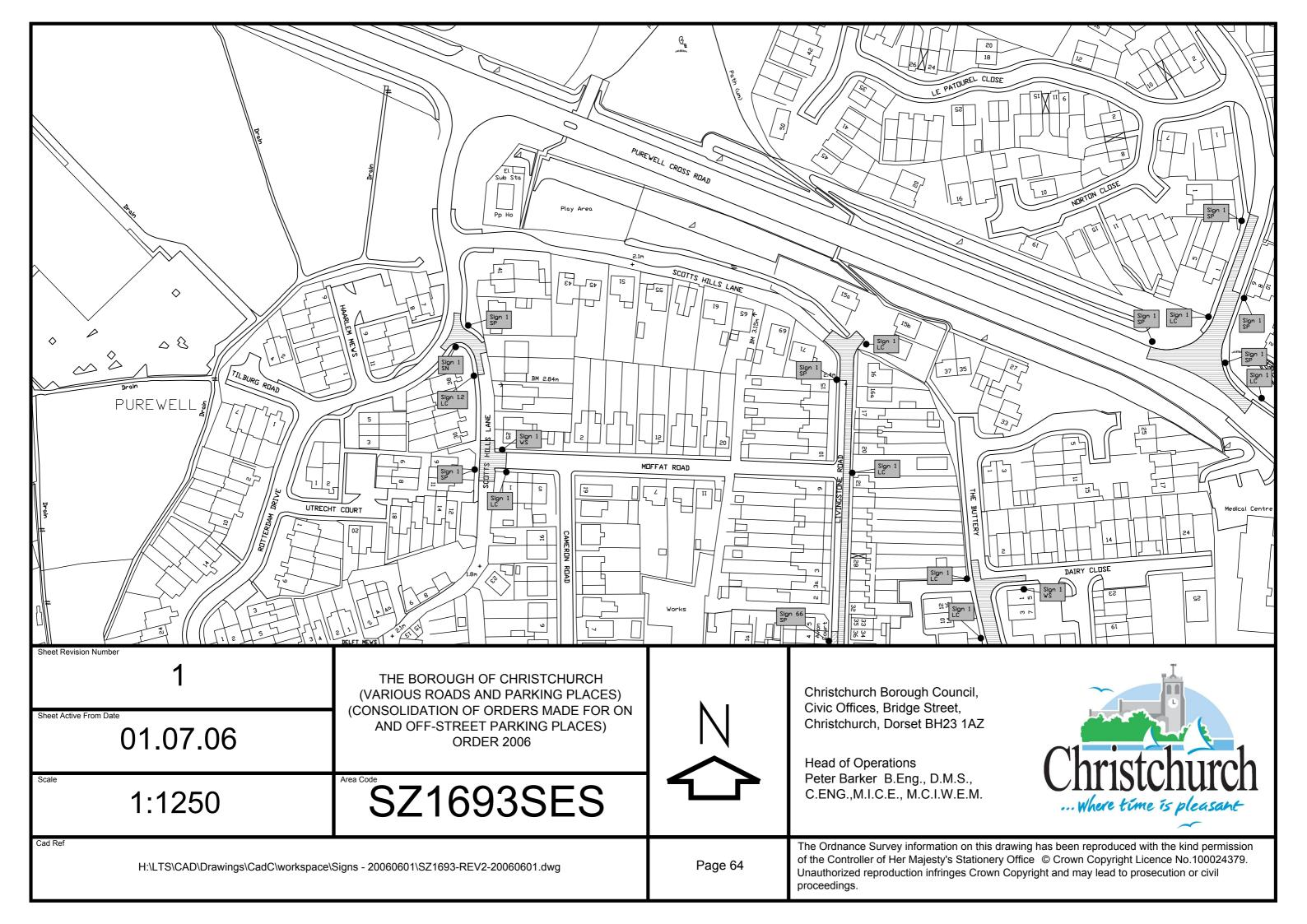


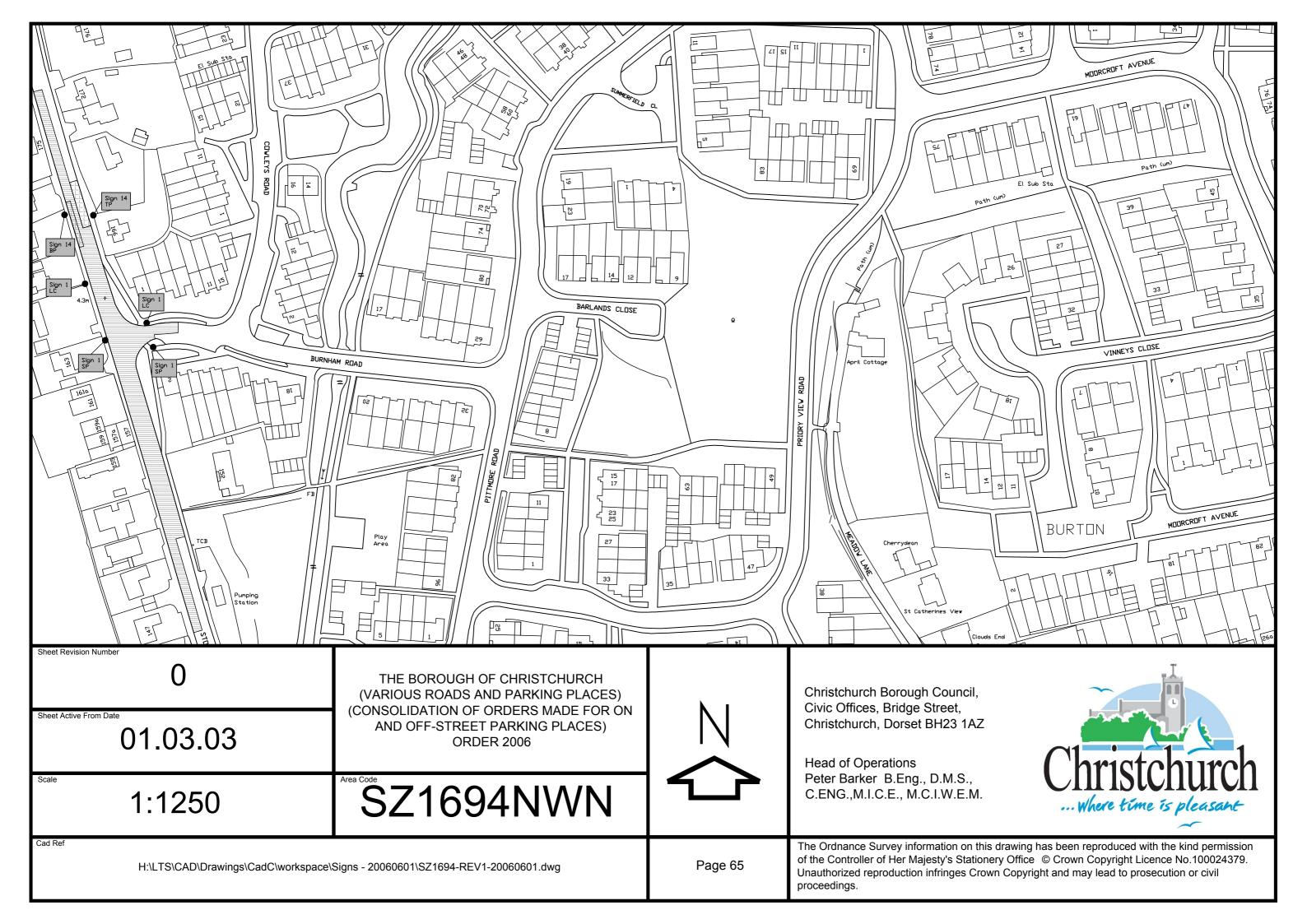


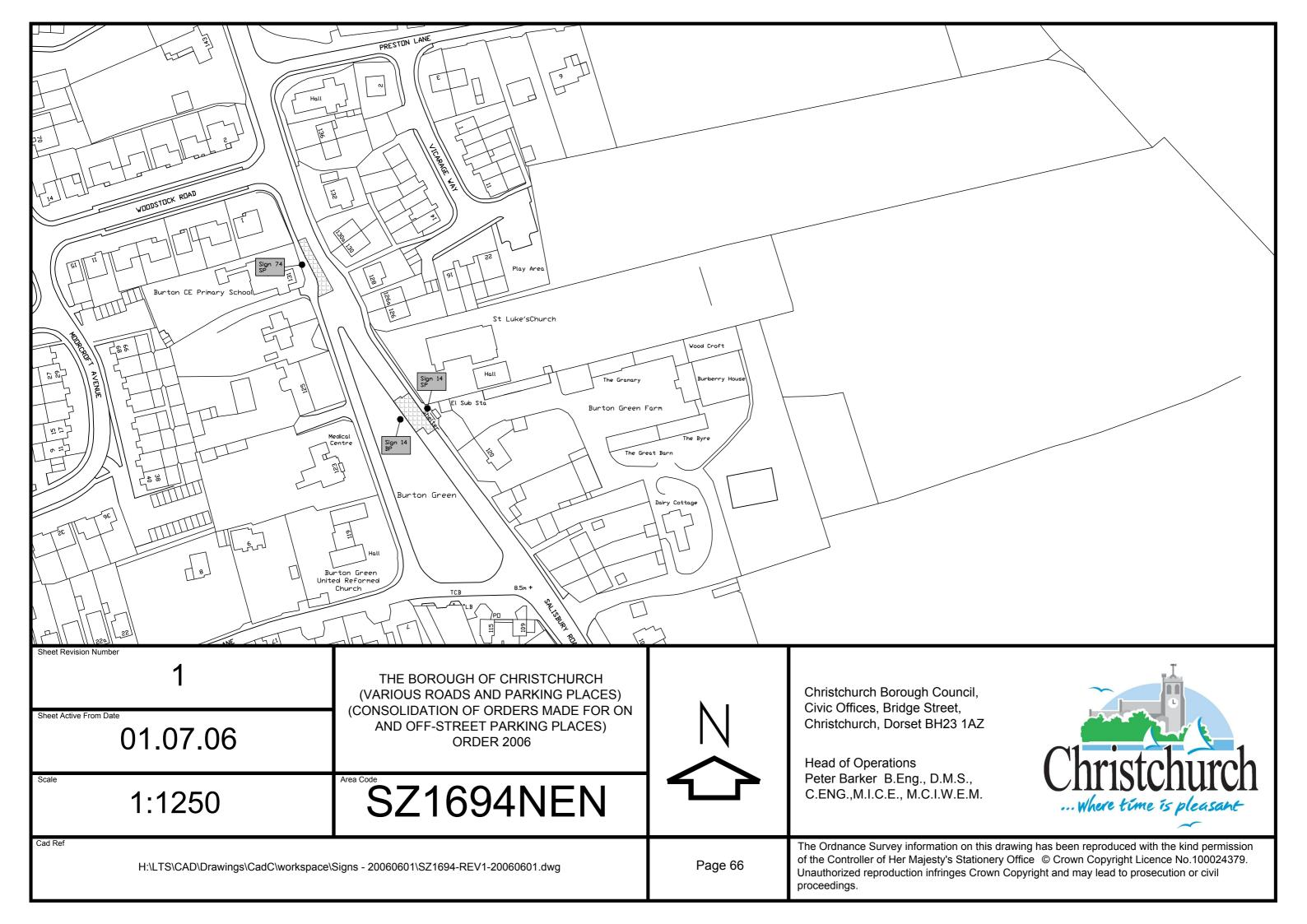


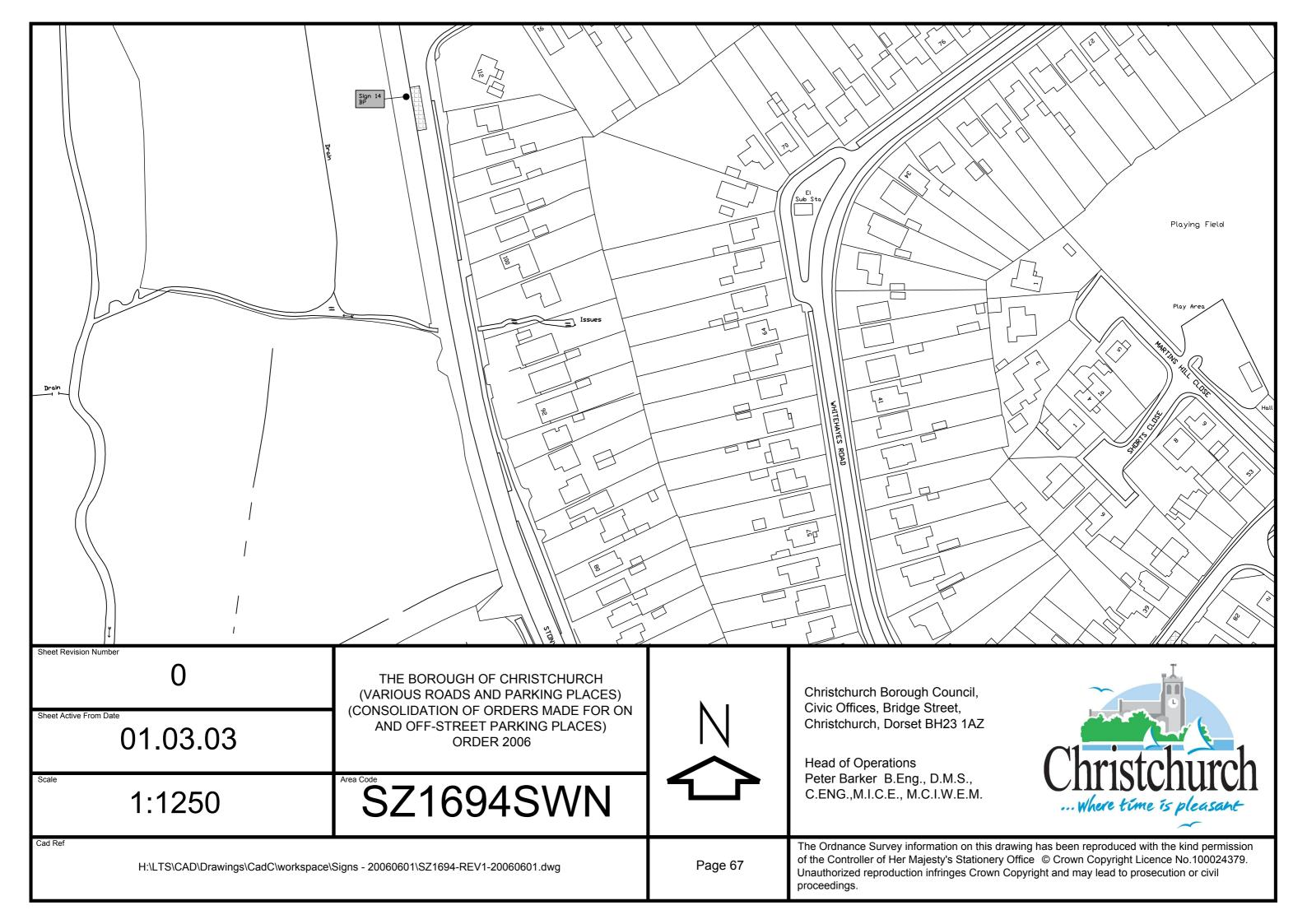


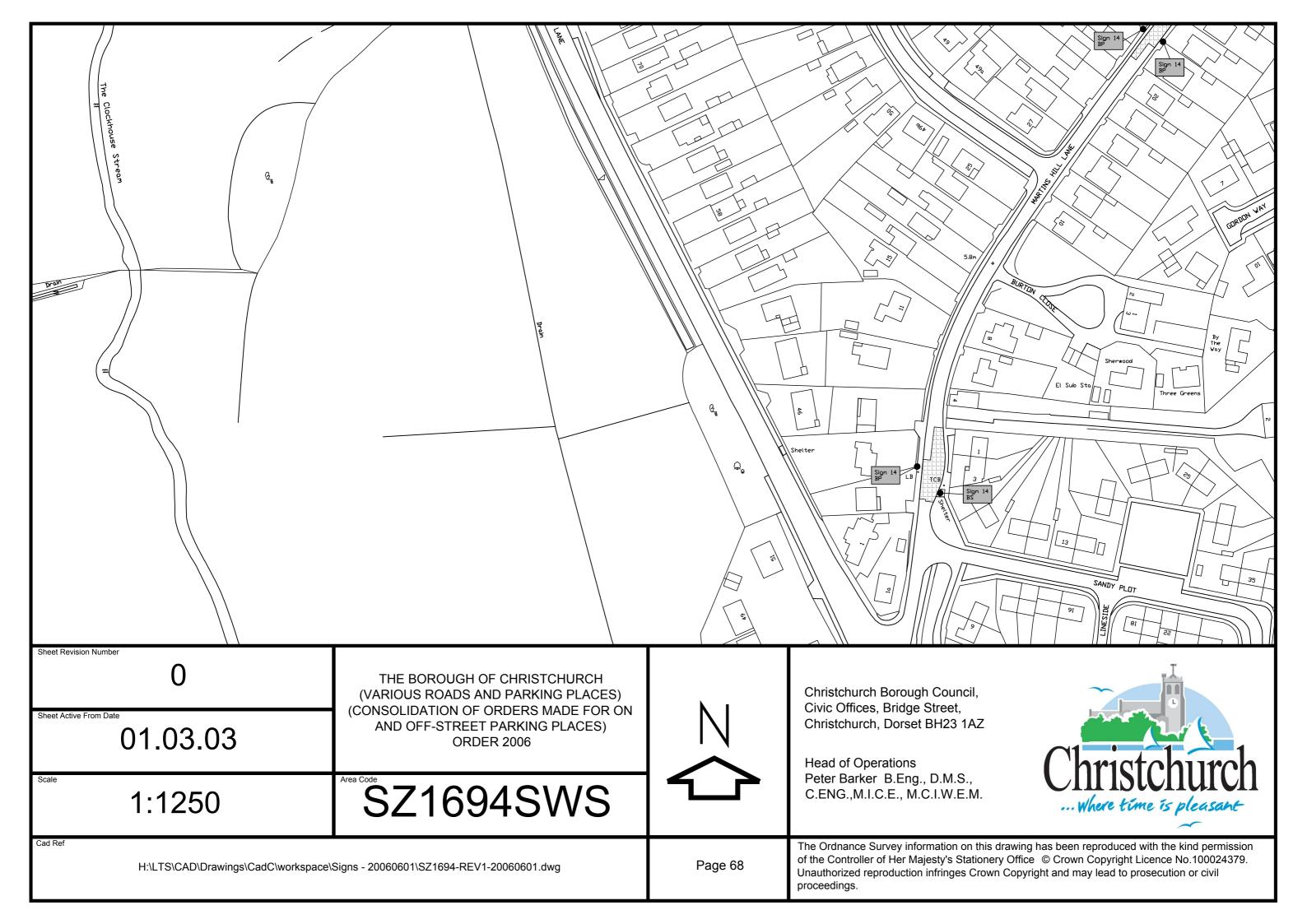


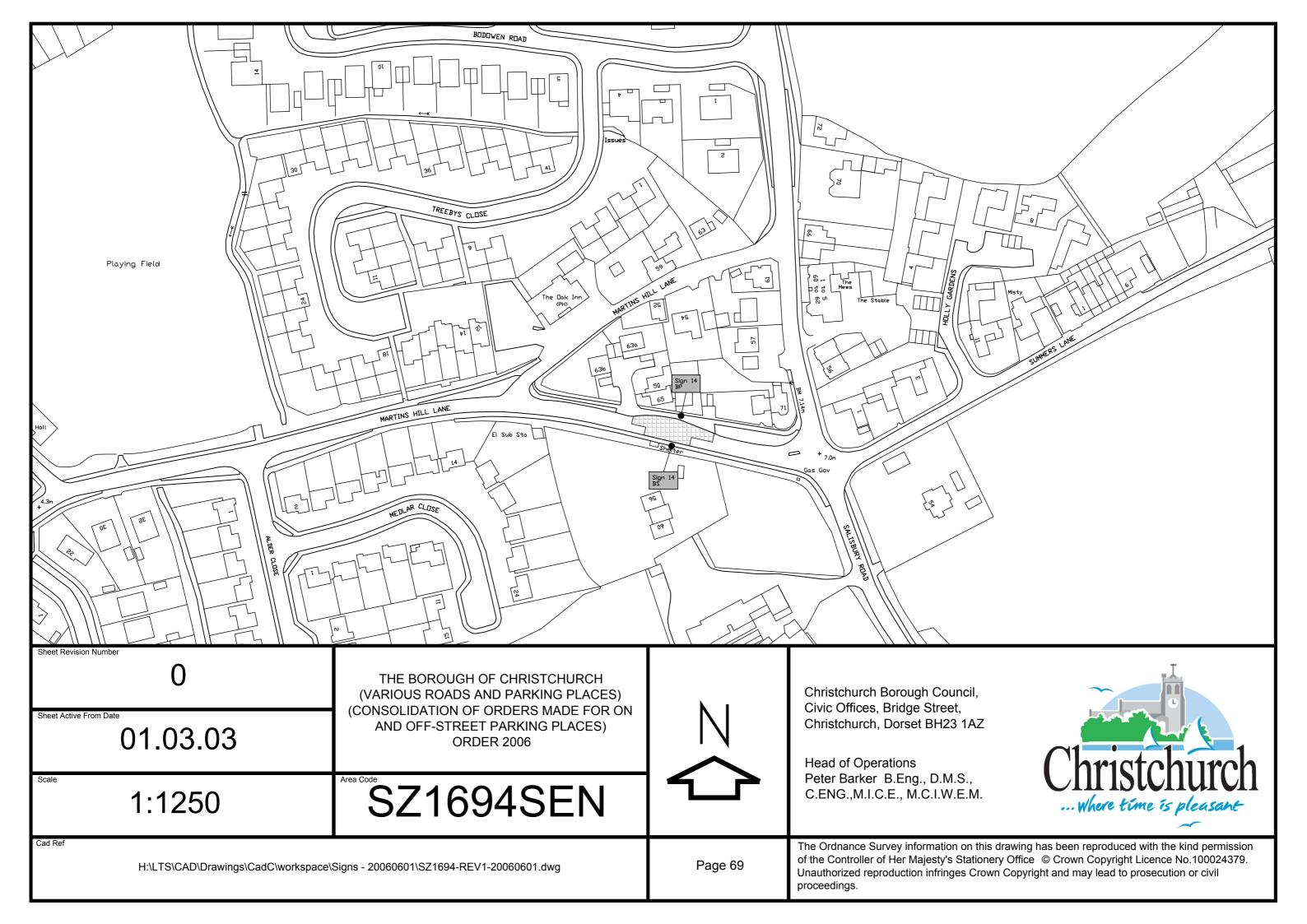


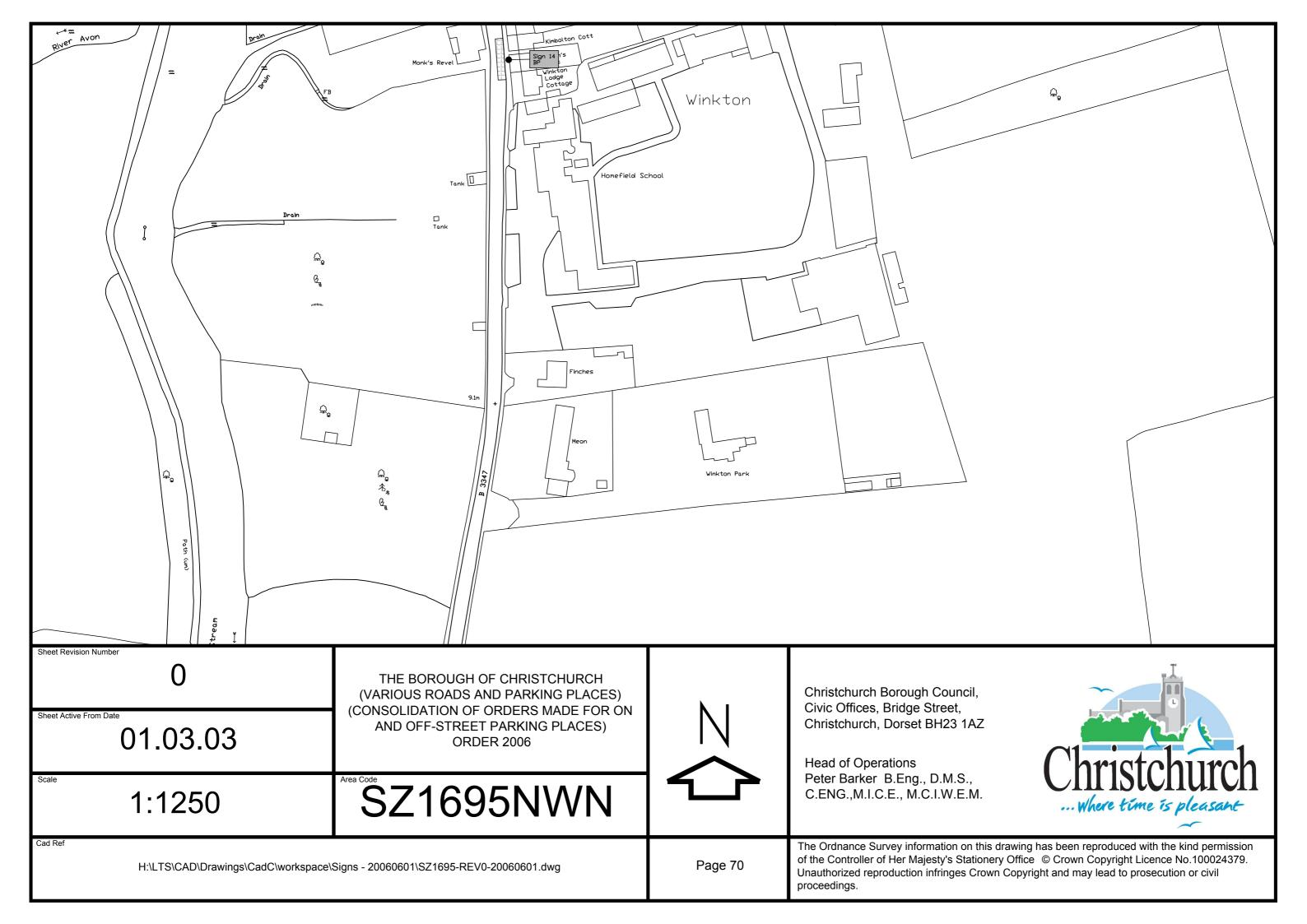


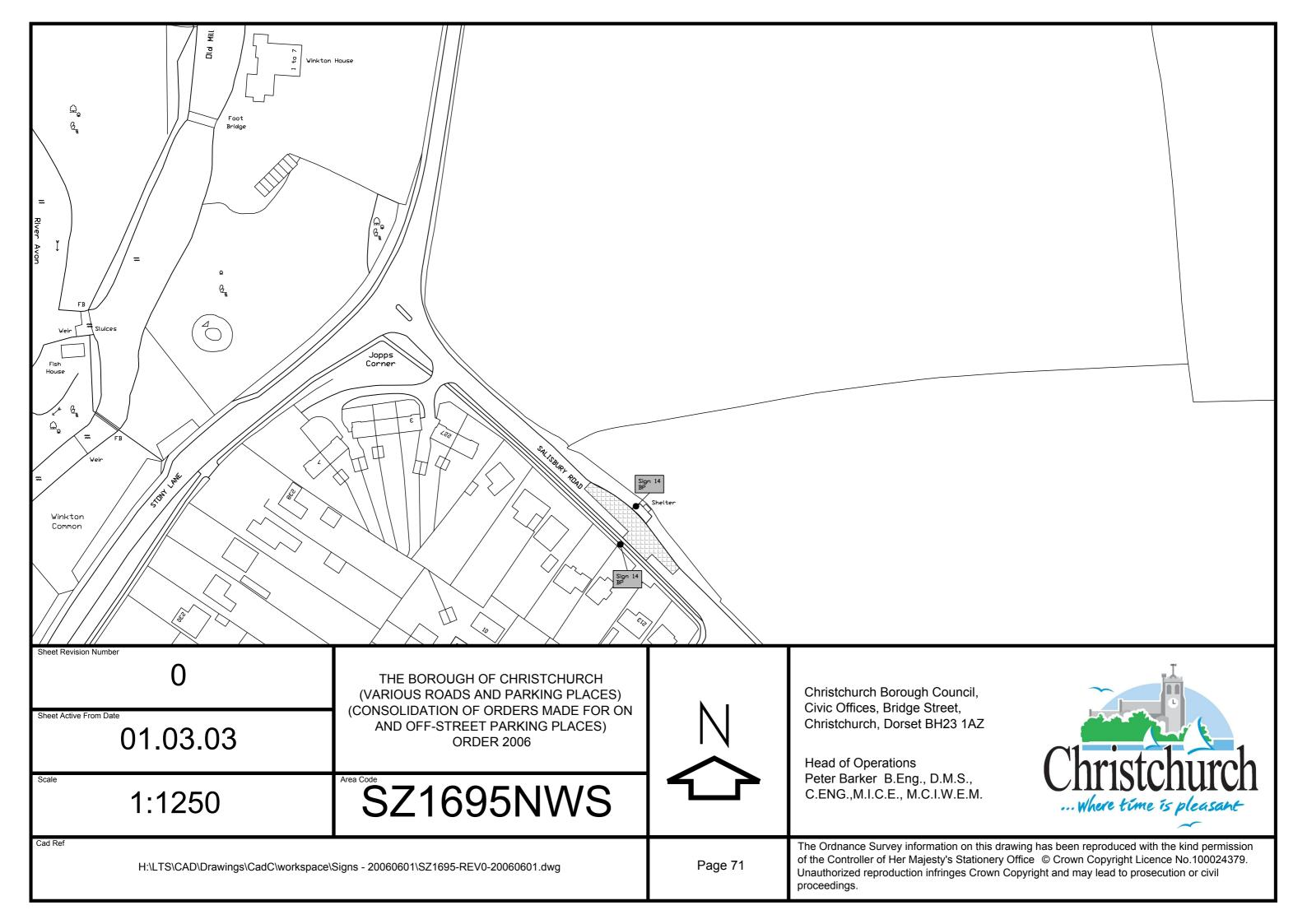


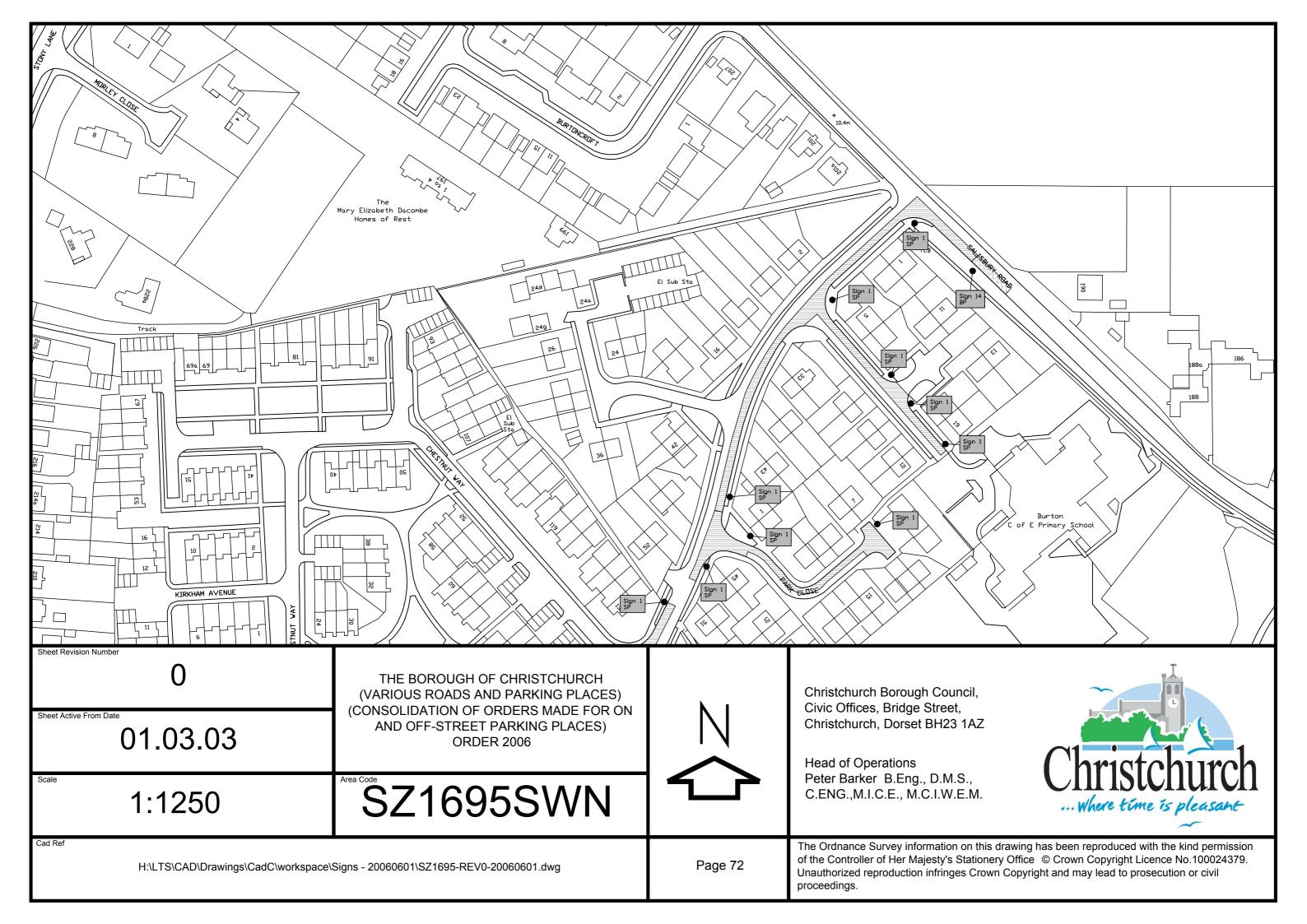


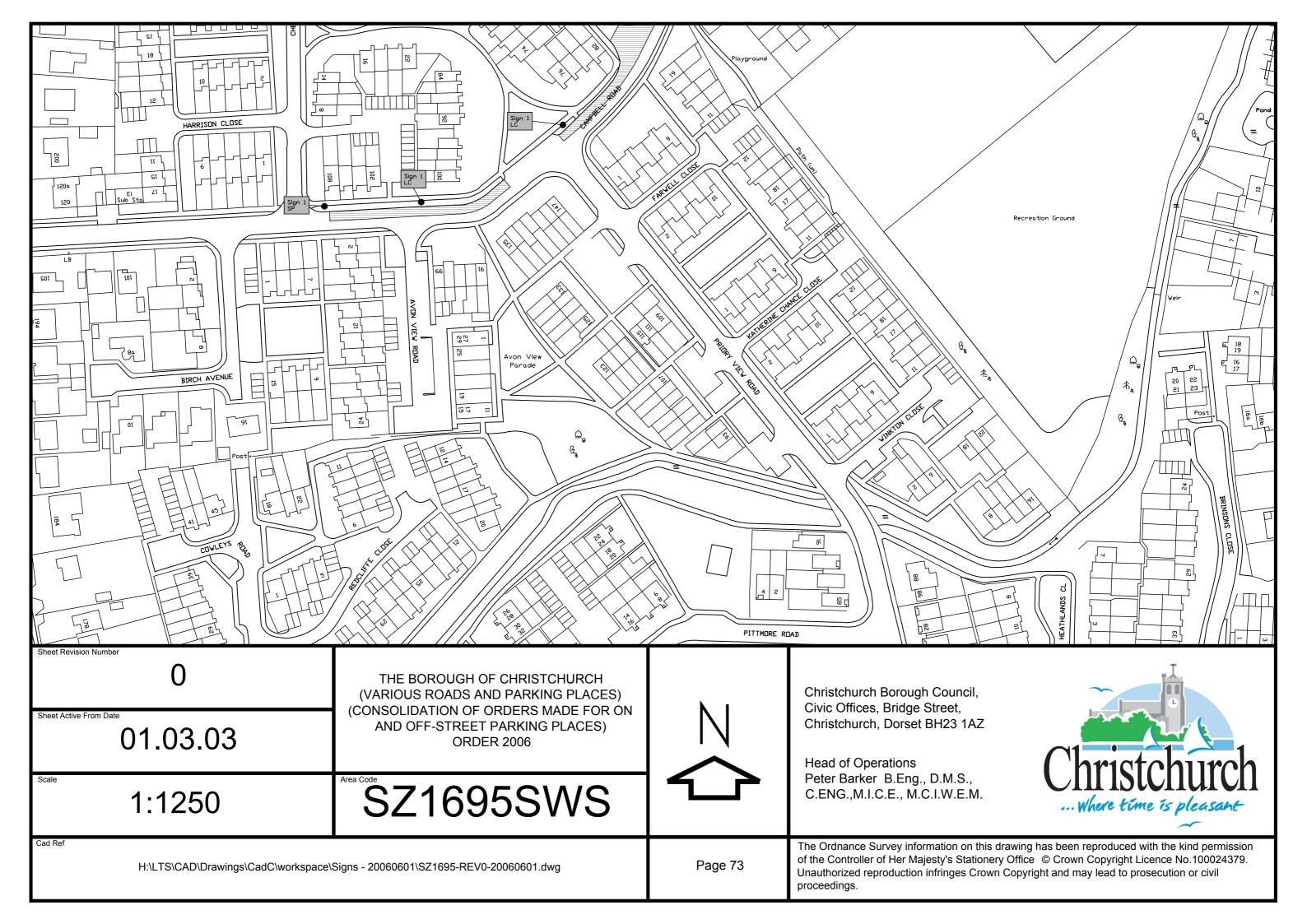


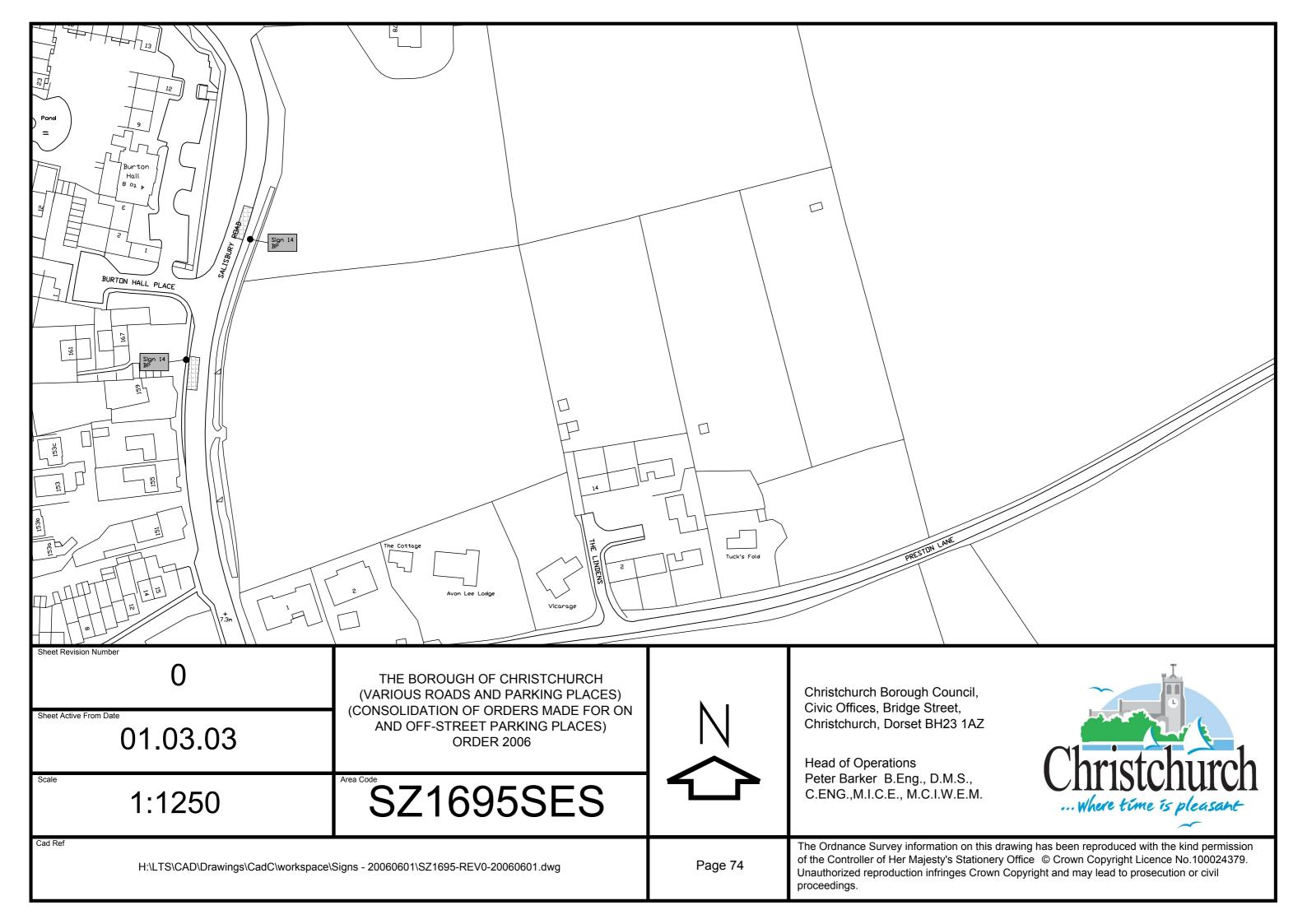


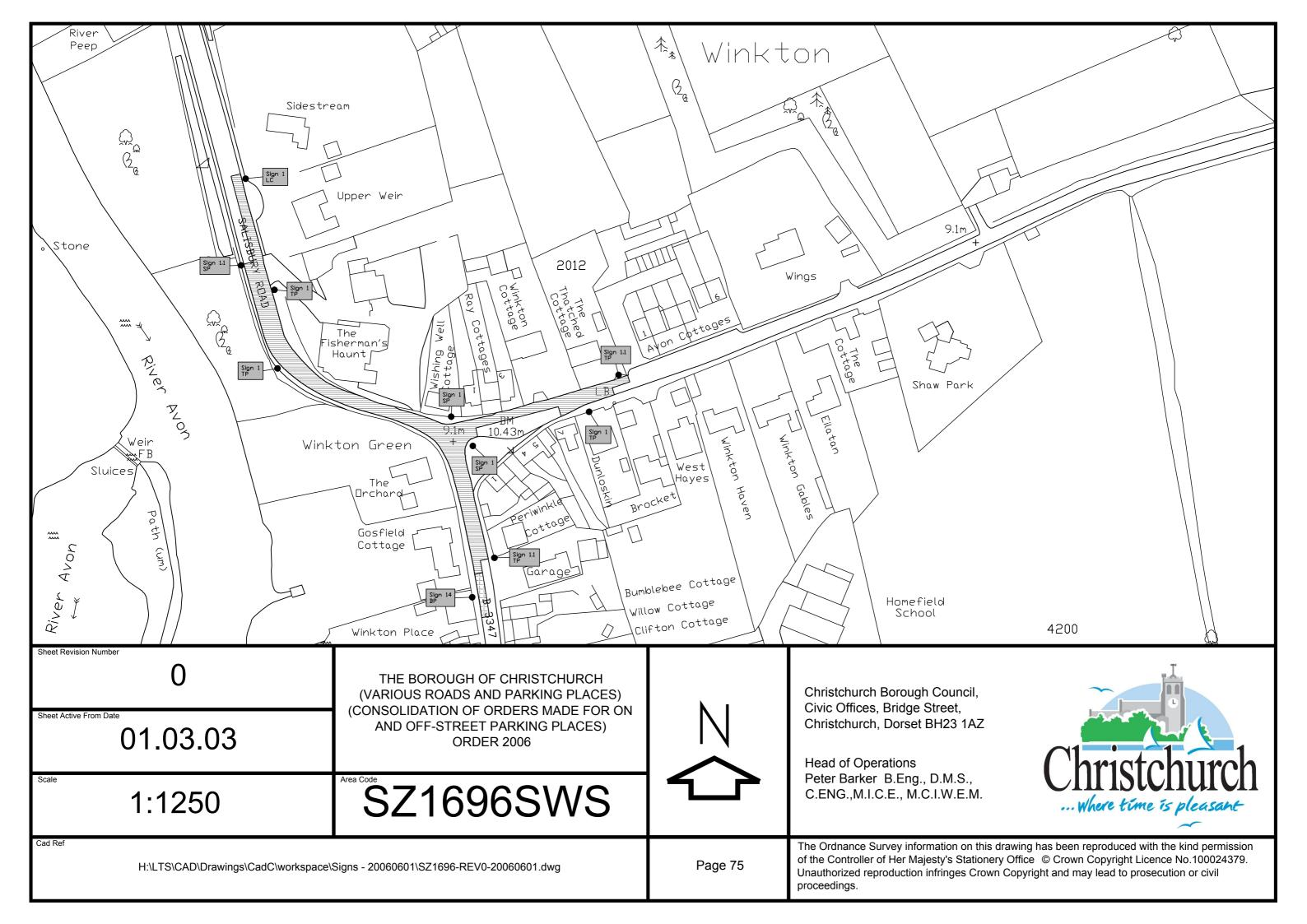


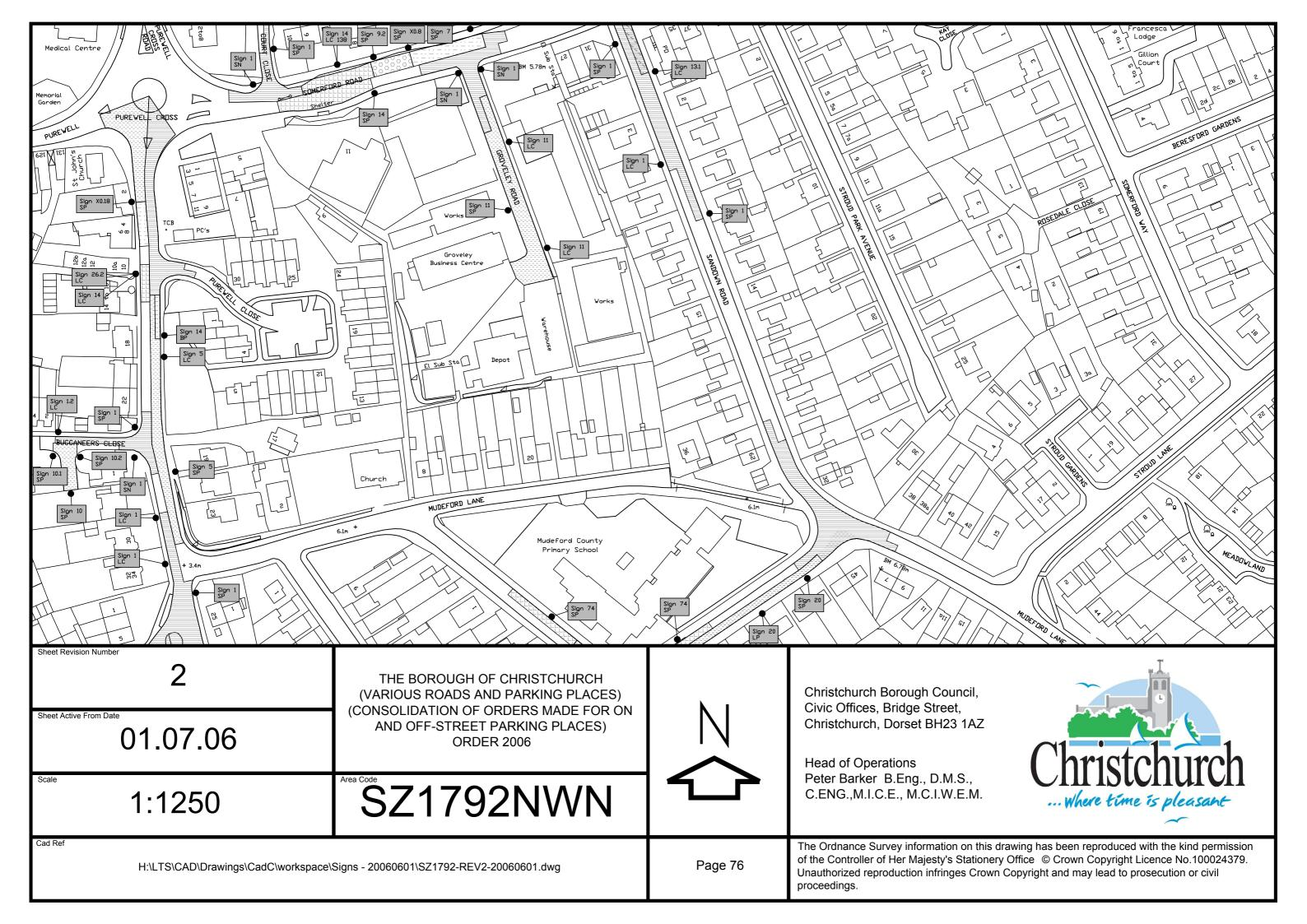


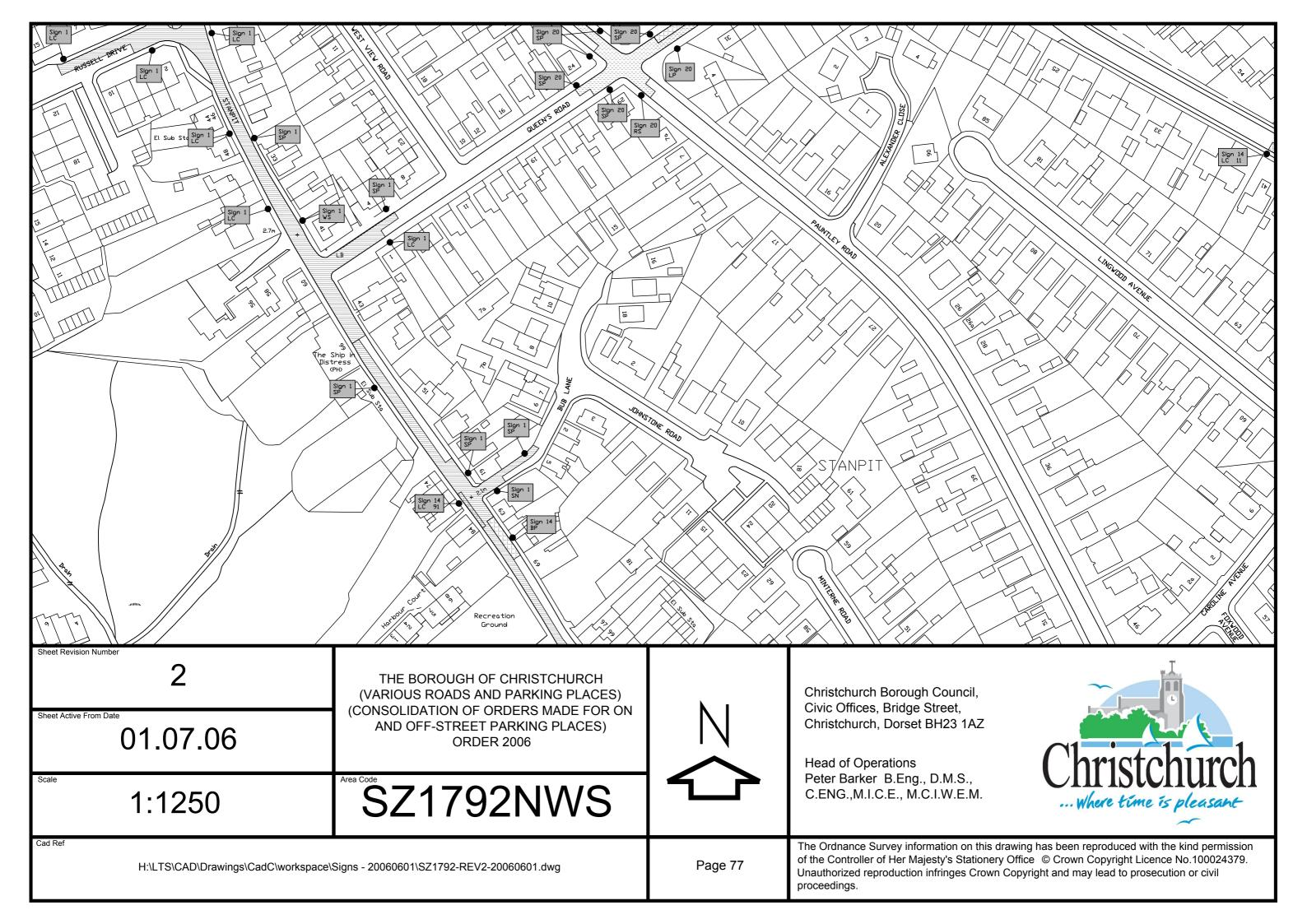


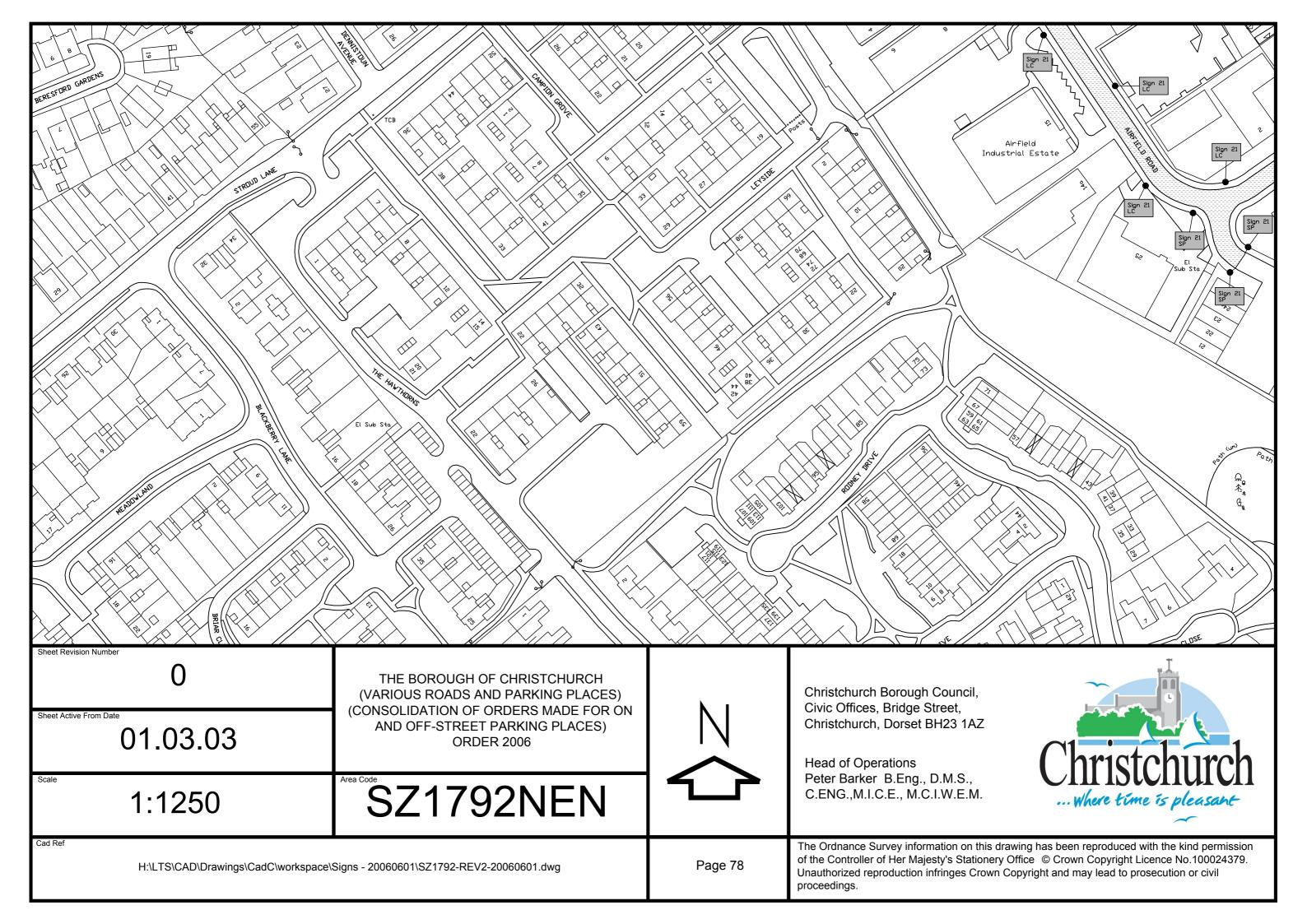


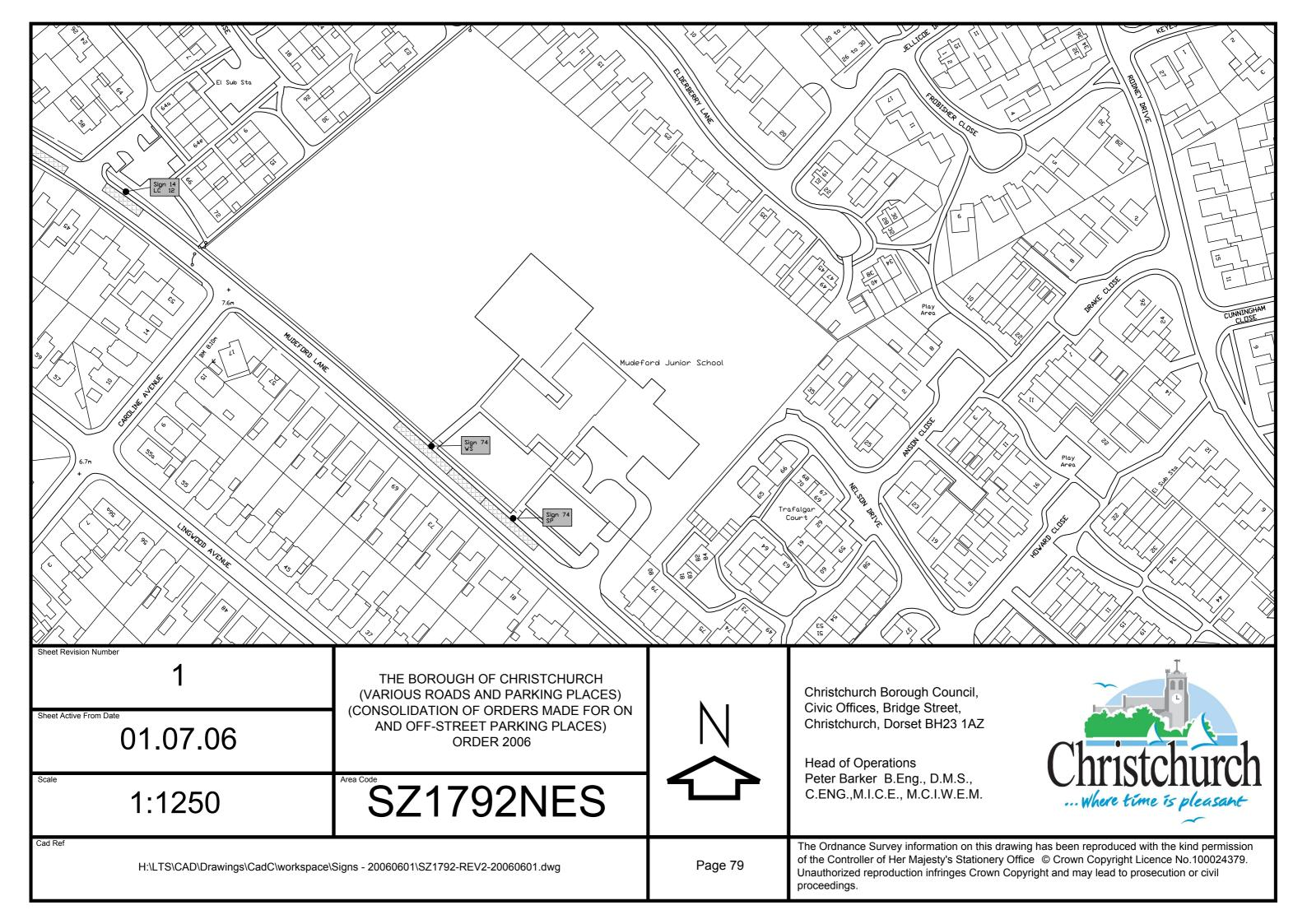


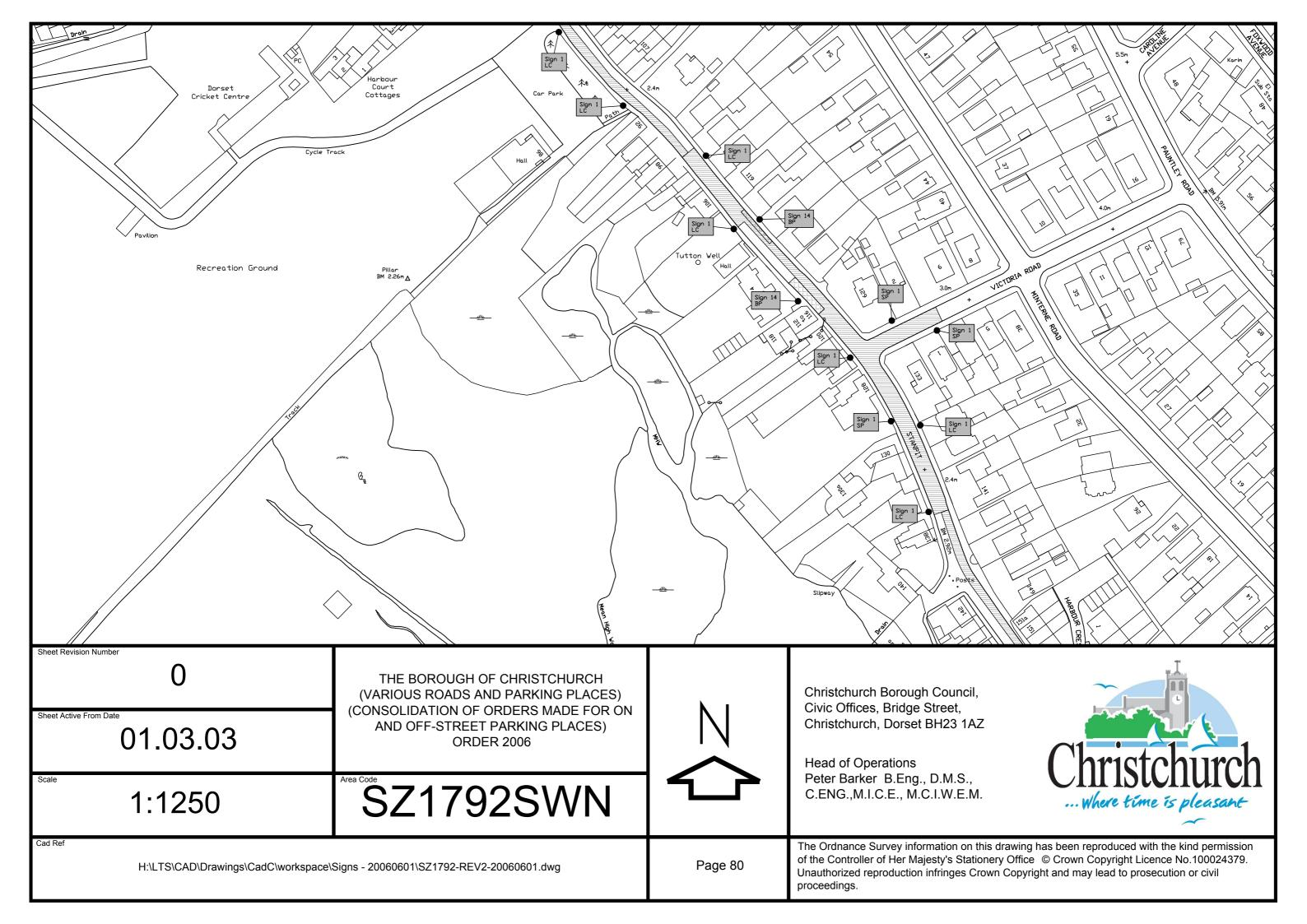


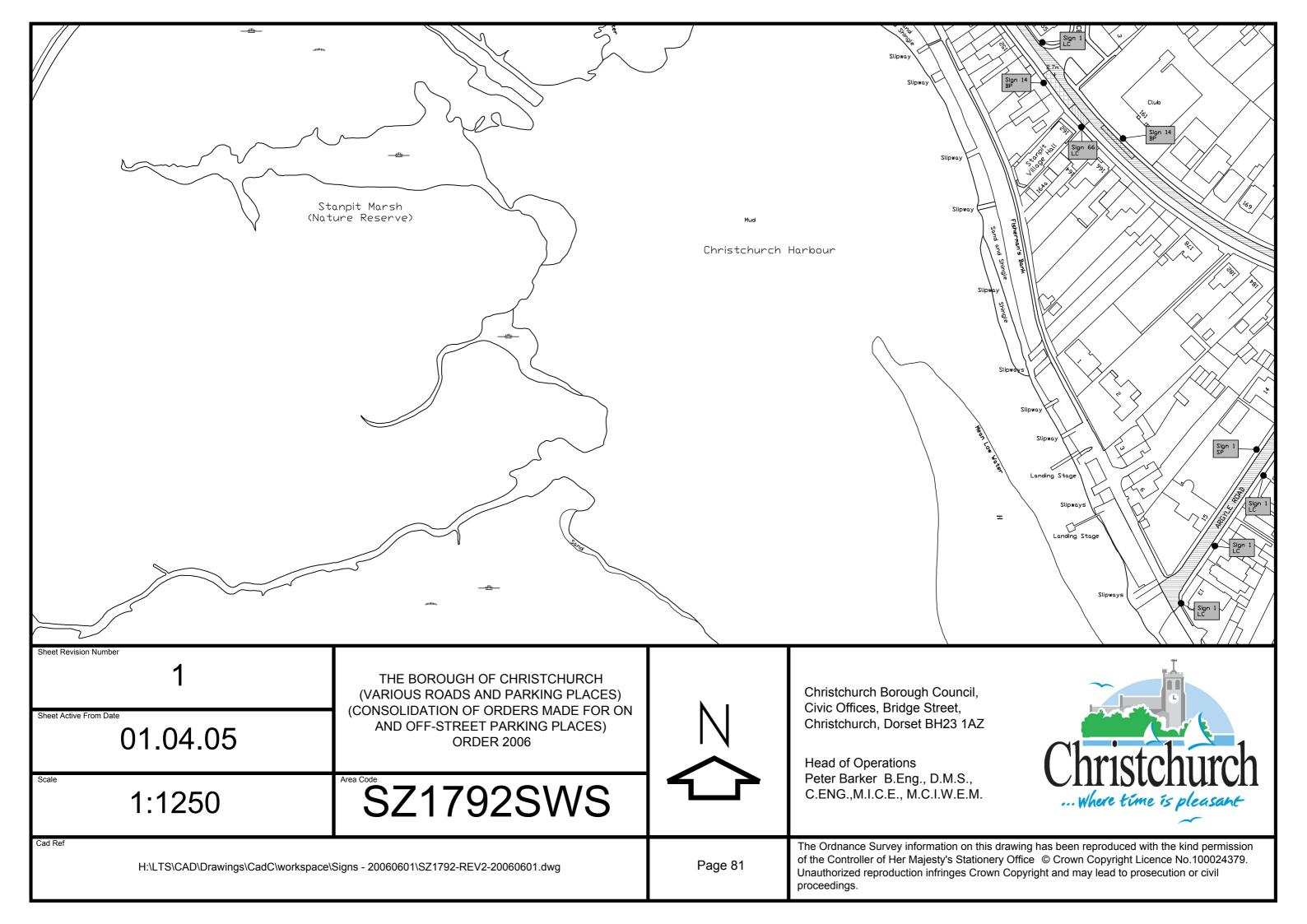


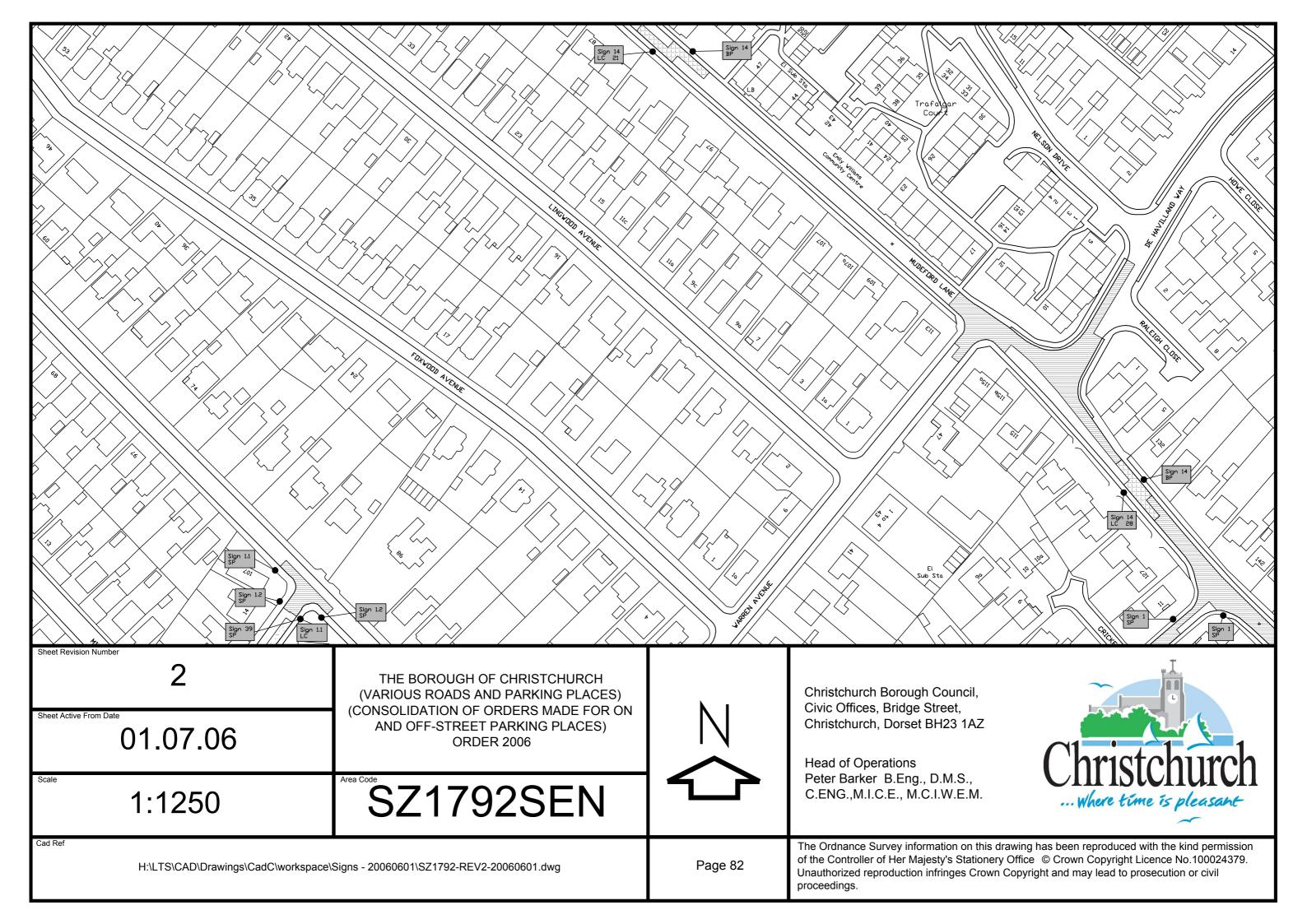


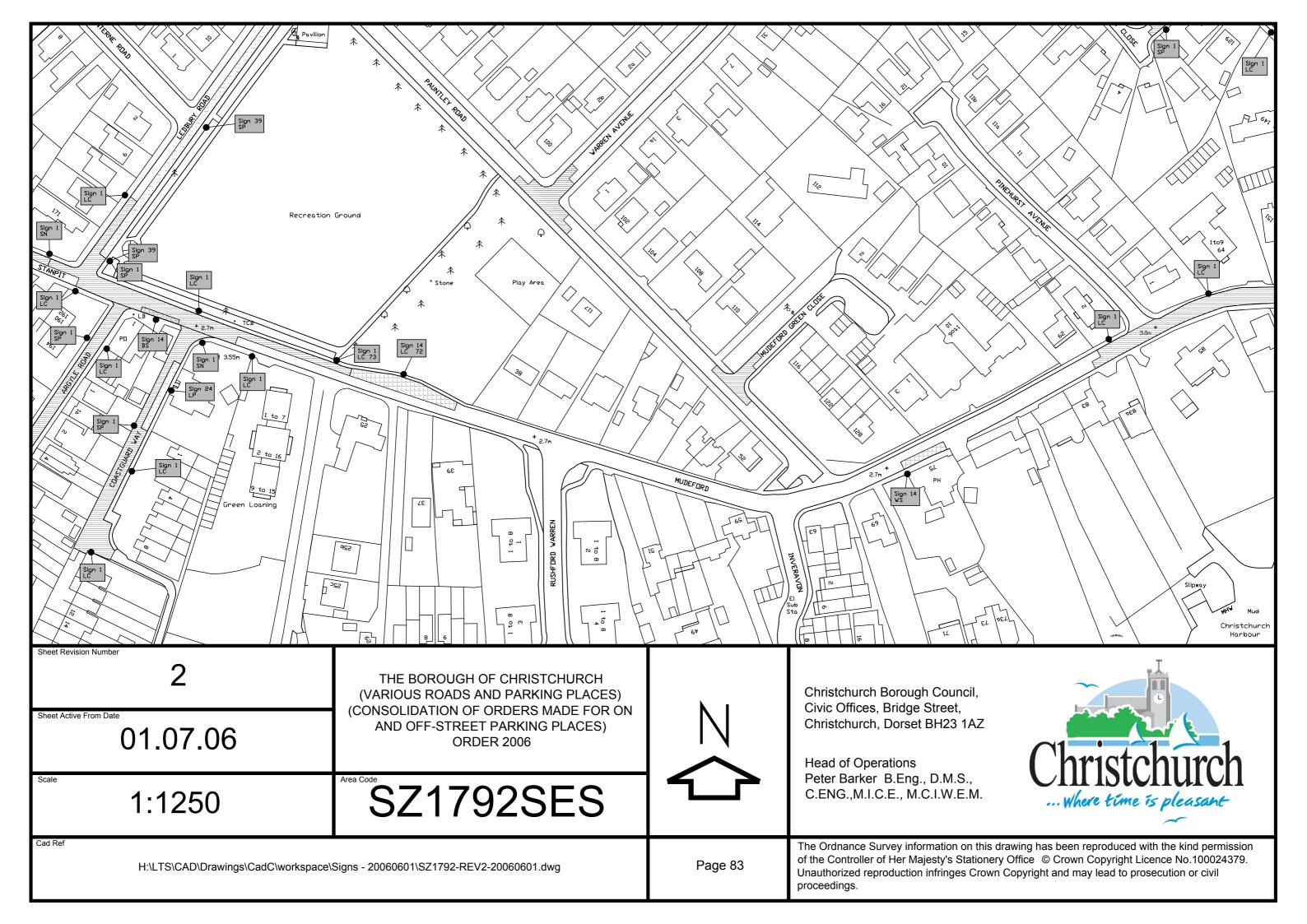


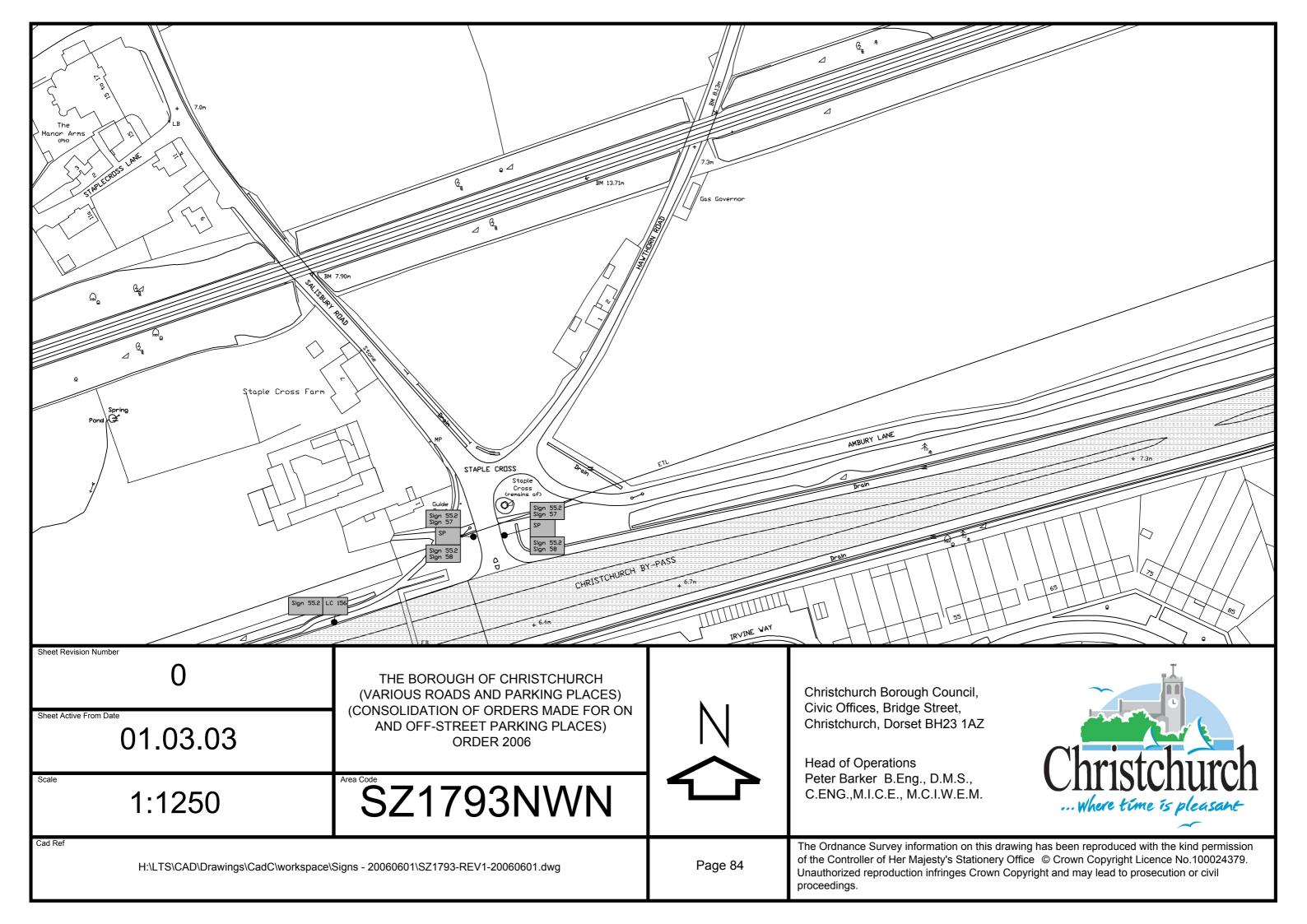


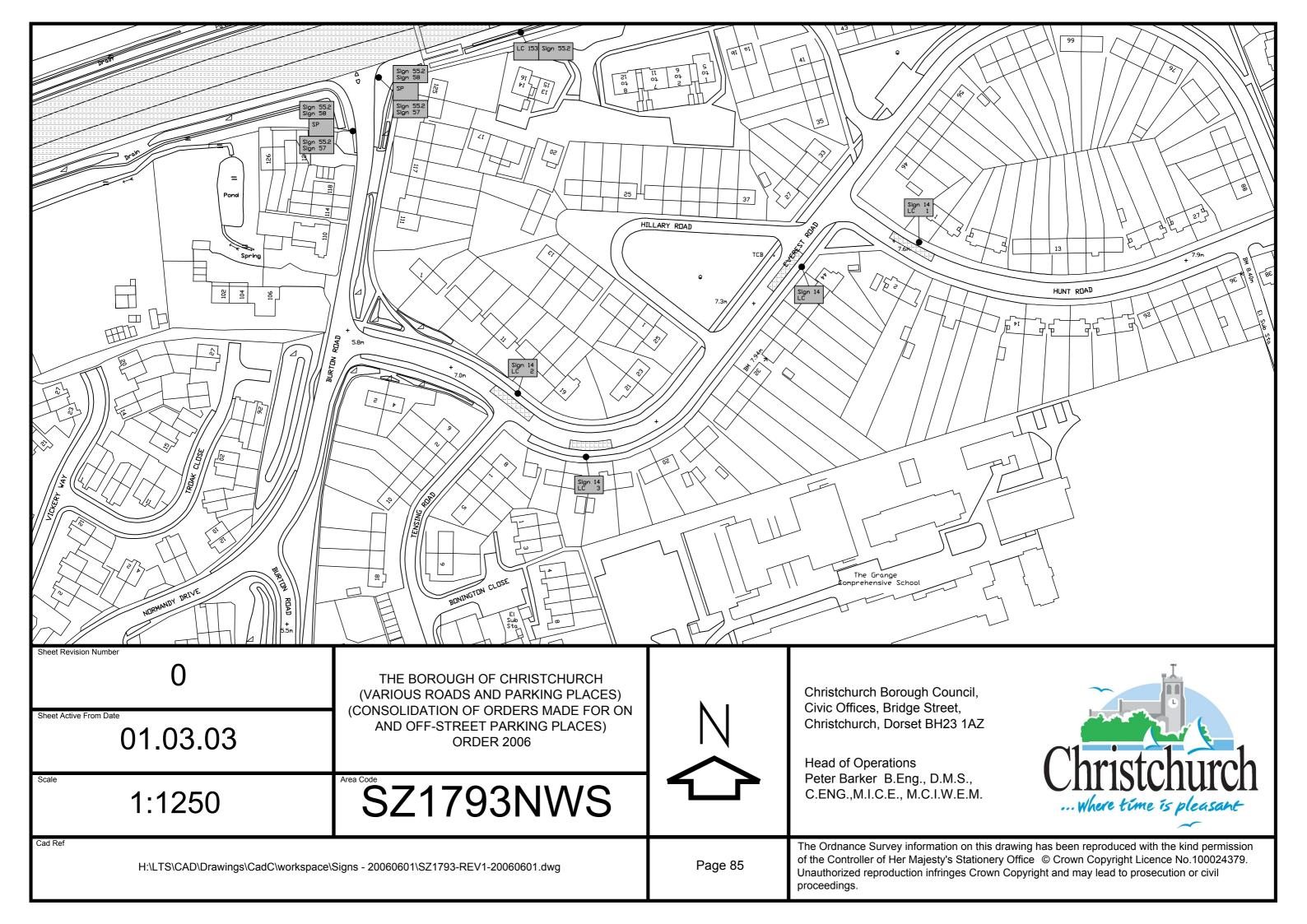


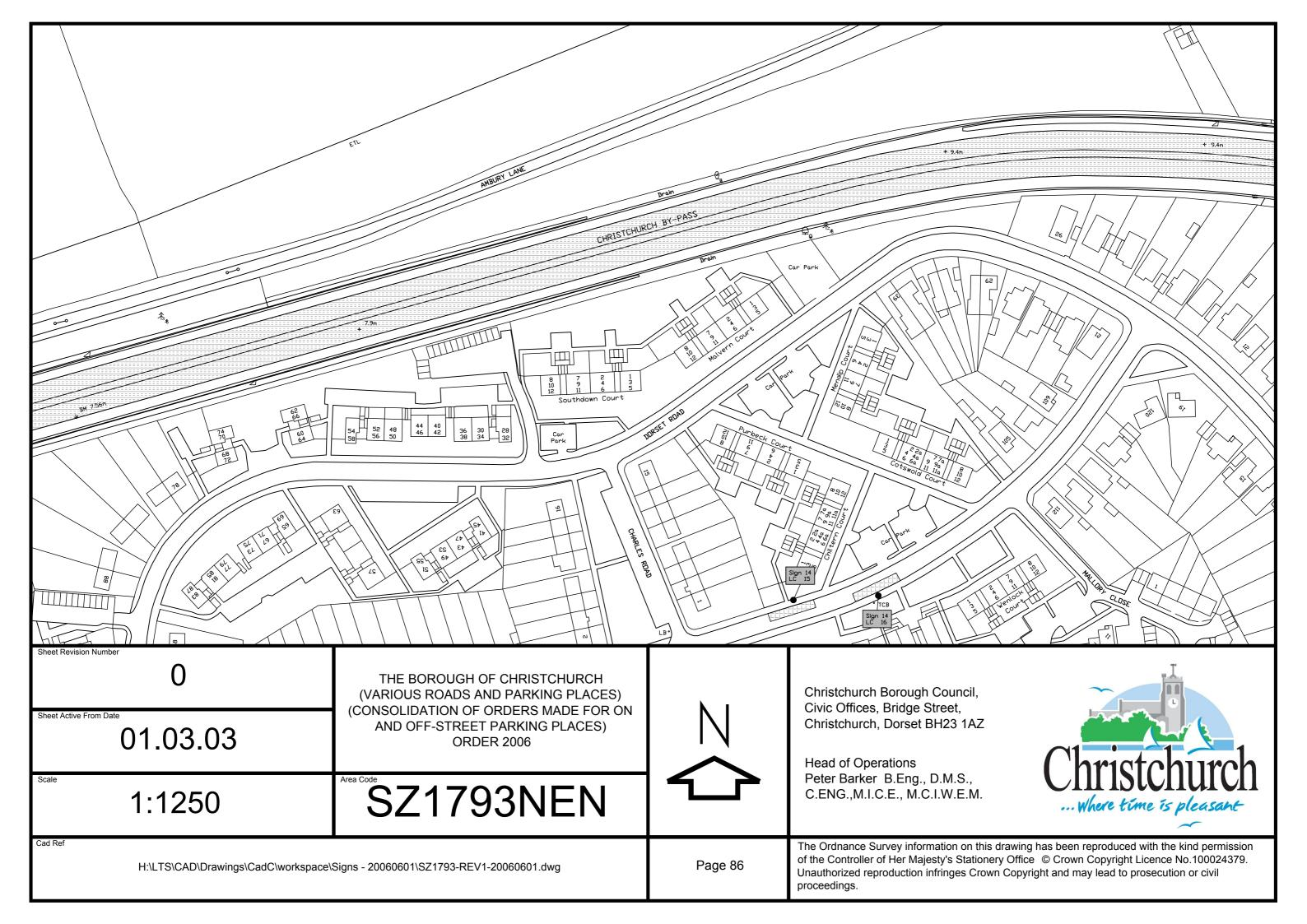


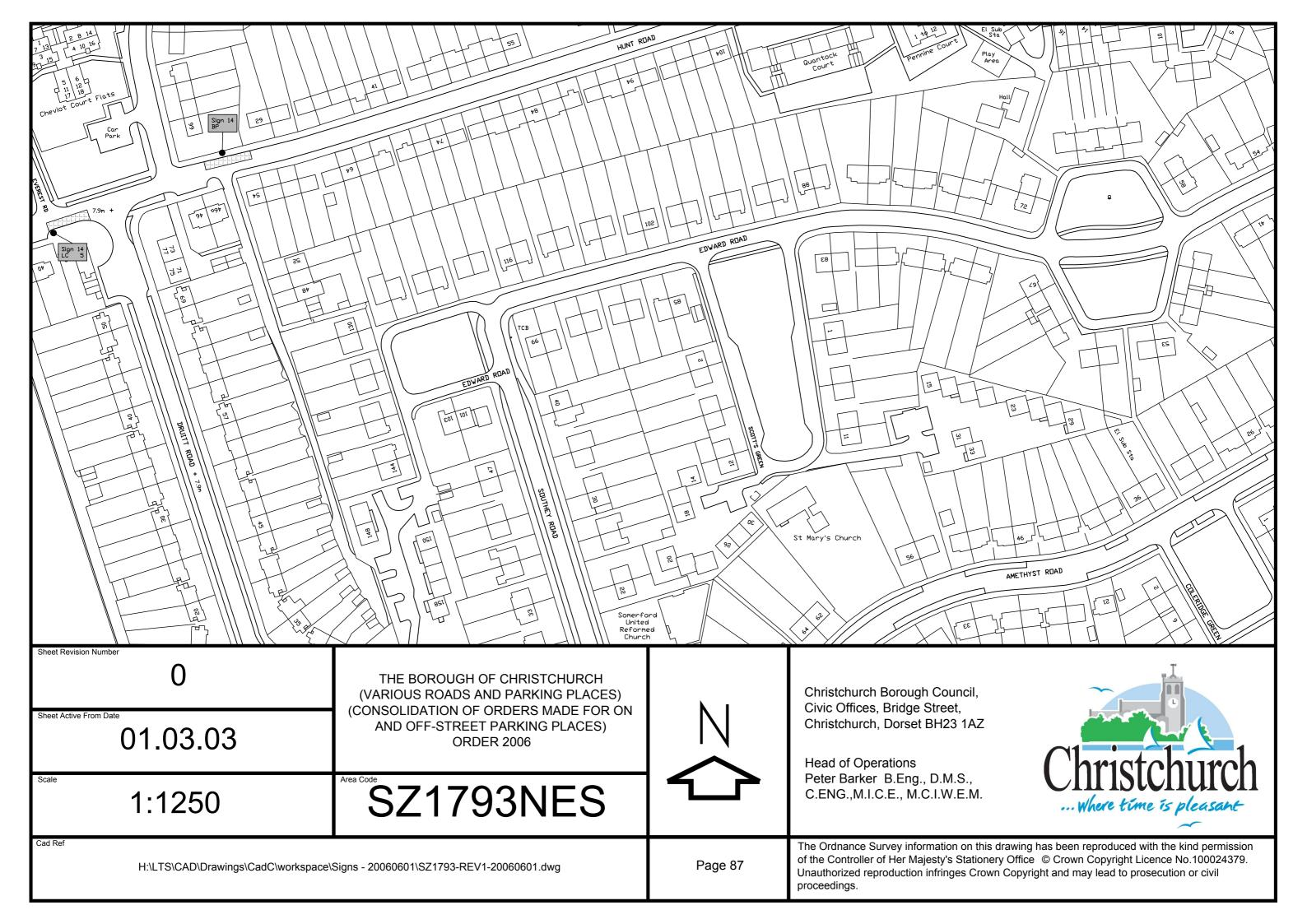


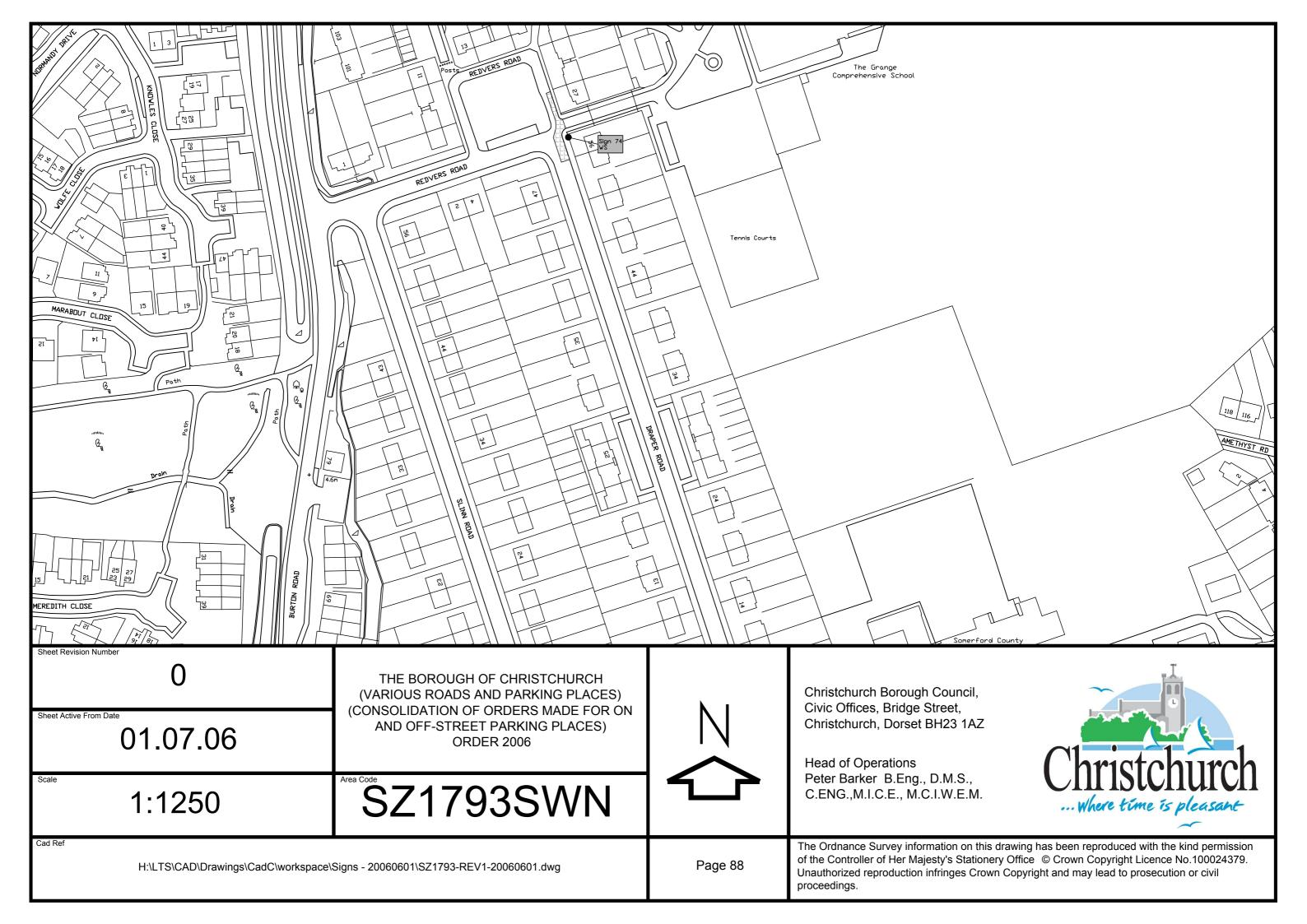


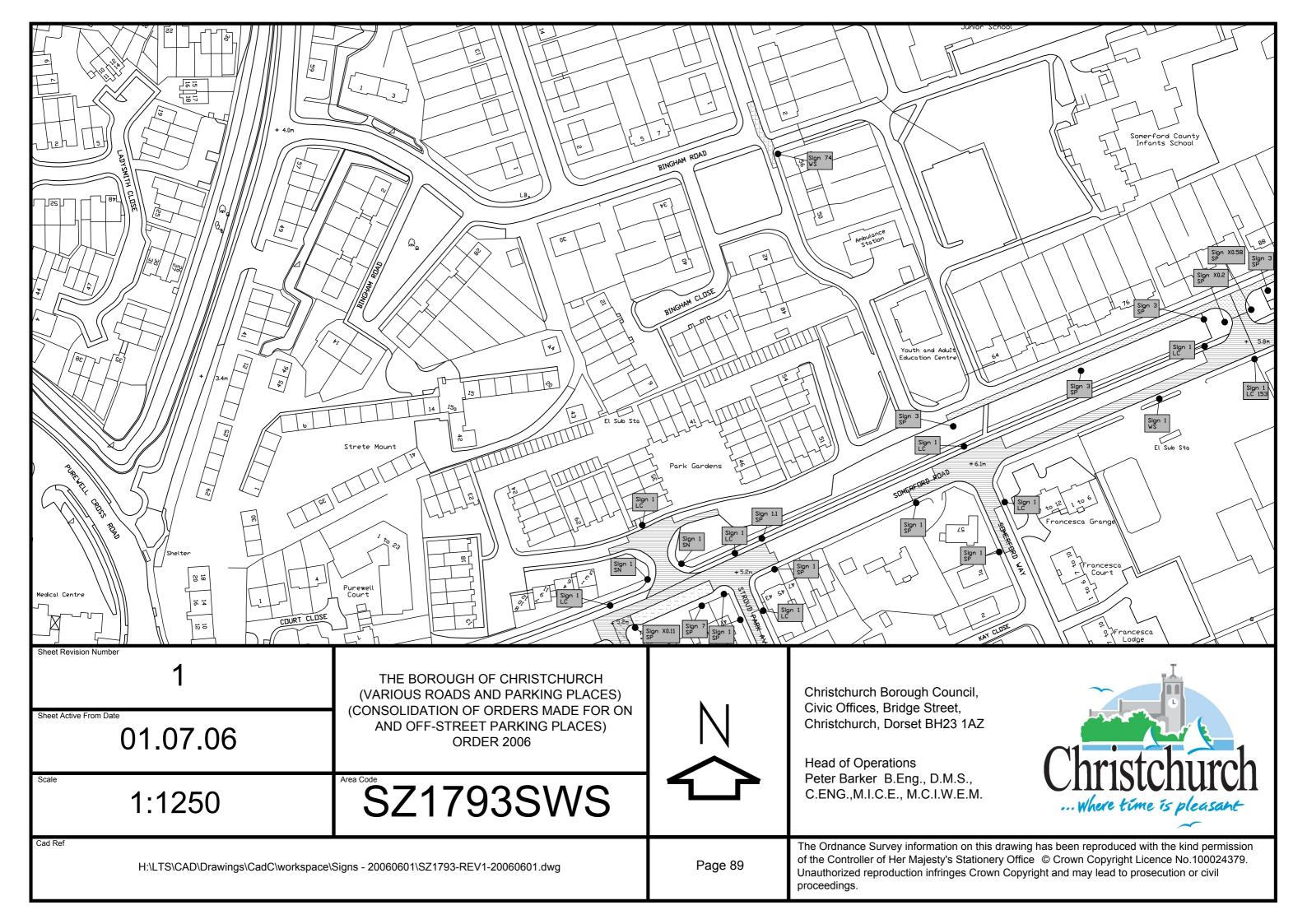


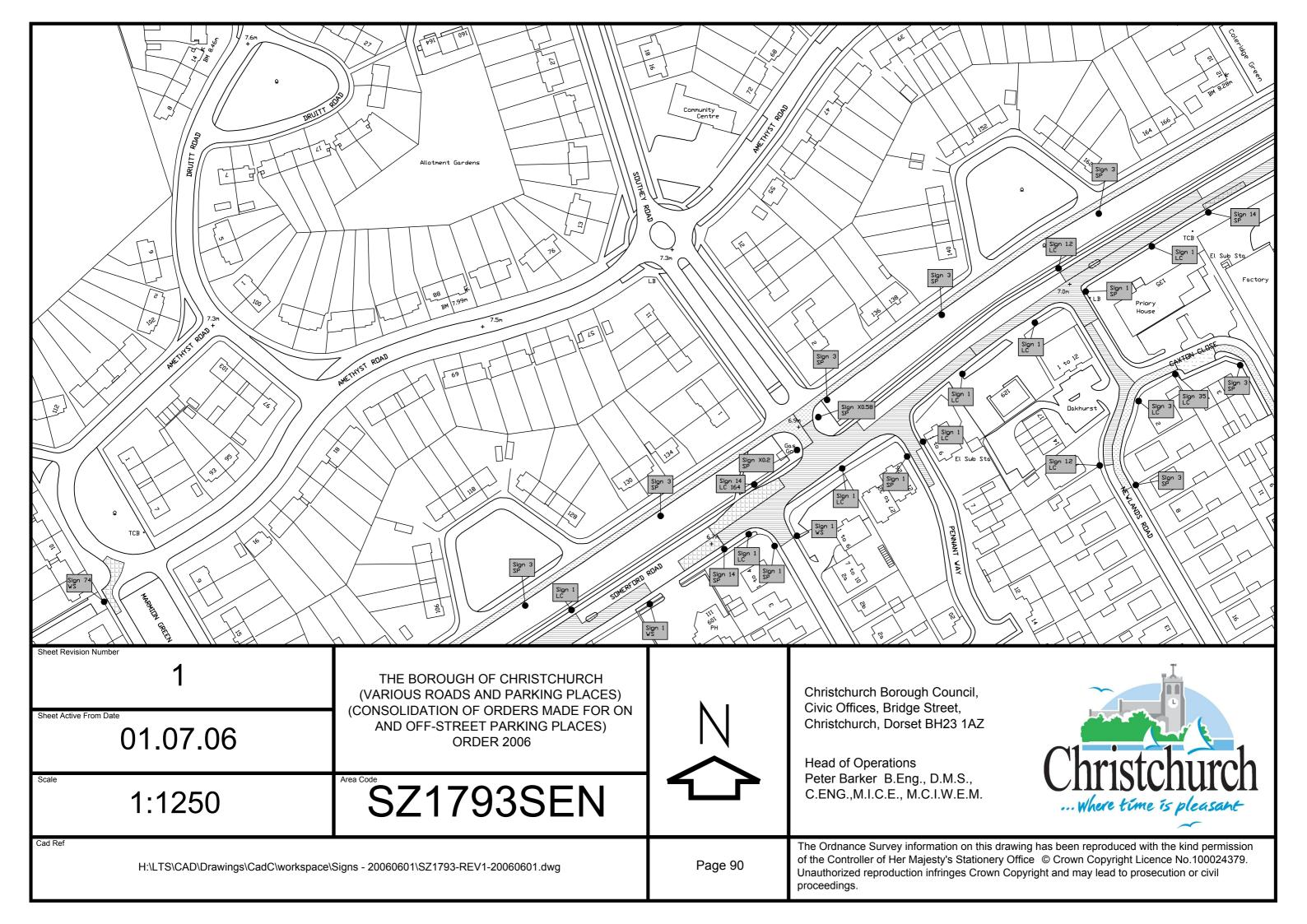


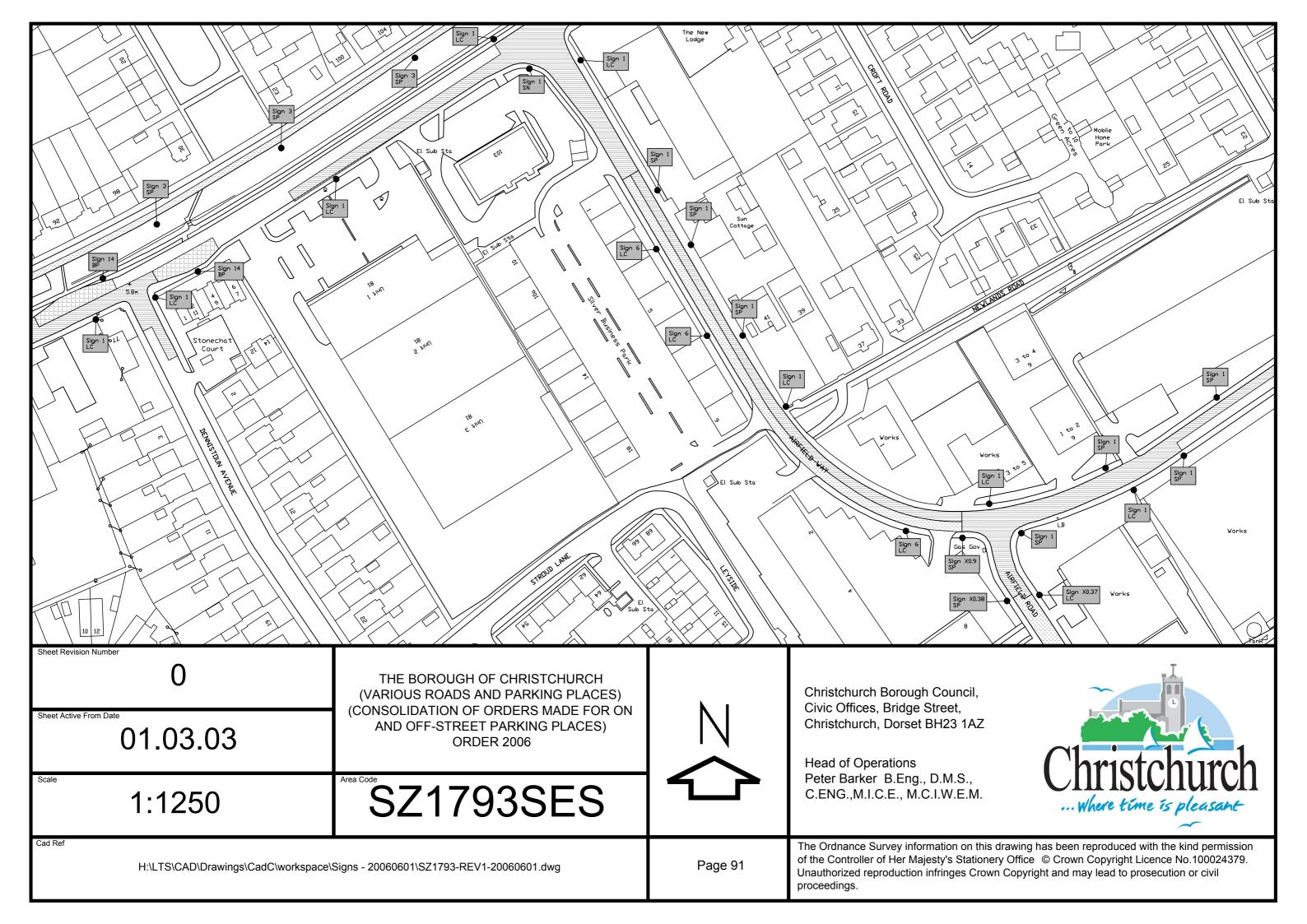


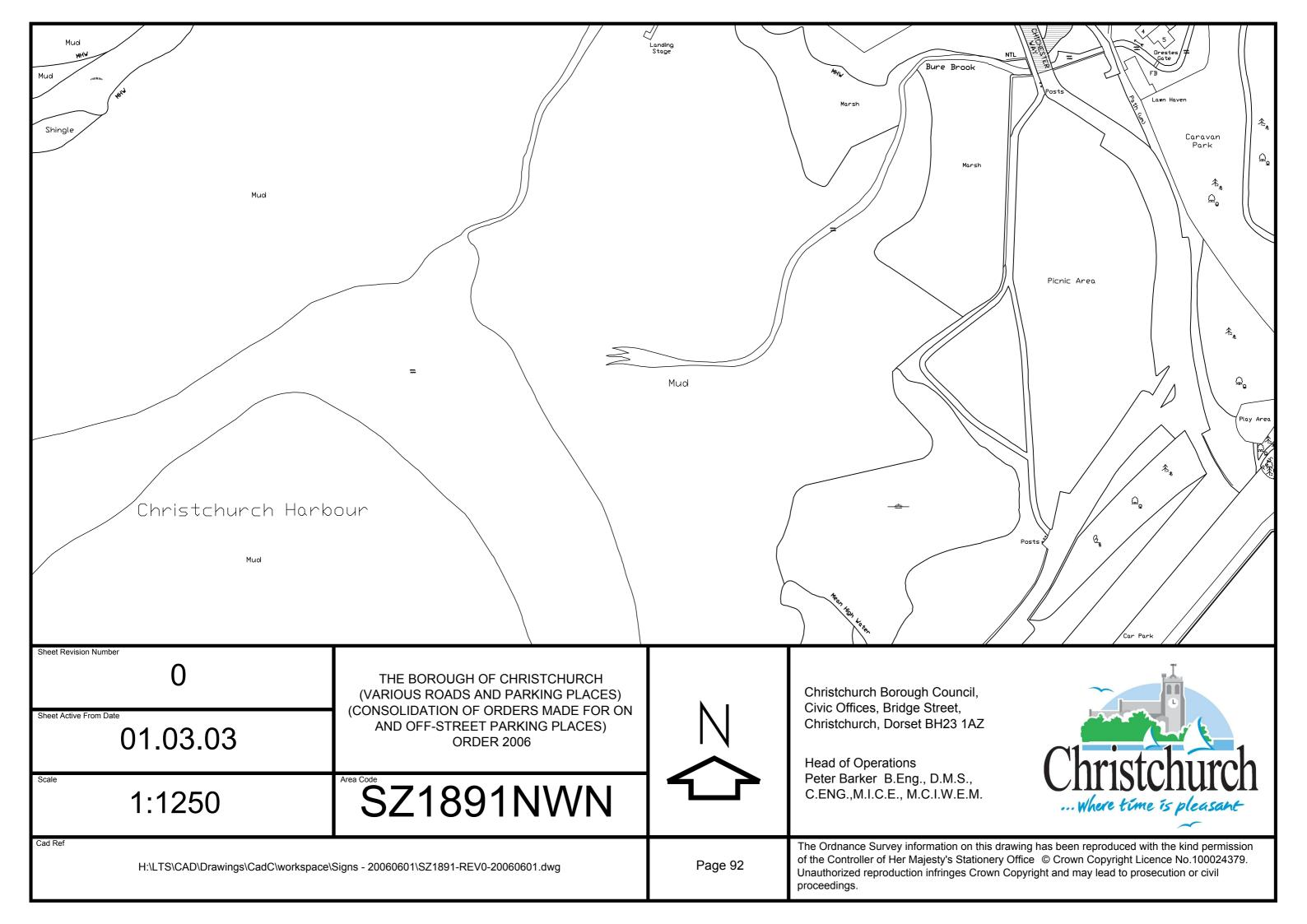


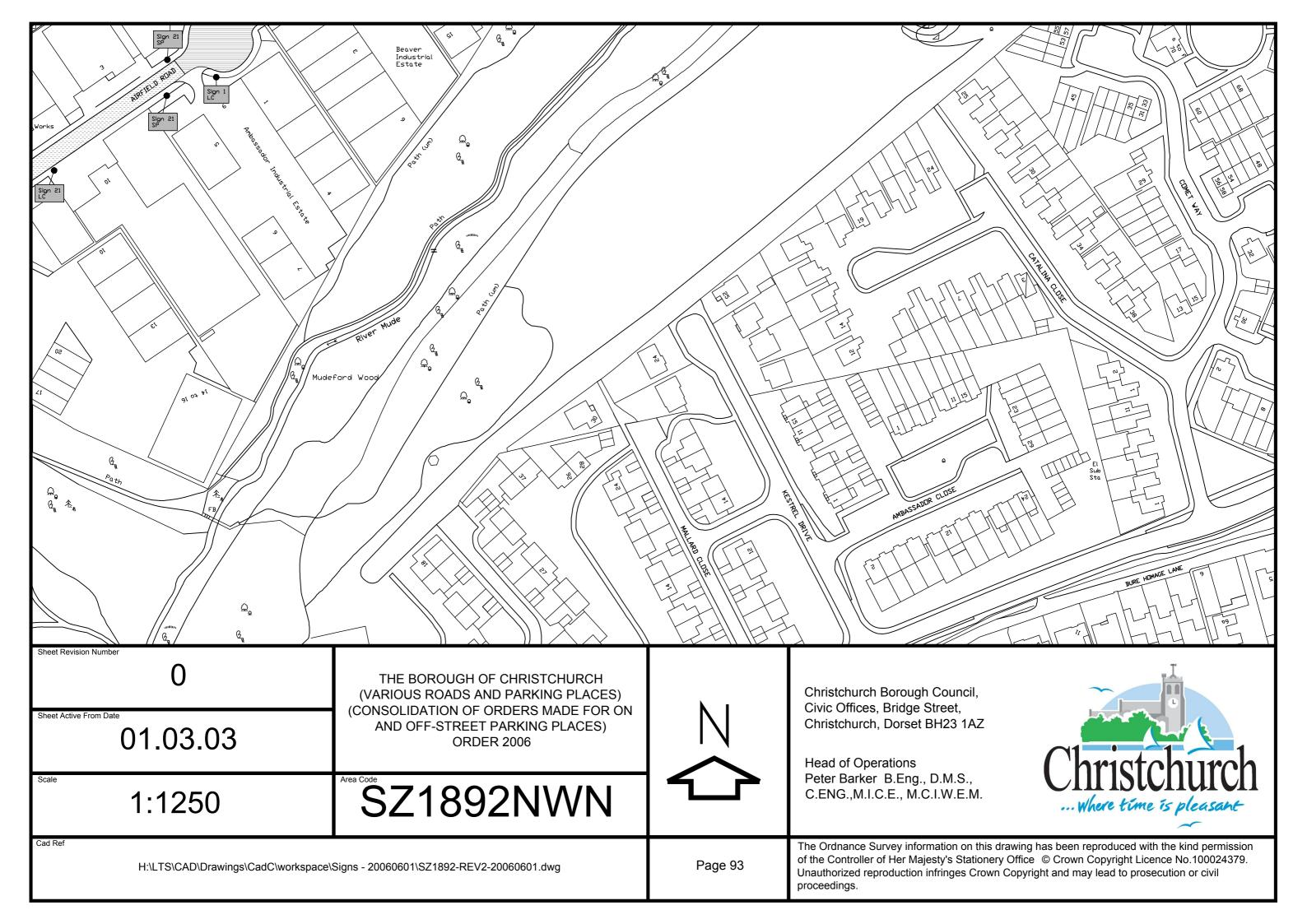


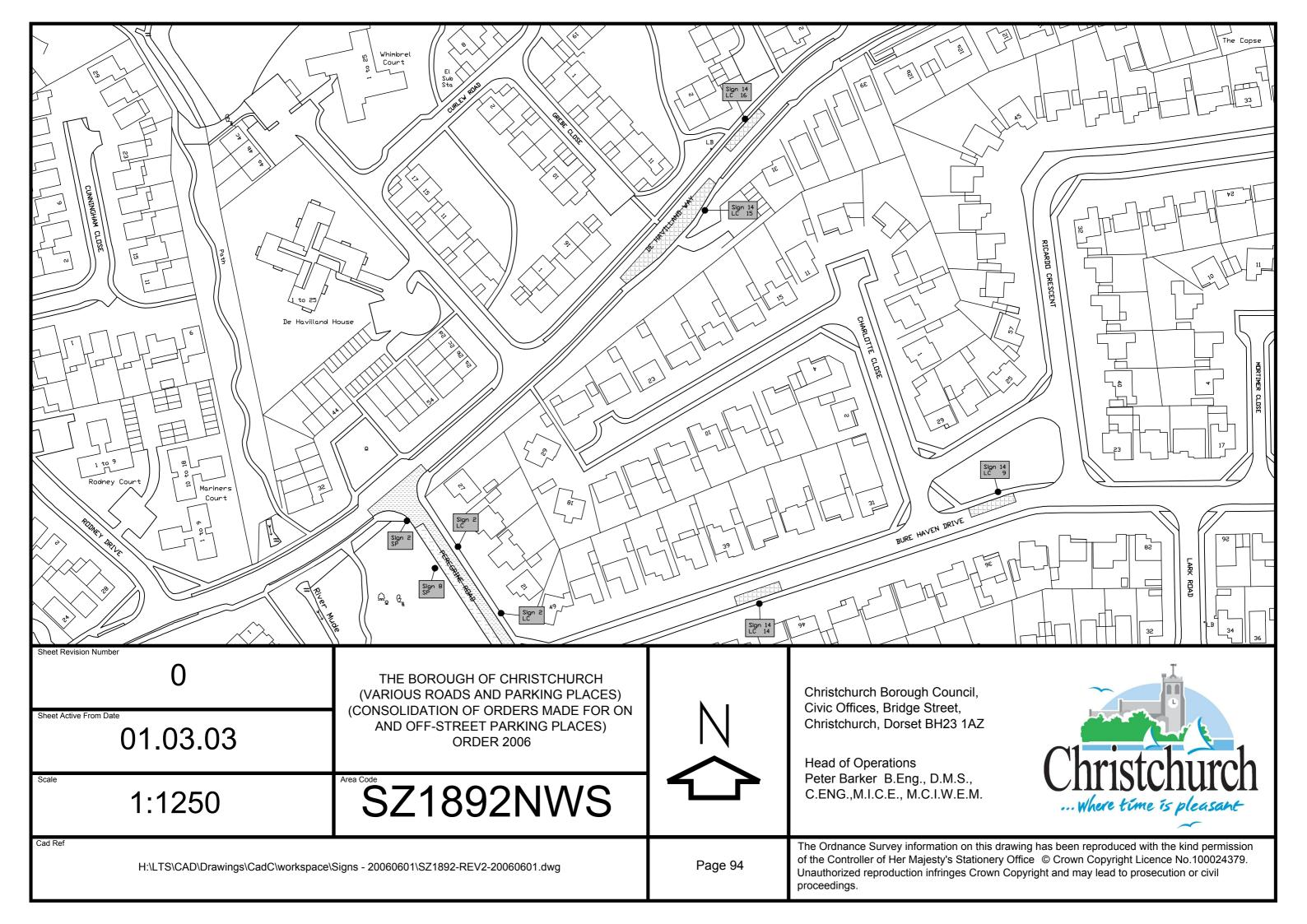


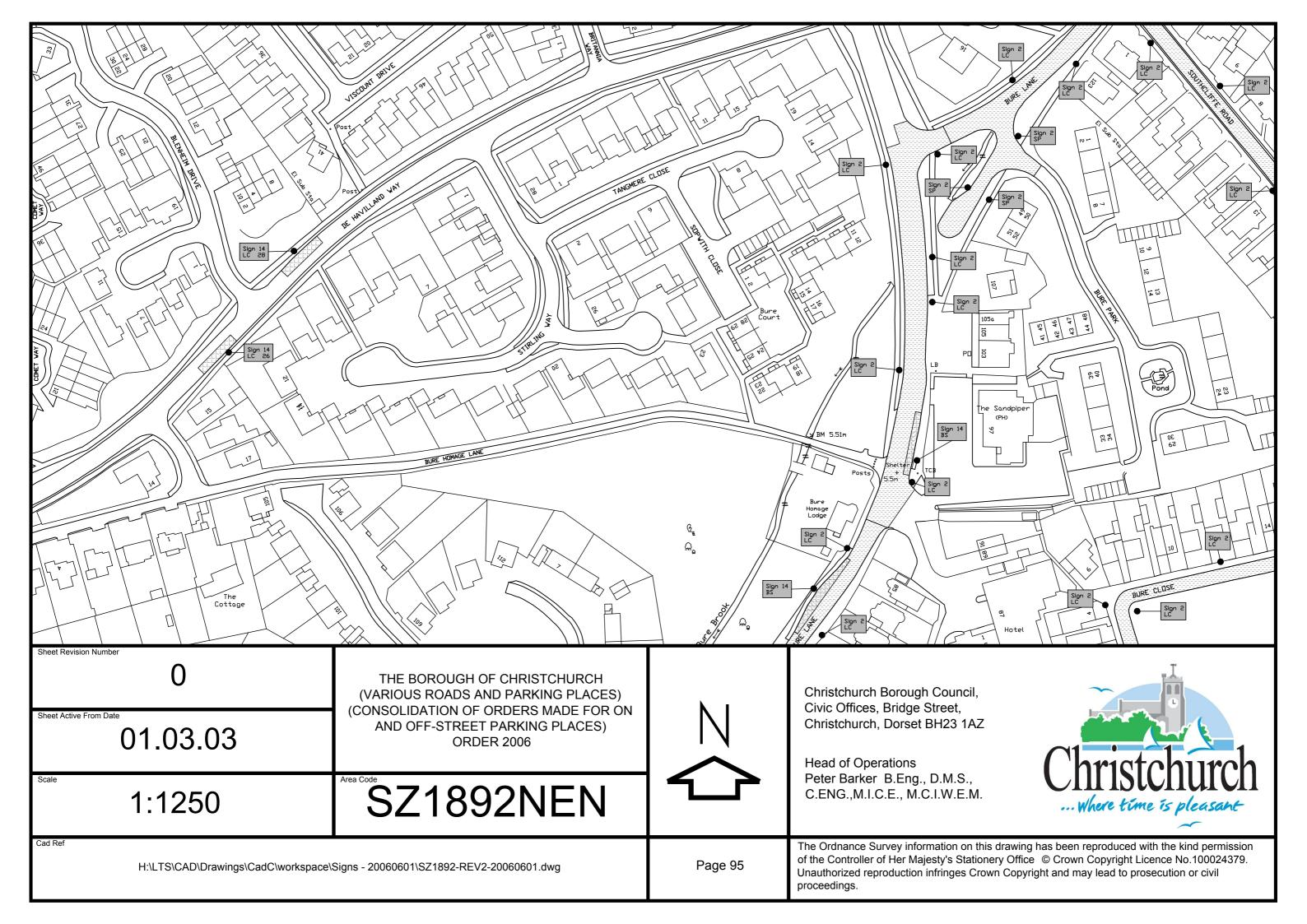


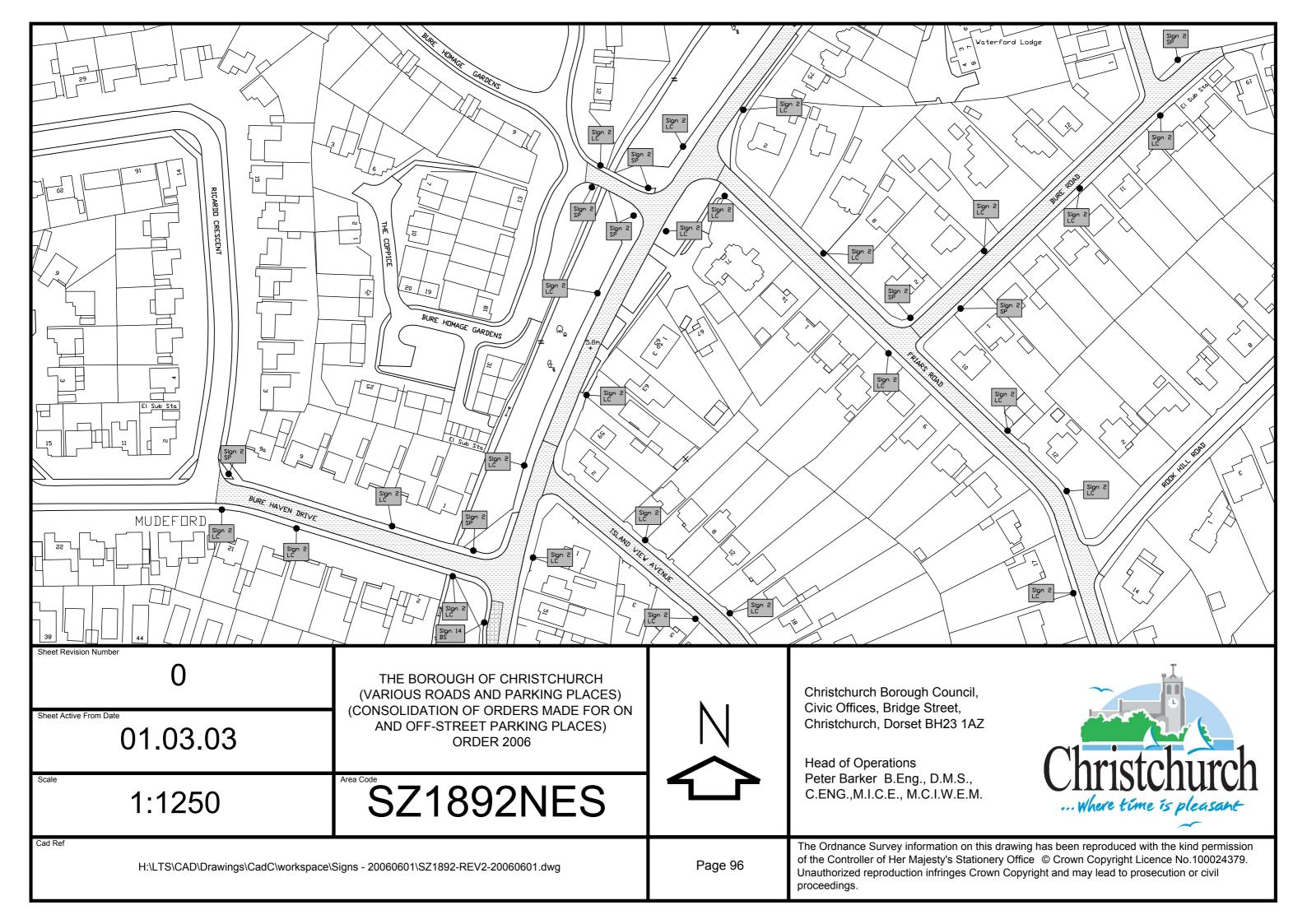


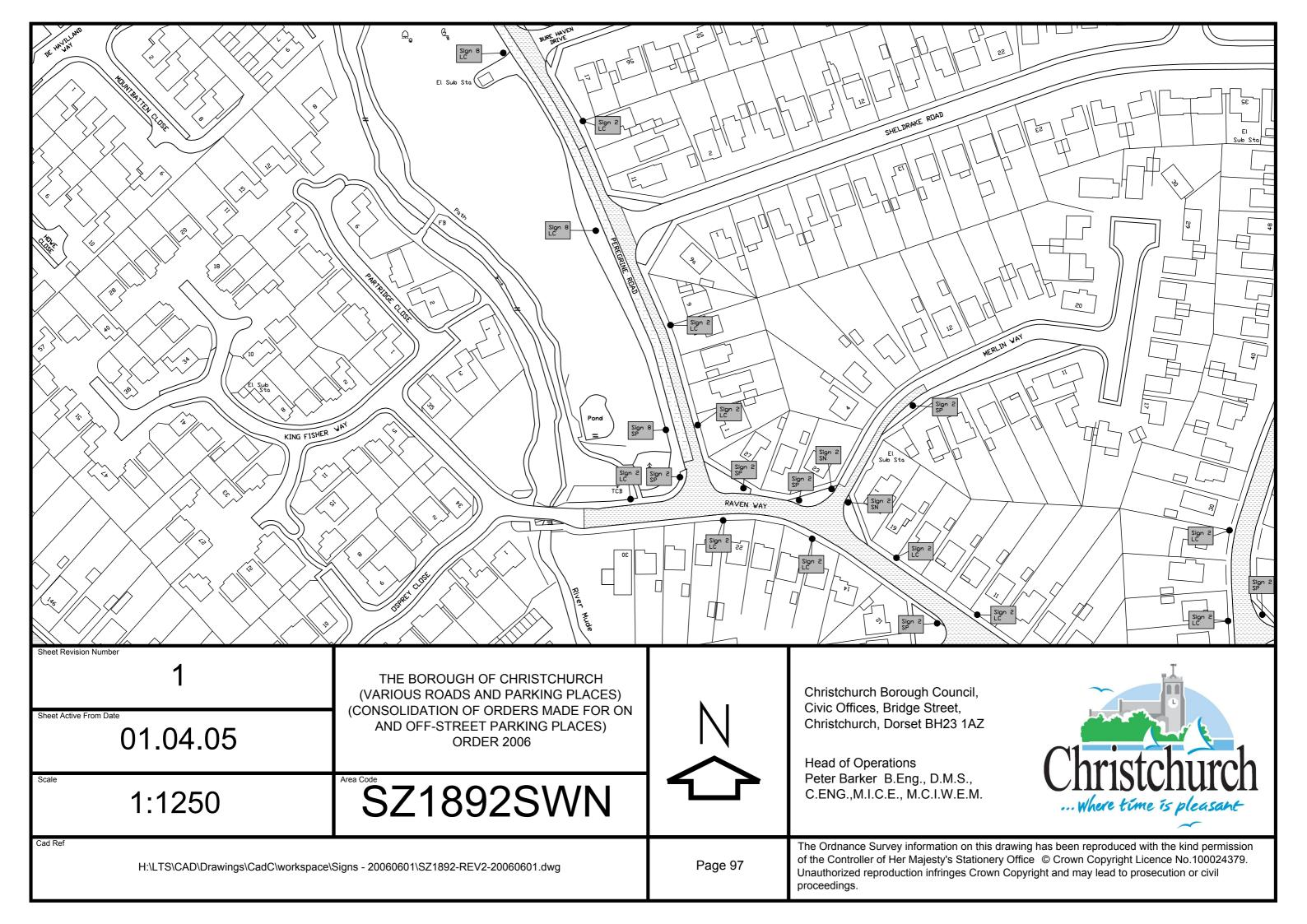


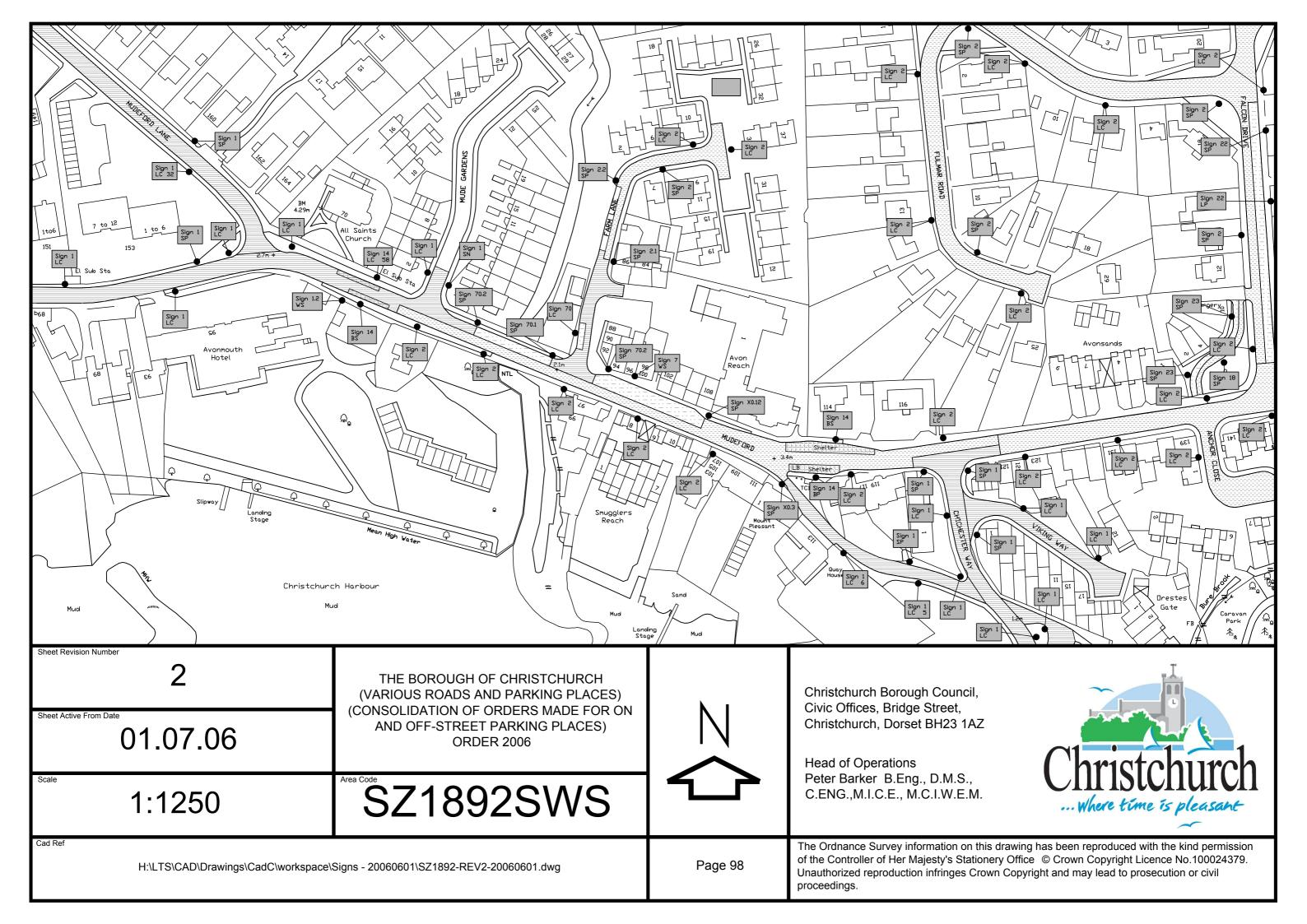


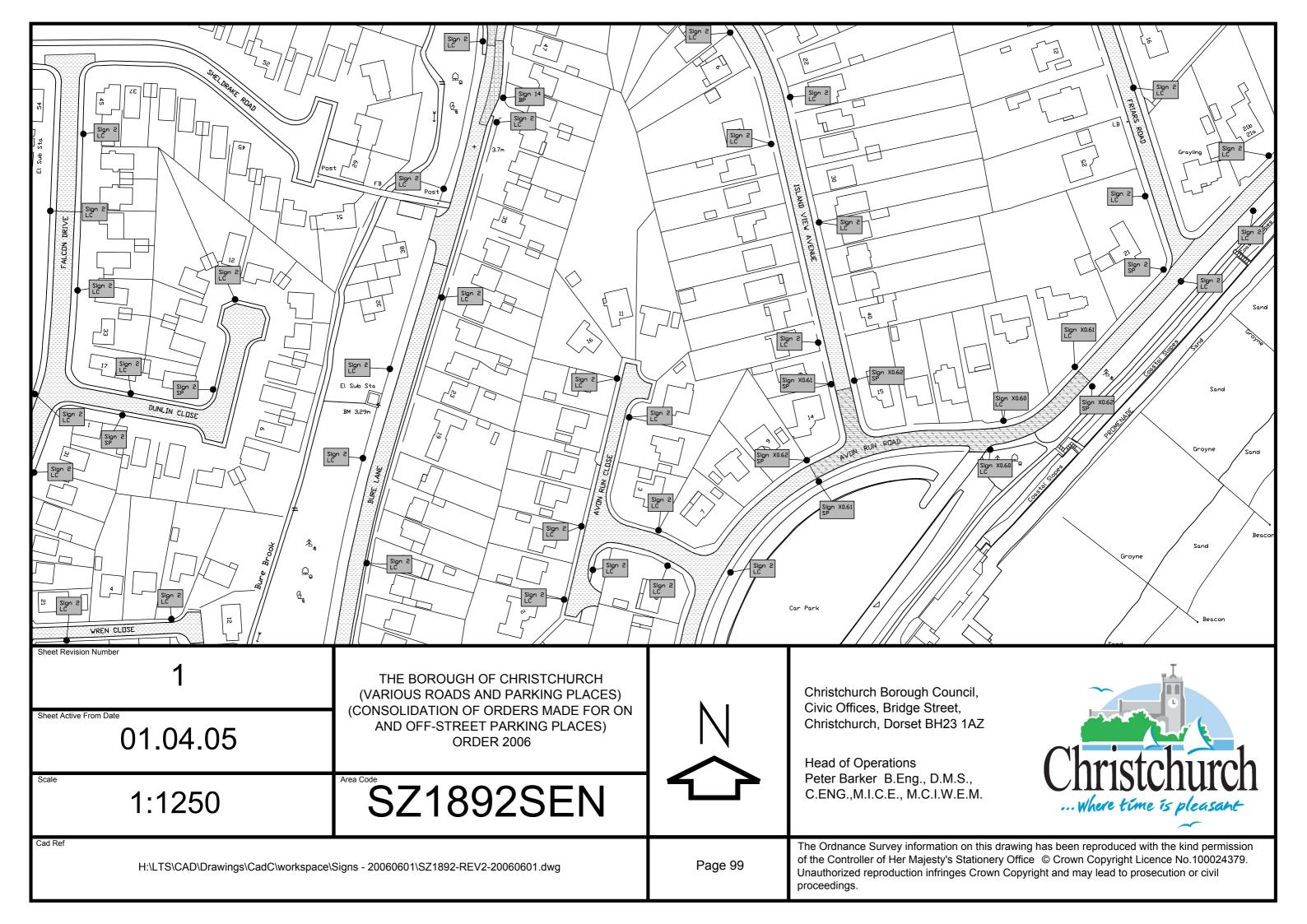


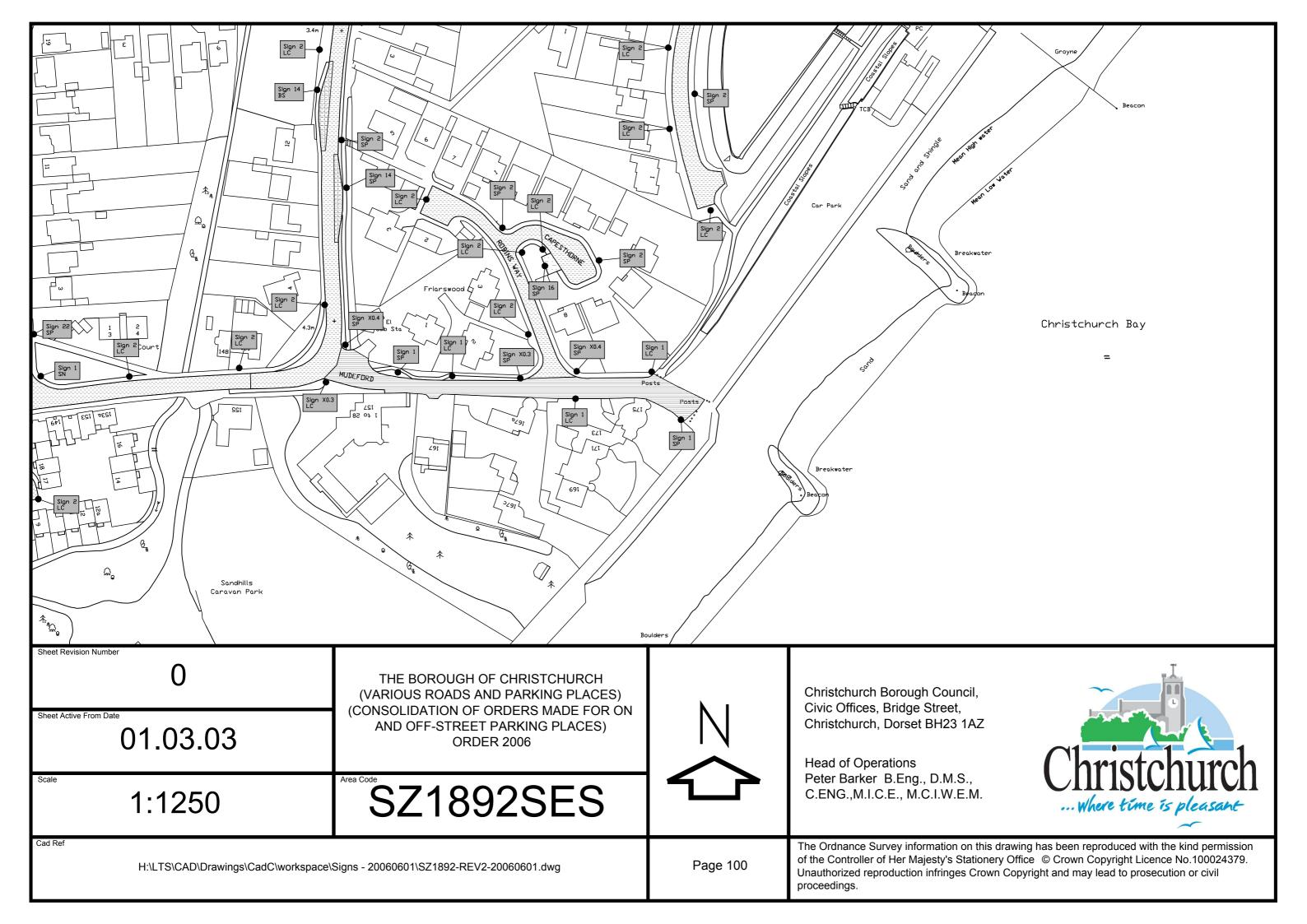


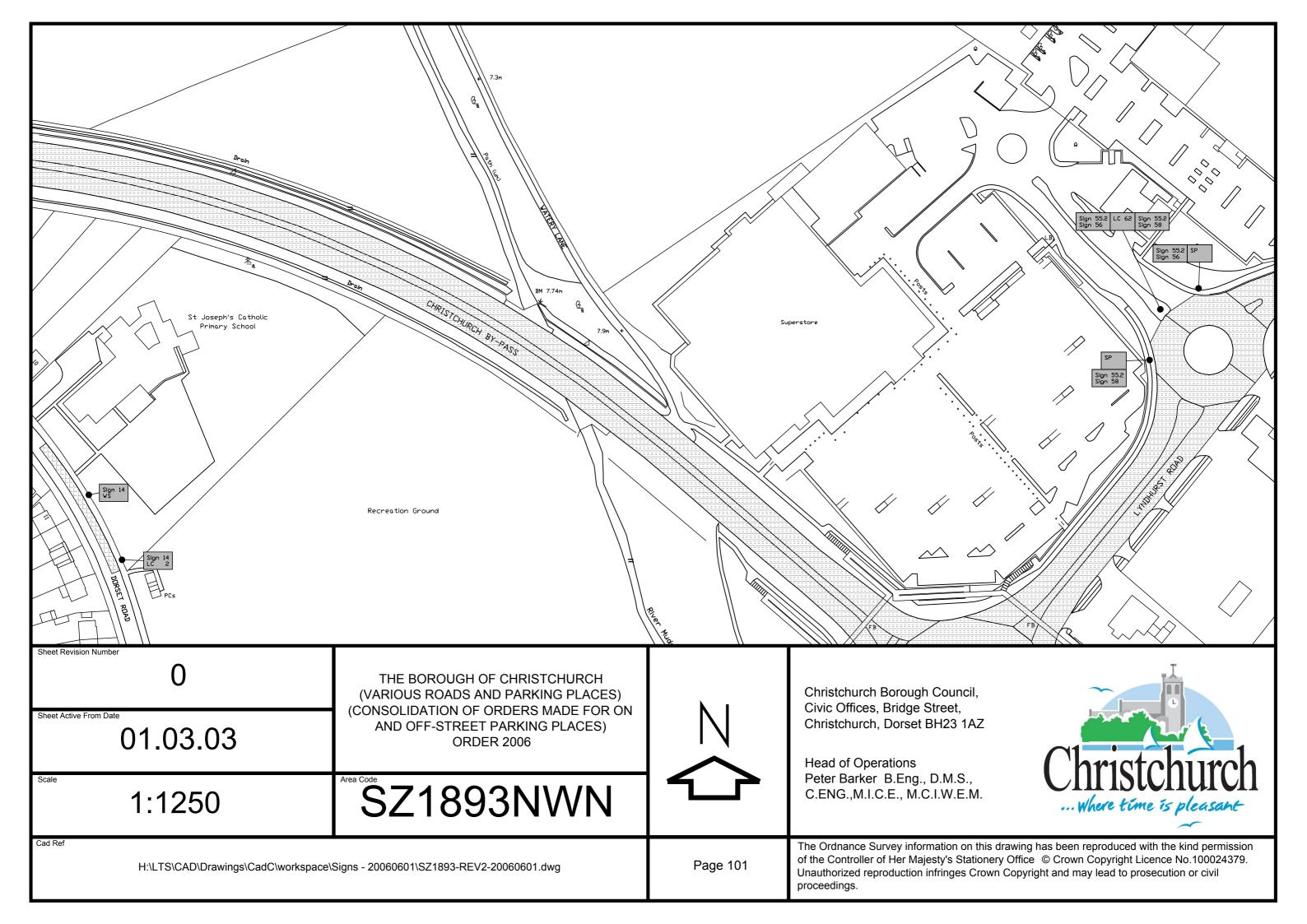


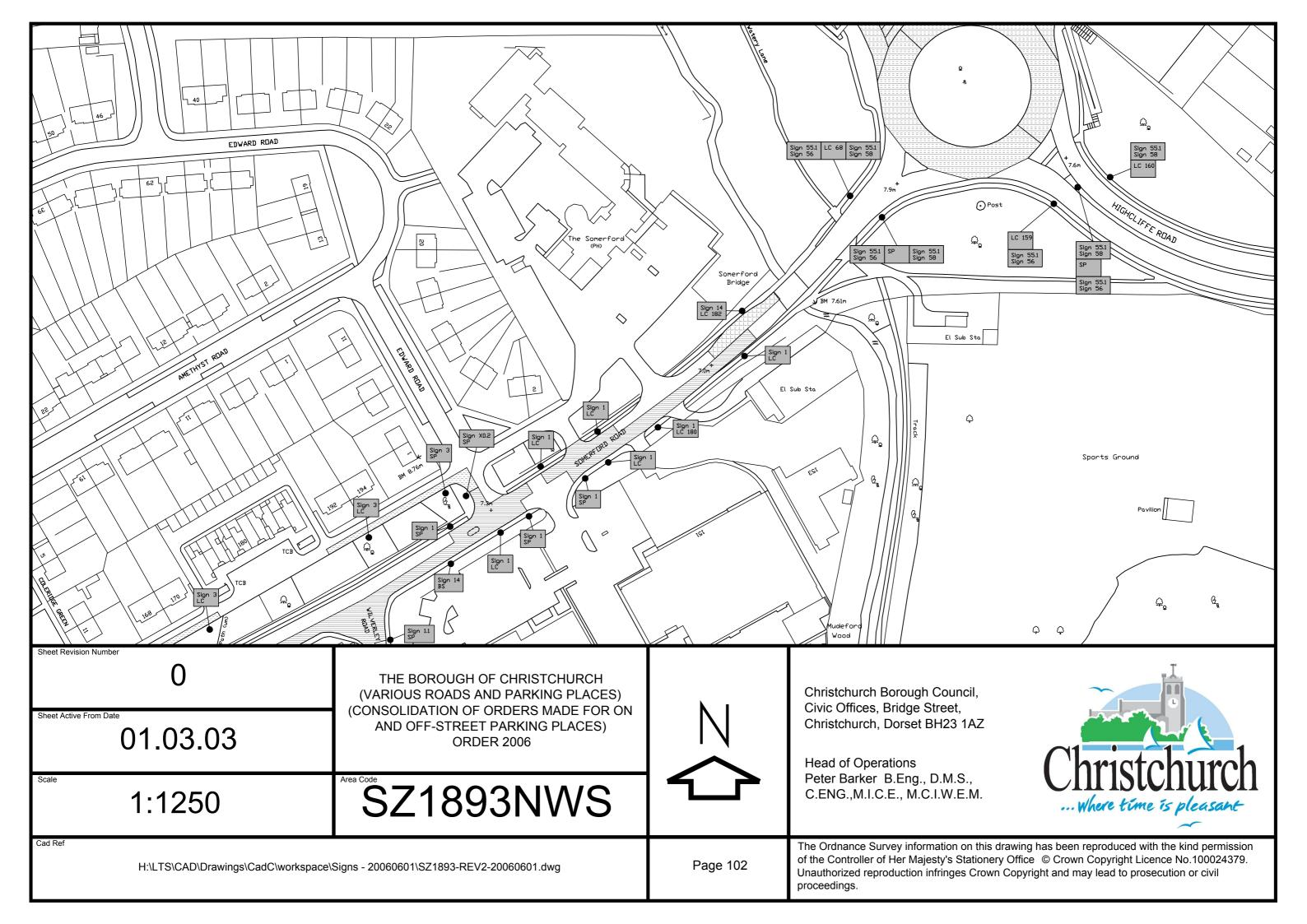


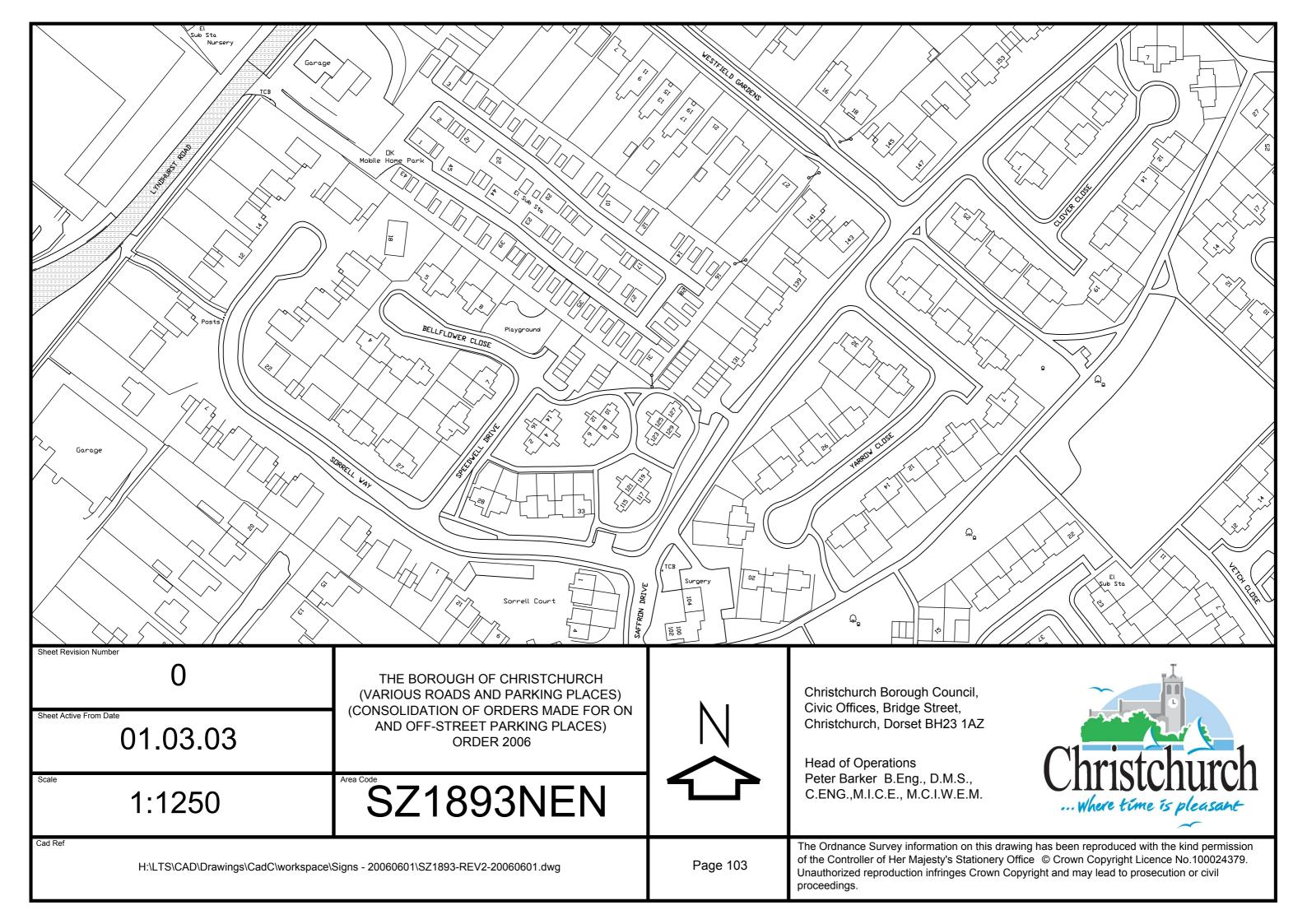


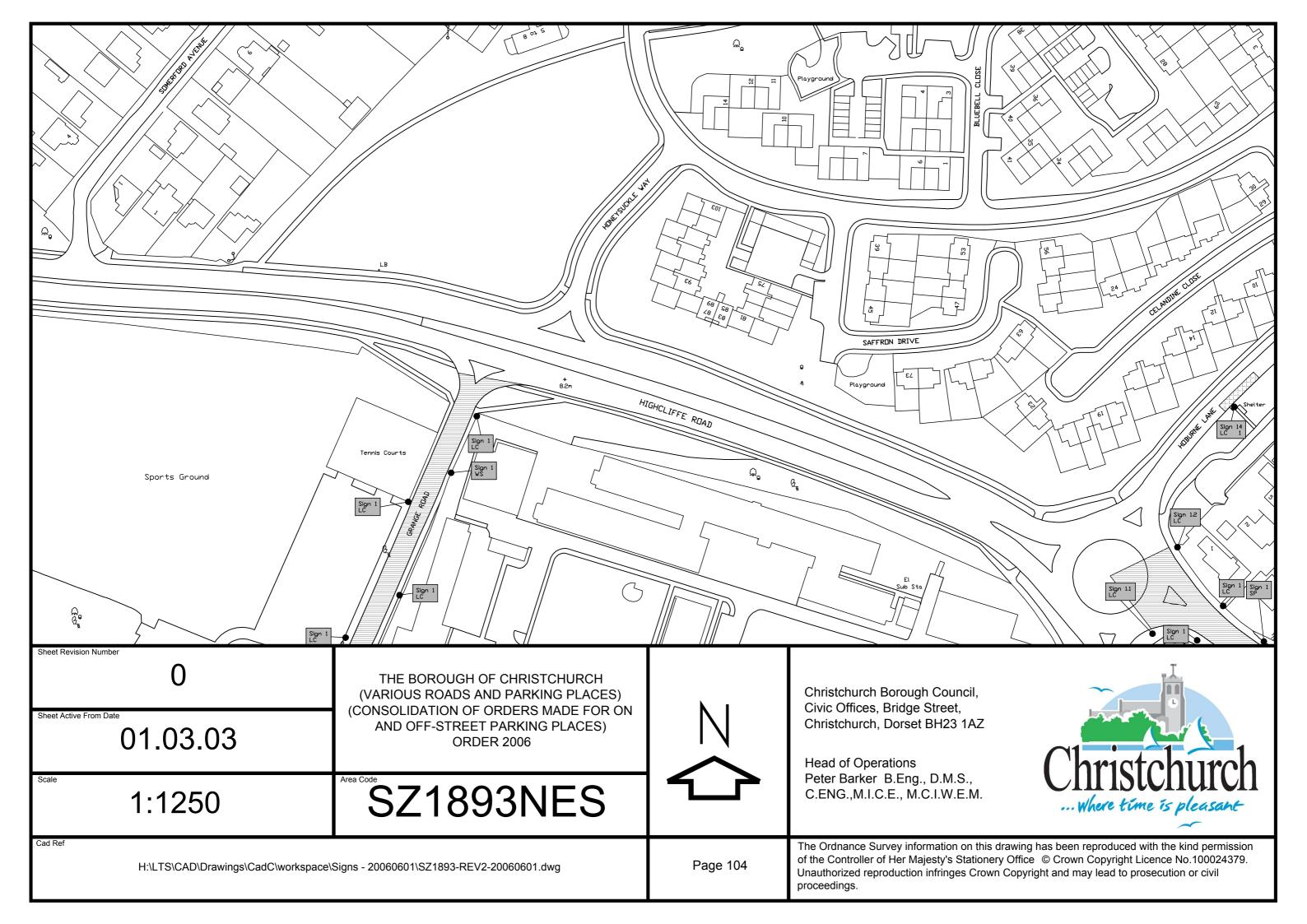


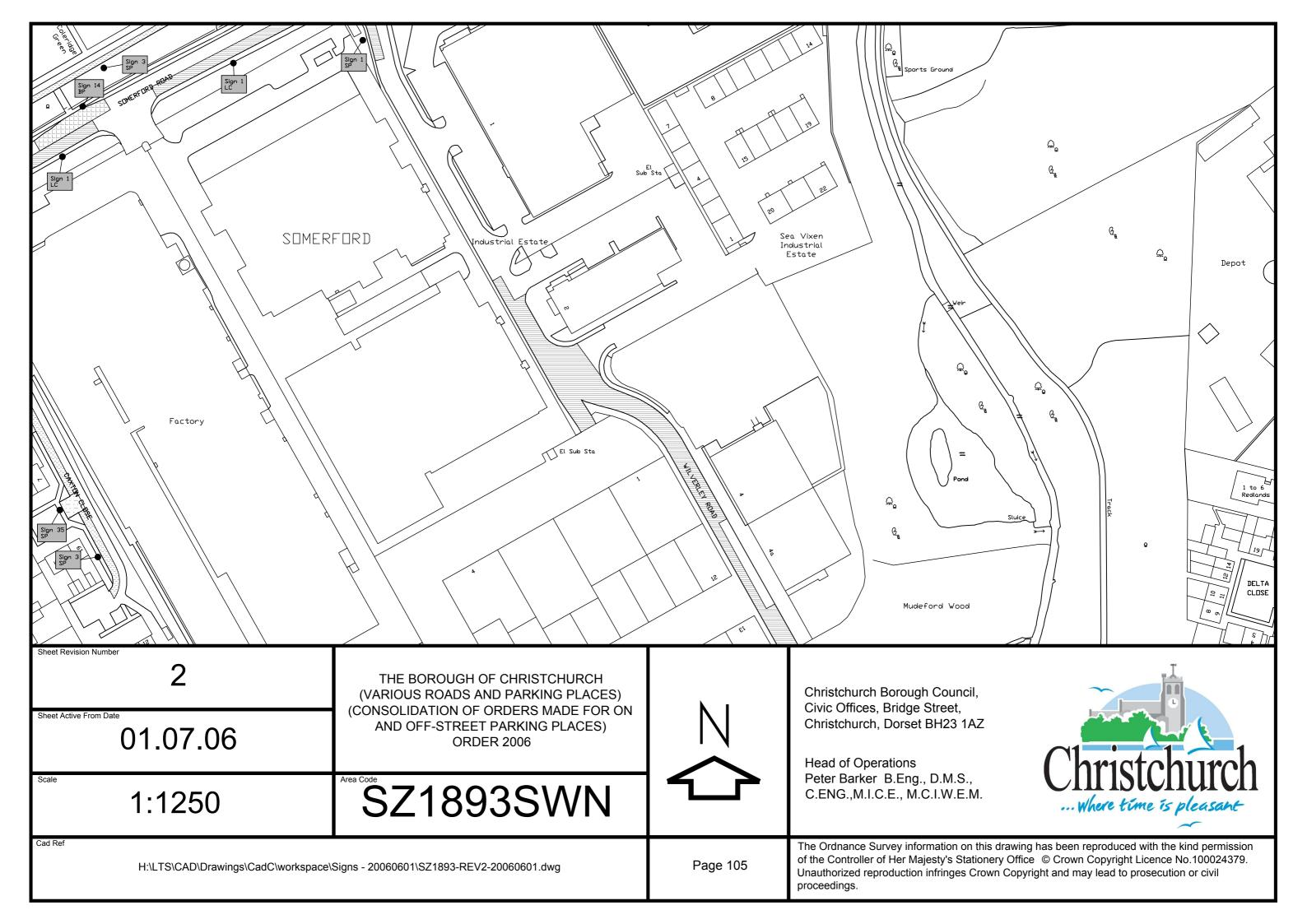


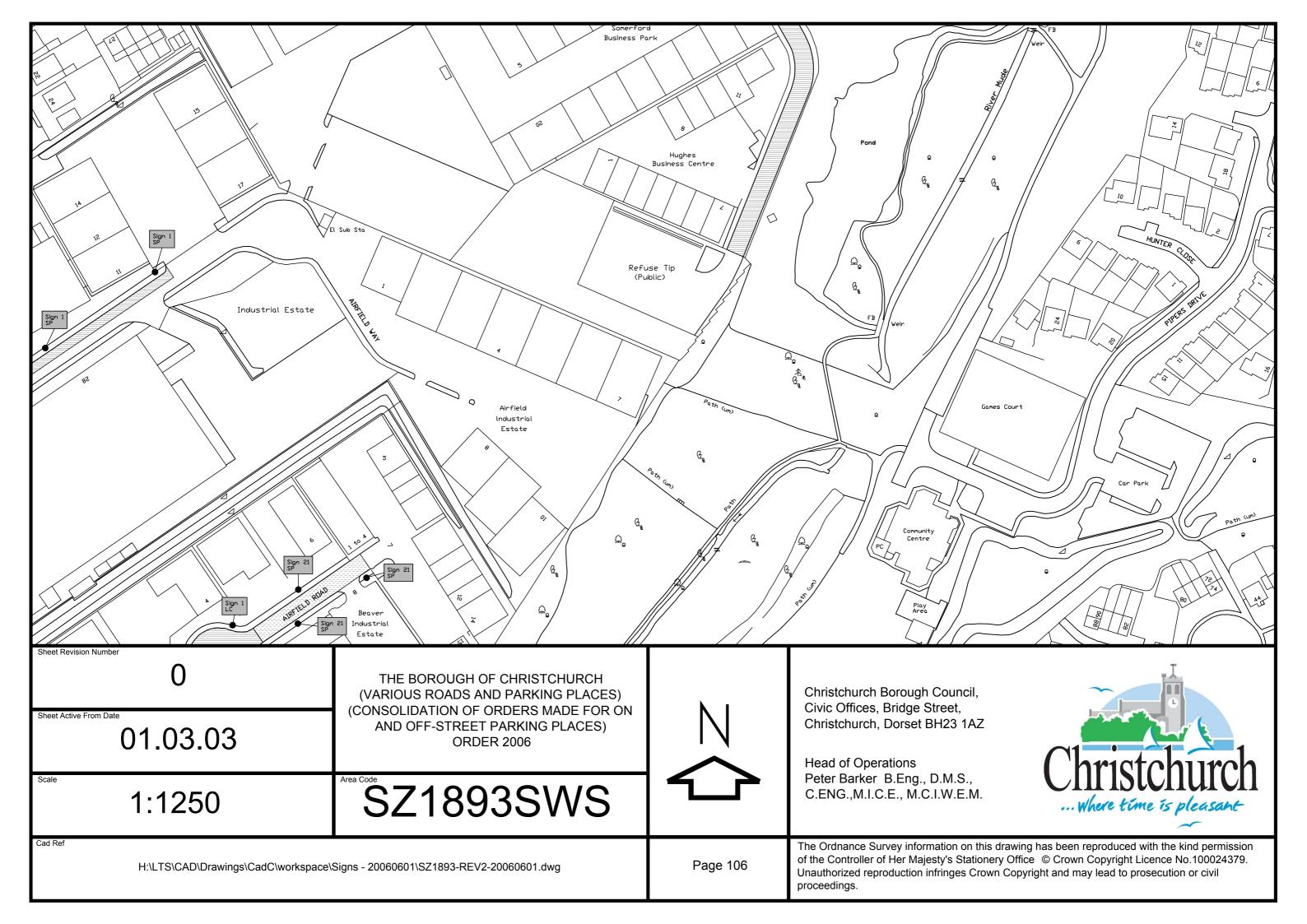


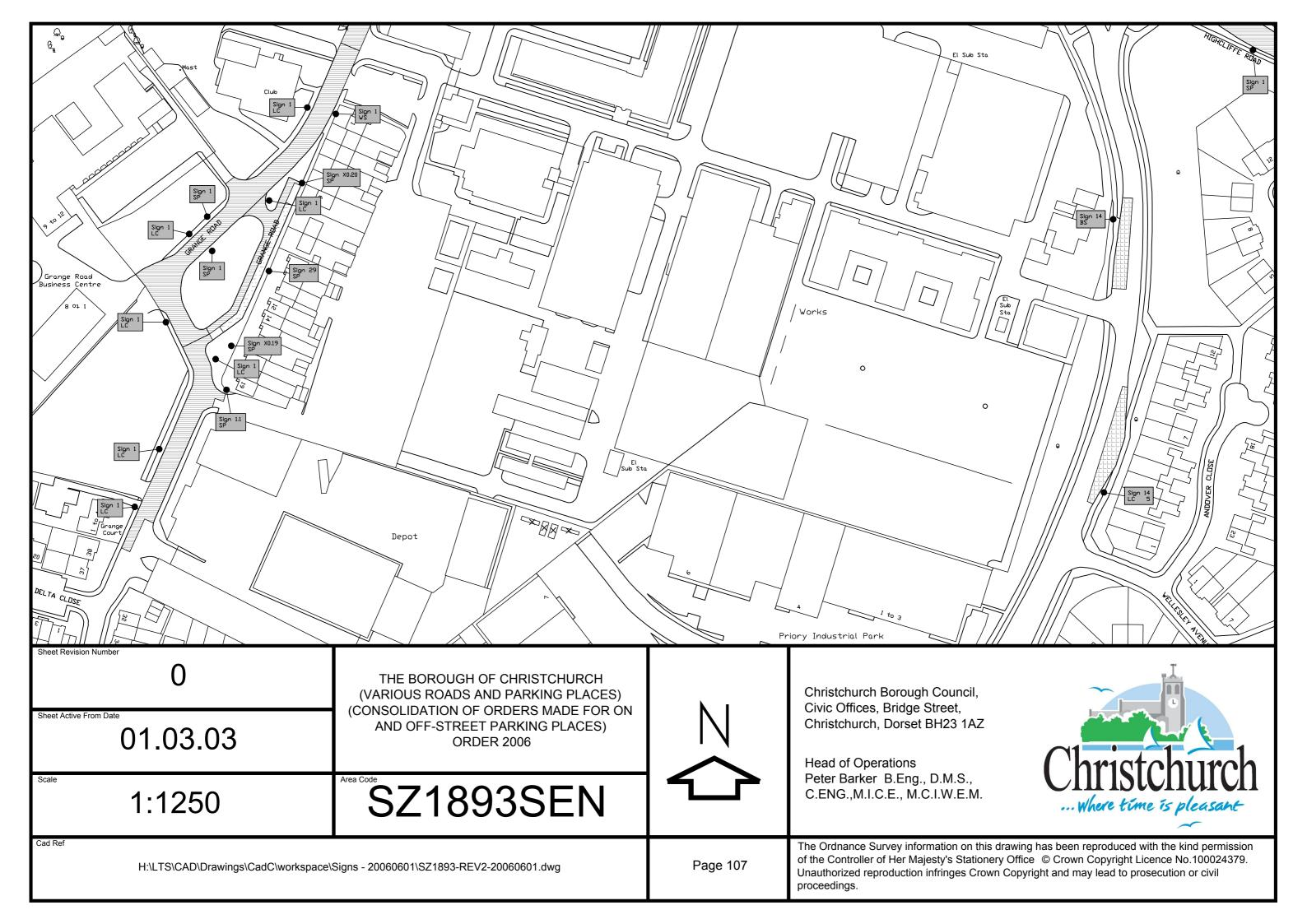


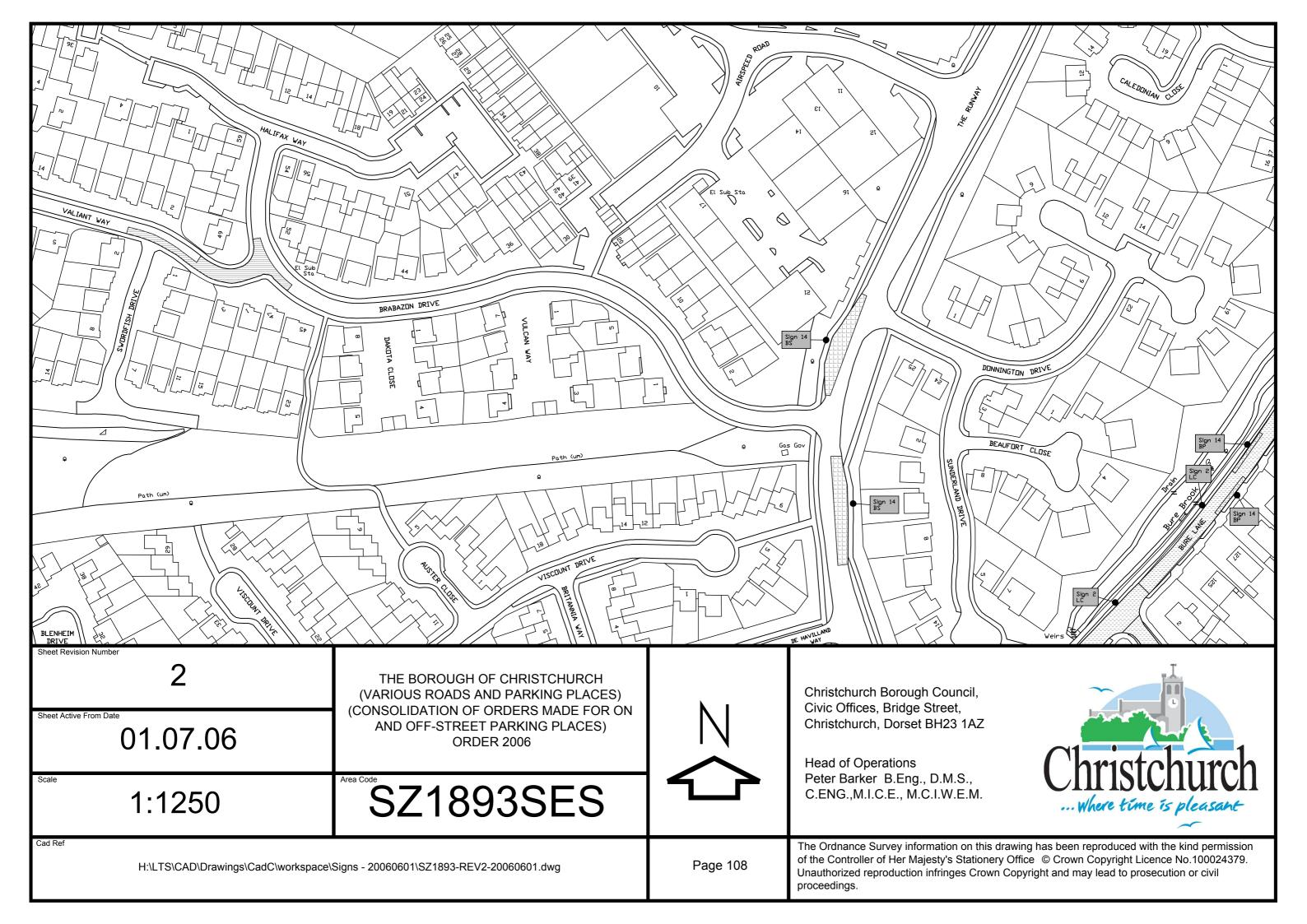


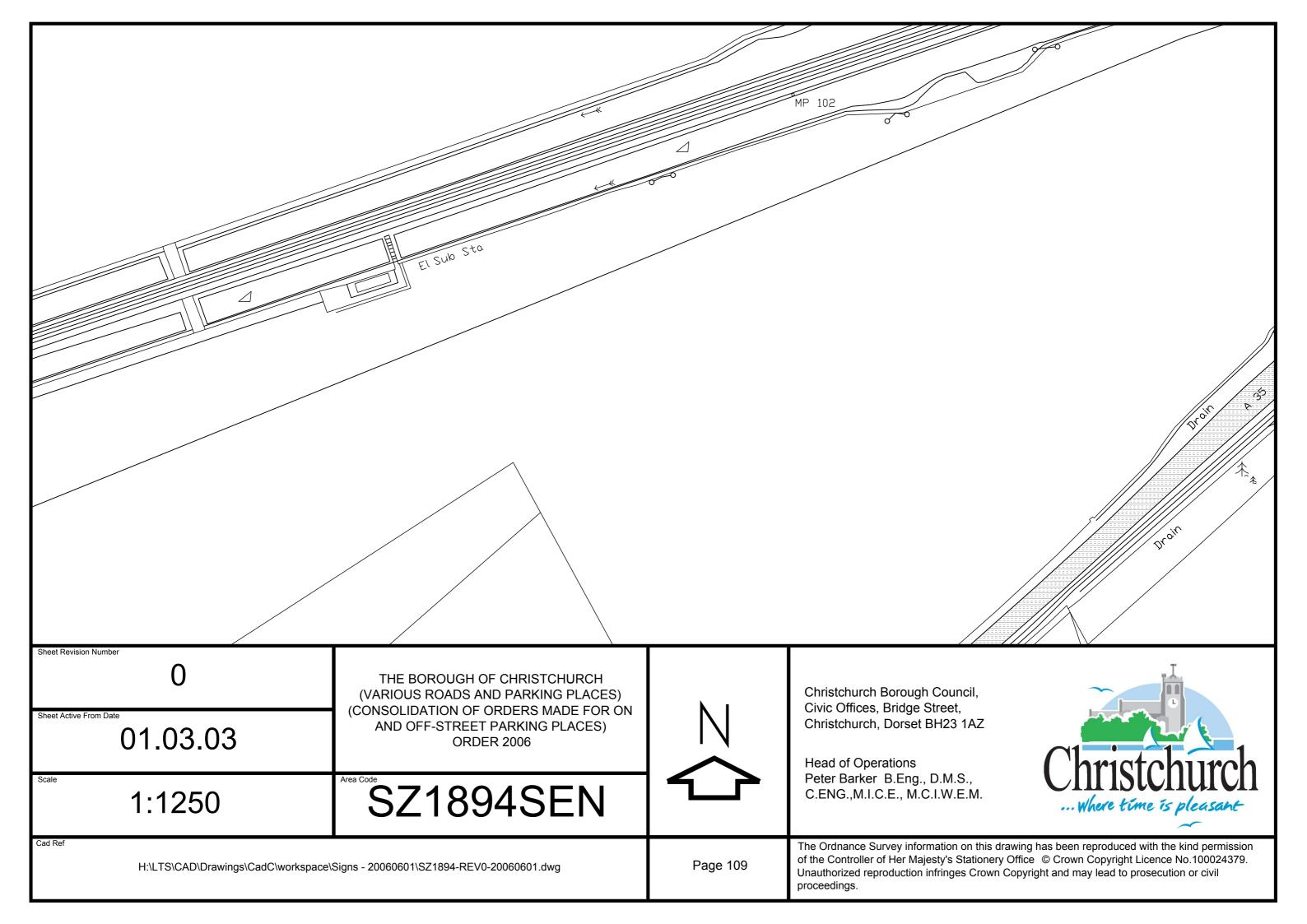


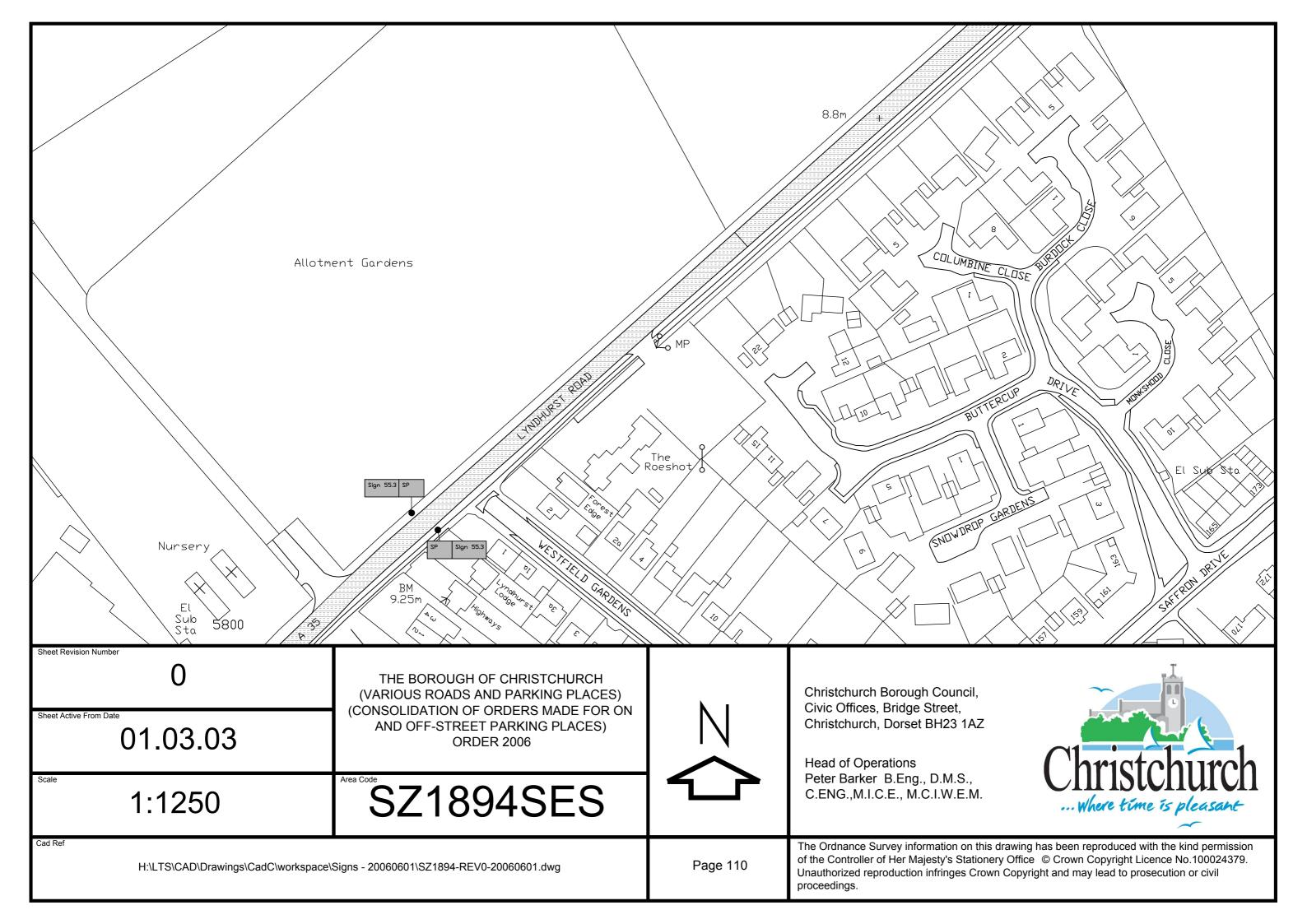


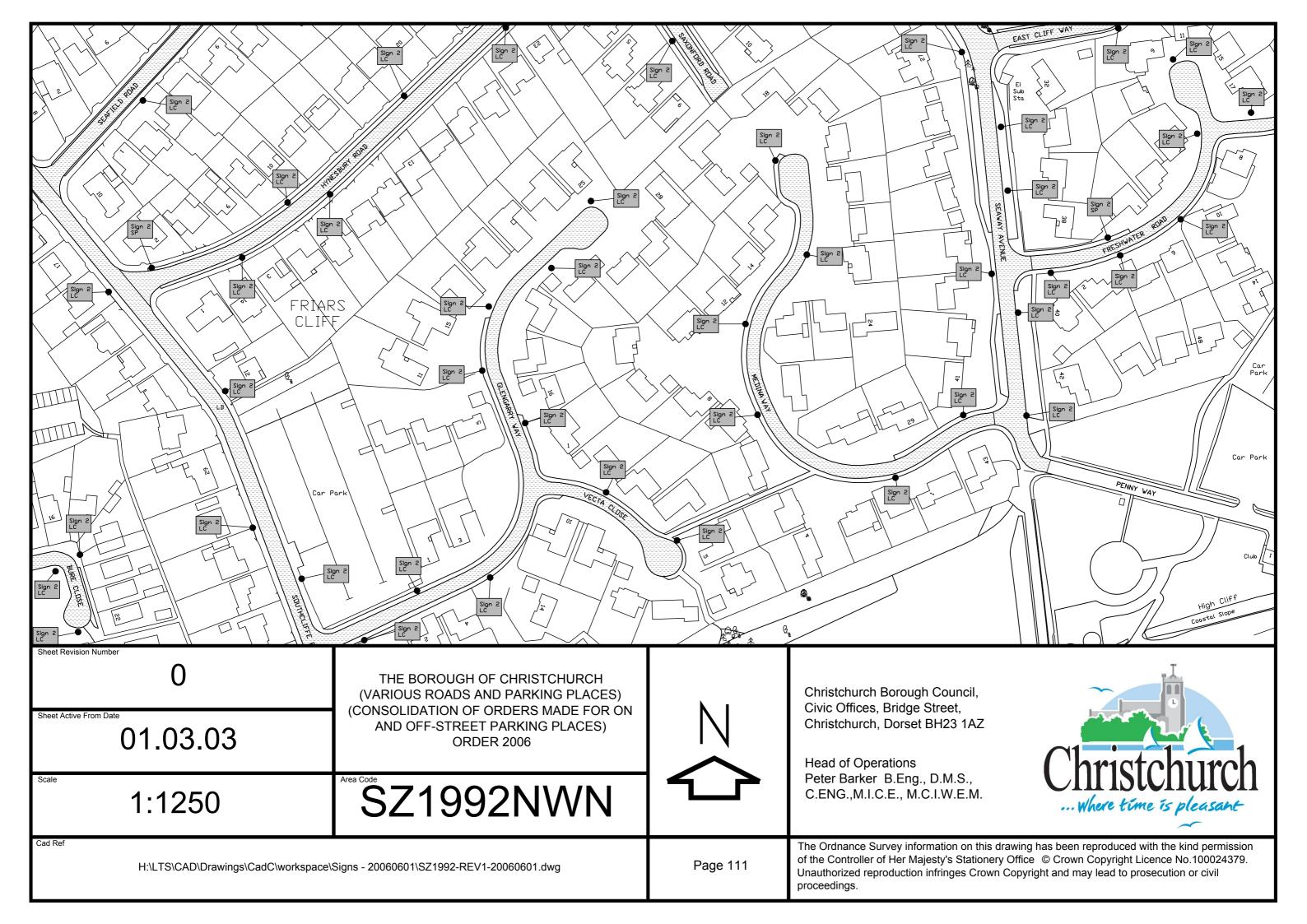


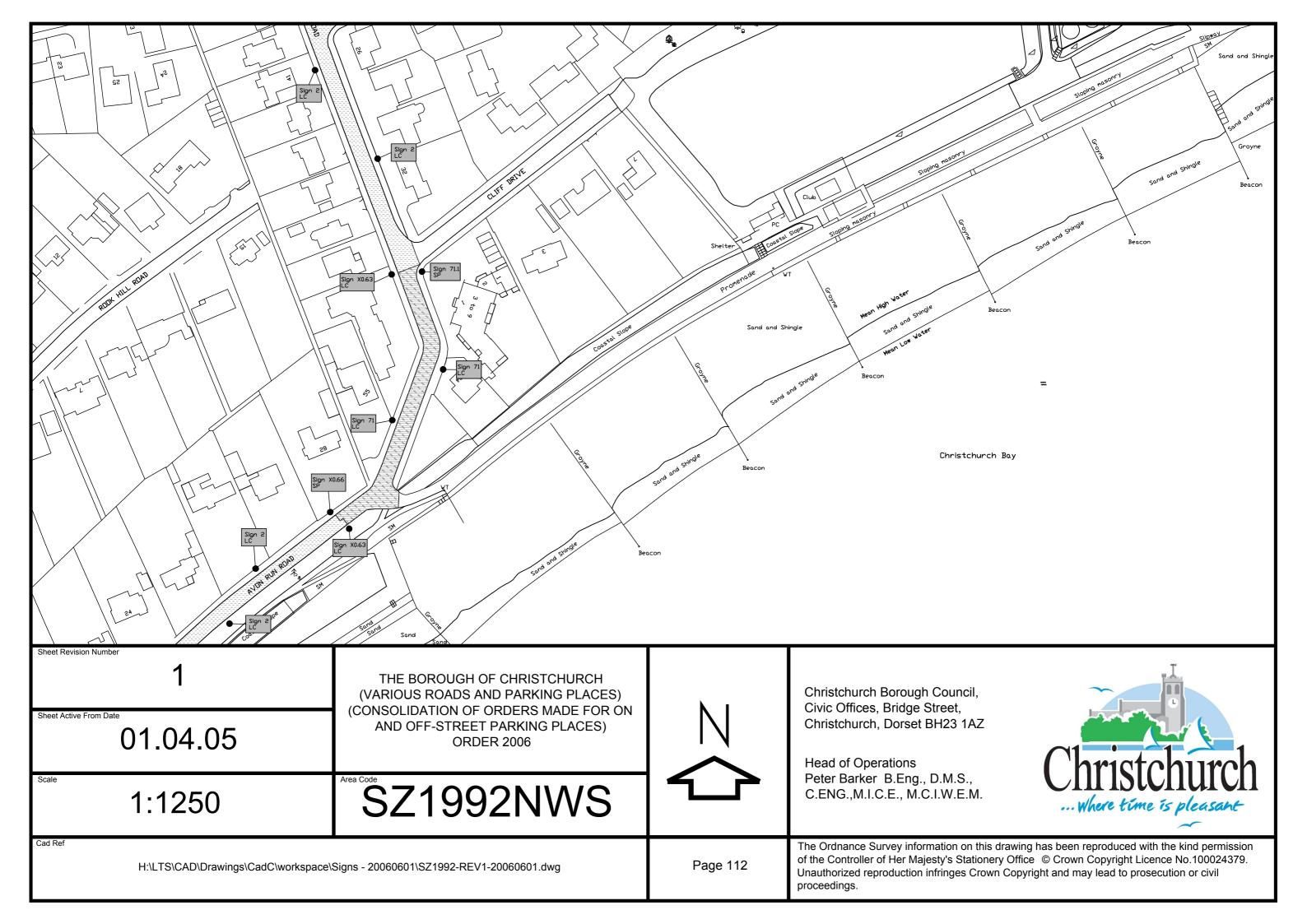


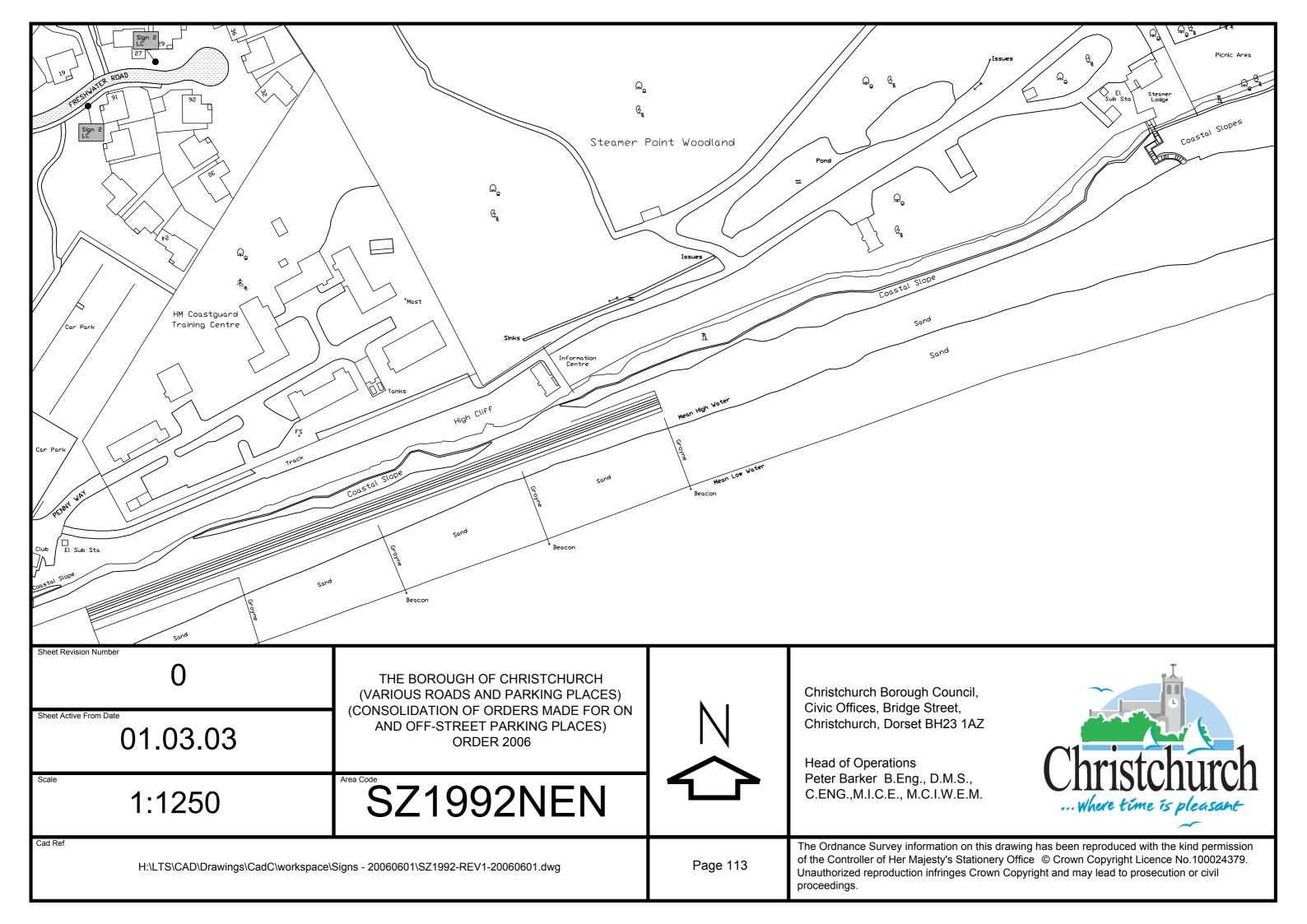


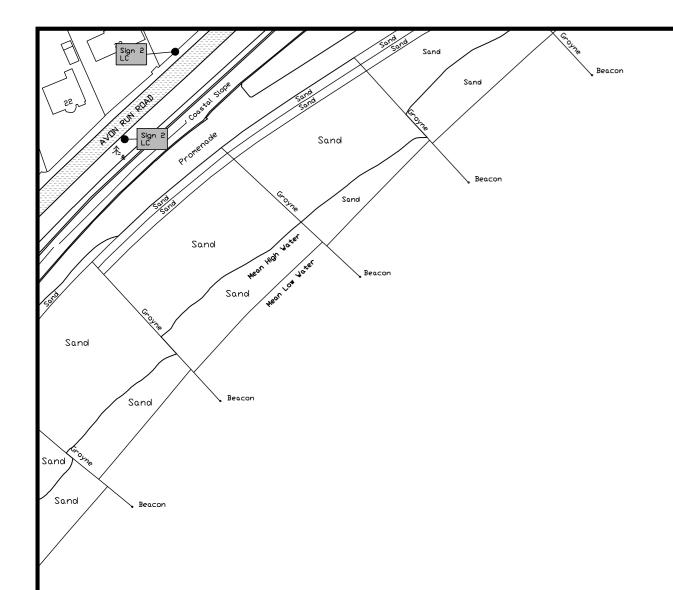












Christchurch Bay

Sheet Revision Number

Sheet Active From Date

01.03.03

1:1250

THE BOROUGH OF CHRISTCHURCH (VARIOUS ROADS AND PARKING PLACES) (CONSOLIDATION OF ORDERS MADE FOR ON AND OFF-STREET PARKING PLACES) ORDER 2006

Area Code

SZ1992SWN

 \nearrow

Christchurch Borough Council, Civic Offices, Bridge Street, Christchurch, Dorset BH23 1AZ

Head of Operations
Peter Barker B.Eng., D.M.S.,
C.ENG.,M.I.C.E., M.C.I.W.E.M.



Cad Ref

Scale

H:\LTS\CAD\Drawings\CadC\workspace\Signs - 20060601\SZ1992-REV1-20060601.dwg

Page 114

The Ordnance Survey information on this drawing has been reproduced with the kind permission of the Controller of Her Majesty's Stationery Office © Crown Copyright Licence No.100024379. Unauthorized reproduction infringes Crown Copyright and may lead to prosecution or civil proceedings.

